

As of December 31, 2014



PRINCE WILLIAM COUNTY PLANNING OFFICE

5 County Complex Court Prince William, Virginia 22192-9201 703-792-7615

www.pwcgov.org/planning

Christopher M. Price, AICP Director of Planning

November 19, 2015

Table of Contents

Title F	Page
Introduction	2
Component Areas	3
Executive Summary	
Component Analysis	
Build-Out Analysis	
Build-Out Area Analysis	
Residential Inventory Analysis	
Non-Residential Inventory Analysis	
Revitalization Areas Analysis	
Developed Area Analysis	
Rural Area Analysis	10
Build-Out Component Areas Map	
Residential Inventory	
Development Area Table	
Rural Area Table	
Residential Rezonings Approved by the BOCS	
Non-Residential Inventory.	
Development Area Table	
Non-Residential Rezonings Approved by the BOCS.	

Page

Non-Residential Floor Area Ratio Trends	
GIS Tables and Data	
Park Land Inventory	
Current Land Use Analysis	
Current Land Use Map	
List of Abbreviations	
Links and Additional Information	

Introduction

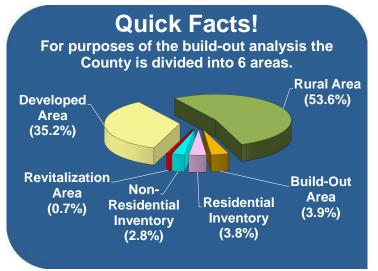
A build-out analysis shows the maximum allowable future development within a locality. Such an analysis does not show the ideal or preferred conditions but provides an assessment of the current zoning districts, long-range land use of undeveloped lots, and potential redevelopment areas. The resulting charts, numeric data, and graphics depict how Prince William County is changing.

The County's geographic information system (GIS) has been used to create layers and tables to monitor different types of development within the County at a parcel or project level. Using GIS, the Planning Office can track areas that are developed, developing, or undevelopable such as conserved or protected lands, publicly owned lands, parks, cultural resources, etc. These layers are compared to determine remaining and future growth capacity.

This build-out analysis is prepared annually by the Planning Office. Each update is based on occupancy permits, rezonings, special-use permits, and comprehensive

plan amendments that have been issued or approved during the year. The data provided in this report show the quantity of residential units built and an approximation of units yet to be built, commonly referred to as the "pipeline". Non-residential development is similarly analyzed based on building floor area. This report also includes estimates of residential and non-residential capacity in "revitalization areas". The existing density or intensity in these areas is less than currently allowed.

Supplemental sections provide information regarding parks and existing land use. Park land acreage generally increases each year as new land is acquired. Also included is a listing and map of current land uses in the County by category.



Introduction

Component Areas

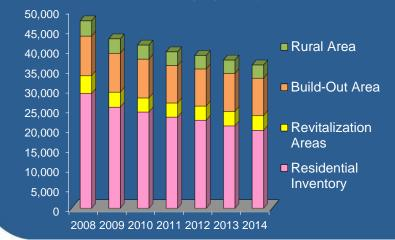
The six component areas of the Build-Out Analysis are the developed area, build-out area, residential inventory, non-residential inventory, revitalization areas, and the rural area. These areas do not include cities, towns, or large water bodies within the County. The Build-Out Component Areas Map (page 11) provides a graphic of these areas within the County. The geographic sizes and locations of these areas change as land development projects evolve. As land changes from being undeveloped to zoned and finally developed, it moves through these categories. Some older developed areas of the County are planned for redevelopment.

Developed Area

The developed area contains both residential and non-residential projects that have reached completion with no additional land area available for development. Public facilities, religious institutions, cemeteries, and other similar features that may or may not be fully developed are assumed to be built to their full potential in this area.

Quick Facts!

Residential build-out capacity by component since 2008.



Build-Out Area

The build-out area is undeveloped A-1 zoned land that is not in the rural area. Some larger tracts of undeveloped R-4 and B-1 zoned lands designated in 1958 when zoning was established in the County and currently planned for a different use were also added. This analysis assumes that these "stale" zoning cases will be rezoned to a higher intensity use in accordance with the *Comprehensive Plan*. For calculating potential development, the *Comprehensive Plan's* long-range land use designation was used. These designations offer a high and low range for residential development and a high and average range for non-residential development. An approximate mid-range was used for residential calculations and the average was used for non-residential calculations.

Residential and Non-Residential Inventories

These areas contain projects that have rezoning approval by the Board of County Supervisors. The projects can be in any phase of development. Some projects may be in the middle of the construction process, some may just contain a pad site that is undeveloped, while others may be a complete project that has no development started. Both the residential and non-residential inventory areas are divided into rural and non-rural to create four separate areas for tracking purposes. Tables 7, 8, 9, 10, and 11 give a breakdown by individual project of these areas.

Revitalization Areas

The revitalization areas are focused on three areas within the County identified for redevelopment. Woodbridge, Triangle, and Yorkshire are older commercial corridors that are not utilized to their full potential in their current zoning district or their long-range land use classification. For calculating potential development, the *Comprehensive Plan's* long-range land use classification was used. These classifications offer a high and low range for residential development and a high and average range for non-residential development. An approximate mid-range was used for residential calculations and an averaged FAR was used for non-residential calculations.

Rural Area

The rural area covers more than fifty percent of the County. This area contains large residential land tracts, parks, agricultural and forestal land, along with numerous small businesses. Manassas National Battlefield Park and Prince William Forest Park are in this area. These parks are included in the total acreage but not used for calculations as no development will occur in these areas. Marine Corps Base Quantico is also in the rural area and includes large-scale residential and non-residential uses but they are not included in the report as they are not subject to County zoning. The current long-range land use and A-1 zoning district of the rural area allows only potential residential calculations based on lot size. Non-residential uses are allowed within the rural area, but there is no process to determine future growth potential.

Executive Summary

The Build-Out Analysis shows that Prince William County has capacity for 36,273 additional residential dwelling units as shown in table 1 (page 6). Adding this to the 145,640 units that existed as of December 2014 brings the residential build-out to 181,913 units. There is also a potential for 84.3 million non-residential square feet of gross floor area to be built. Adding this to the 64.5 million square feet of gross floor area already built brings the total to 148.8 million non-residential square feet as shown in table 2 (page 6). The information generated for the Build-Out Analysis helps to provide the data and methodology used by staff to arrive at these conclusions.

Quick Facts! The Residential Build-Out Analysis shows a capacity of 181,931 units. **Existing Units** 145,640 (80%) **Build-Out** Rural Area Area **Build-Out** 9,327 (5%) Residential 3.338 Revitalization Inventory (2%) Areas 19,887 (11%) 3,721 (2%)

Introduction

Table 1 Residential Component Analysis					
Component	# of Housing Units	Comment			
Build-Out Area	9,327	Approximate mid-point from table 3 – page 7			
Development Area Residential Inventory	19,616	Table 7 – pages 12 – 18			
Rural Area Residential Inventory	271	Table 8 – pages 19 and 20			
Revitalization Areas	3,721	Approximate mid-point from table 5 – page 9			
Rural Area Build-Out	3,338	Rural Area Analysis page 10			
Subtotal Units to be Built	36,273				
Existing Units	145,640	Demographic Fact Sheet			
Total	181,913				

Table 2 Non-Residential Component Analysis					
Component Gross Floor Area (Sq Ft in millions)		Comment			
Build-Out Area	24.8	Potential from table 4 – page 7			
Non-Residential Inventory	57.3	Table 10 – pages 22 – 32			
Revitalization Areas	2.2	Potential from table 6 – page 9, minus existing			
Potential Gross Floor Area	84.3	Subtotal			
Existing Gross Floor Area in the Development Area	62.4	Real Estate Assessments GIS Data			
Existing Gross Floor Area in the Rural Area	2.1	Real Estate Assessments GIS Data			
Existing Gross Floor Area	64.5	Subtotal			
Total	148.8				

Build-Out Area Analysis

An analysis of the approximately 8,377 acres (table 14 – page 9) of undeveloped land within the development area shows that 9,327 additional residential units could be built if this land was zoned consistent with the *Comprehensive Plan*, using the mid-point density range (table 3). This area also holds the potential for 24.8 million square feet of non-residential gross floor area (table 4). In addition to potential growth, this area currently contains 423 existing residential units and 126,213 non-residential square feet of gross floor area.

Table Legend Notes:	CR EI FEC
	FEC
*CDD also includes 700 serves of ED that is in the	
*SRR also includes 798 acres of ER that is in the	GC
SRR parcels	NC
¹ See List of Abbreviations (page 41) and the	0
Comprehensive Plan's Long-Range Land Use	RCC
chapter for explanation of land uses.	REC
² See table 12 – page 34	

Table 3 Residential Development Area Undeveloped A-1 Zoned Acreage Analysis								
Resident	Residential Housing Units available for each Land Use Classification as of 12/31/2014							
Land Use ClassificationUndeveloped A-1 AcreageDensityPotential Total Units 								
CEC	394	6 - 12 DU/acre	443	886	664			
RCC	21	16 - 30 DU/acre	63	118	91			
REC	896	16 - 30 DU/acre	2,688	5,040	3,864			
SRH	118	10 -16 DU/acre	885	1,416	1,150			
SRL	845	1 - 4 DU/acre	633	2,535	1,584			
SRM	92	4 - 6 DU/acre	276	414	345			
SRR*	3,947	2.5 DU/acre	1,341	1,341	1,341			
URH	12	20 - 30 DU/acre	180	270	225			
URM	6	8 - 20 DU/acre	36	90	63			
	6,331		6,545	12,110	9,327			

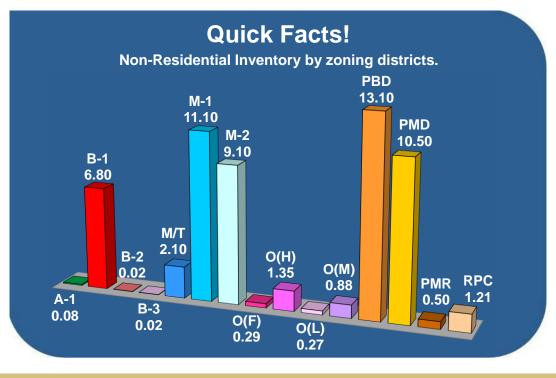
Table 4Non-Residential Development Area Undeveloped A-1 Zoned
Acreage Analysis

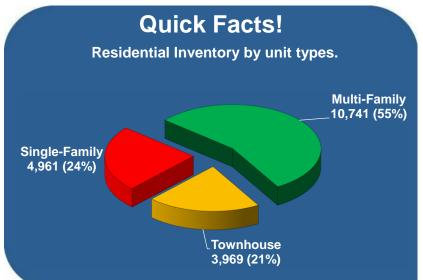
evential la ferra estal la subble observitions de la facilitad de la destruction de la facilitad de la destruction de la

Non-Residential Gross Floor Area available for each Land Use Classification as of 12/31/2014						
Land Use Classification ¹	Undeveloped A-1 Acreage	Estimated Floor Area Ratio ² Average - Maximum	Area Ratio ² Gross Floor Area			
CEC	394	0.2 – 0.5	1,930,797	4,826,993		
CR	1	0.1	3,267	3,267		
El	55	0.25 – 0.5	452,643	905,285		
FEC	987	0.25 – 0.5	8,061,323	16,122,645		
GC	71	0.2 - 0.4	463,914	927,828		
NC	24	0.15 – 0.3	117,612	235,224		
0	274	0.3 – 0.7	2,685,474	6,266,106		
RCC	21	0.2 – 0.4	102,911	205,821		
REC	896	0.5 – 1.3	10,977,120	28,540,512		
	2,723		24,795,061	58,033,681		

Residential Inventory Analysis

An analysis of the approximately 8,252 remaining acres of land already zoned for residential or mixed-use development, but partially developed or undeveloped within the development and rural areas, shows that there are approximately 19,759 residential units yet to be built (tables 7 and 8 – pages 12 through 20). While residential inventory land is removed when projects are completed, rezonings and proffer amendments added 115 additional acres and 758 new residential units to the total in 2014 (table 9 – page 21).





Non-Residential Inventory Analysis

An analysis of the approximately 6,020 acres of land in the development and rural areas already zoned for nonresidential or mixed-use development, but undeveloped or partially developed, shows that there is at least 57.3 million square feet of gross floor area of non-residential development zoned and unbuilt (table 10 – page 22 through 32). Rezonings and special use permits added 1,005,378 square feet gross floor area to the total in 2014 (table 11 – page 33).

Revitalization Areas Analysis

This is an analysis of 1,560 acres (table 15 page 35) of land in the development area that is zoned non-agricultural, but has redevelopment potential for residential, nonresidential, and public uses. This area also contains 159 acres designated ER¹. The three revitalization areas currently contain 1,749 existing housing units. Using the current long-range land use classification of each area, taking into account the existing 1,749 housing units, these areas could yield an additional 3,721 housing units (table 5). This area also has the potential for an additional 2,227,715 square feet of nonresidential development (table 6). Currently this area contains 2,116,501 square feet of area of non-residential aross floor development.

Table 5

Table Legend Notes:

¹ See List of Abbreviations (page 41) and the *Comprehensive Plan's* Long-Range Land Use chapter for explanation of land uses.

² See table 12 – page 34

Residential Housing Units available for each Land Use Classification as of 12/31/2014					
Land Use Classification ¹	Revitalization Acreage	Density	Potential Total Units (Minimum)	Potential Total Units (Maximum)	Potential Total Units (Midpoint)
CEC	57	6 - 12 DU/acre	64	128	96
REC	32	16 - 30 DU/acre	96	180	138
SRH	96	10 - 15 DU/acre	720	1,152	936
SRL	598	1 - 4 DU/acre	448	1,794	1,121
SRM	25	4 - 6 DU/acre	75	112	94
UMU	190	30 - 60 DU/acre	1,410	2,821	2,115
URH	5	20 - 30 DU/acre	81	122	102
URL	1	4 - 8 DU/acre	3	6	4
URM	44	8 - 20 DU/acre	264	660	462
VMU	58	7 - 30 DU/acre	152	652	402
		Existing units	-1,749	-1,749	-1,749
	1,106		1,564	5,878	3,721

Table 6 Non-residential Revitalization Areas Acreage Analysis							
Non-Residential Gross Floor Area available for each Land Use Classification as of 12/31/2014							
Land Use Classification ¹	Revitalization Acreage	Acreage Area Ratio Gross Floor Area Gross Average - Maximum (Sq Ft) Gross Floor Area Gross					
CEC	57	0.2 – 0.5	279,329	698,321			
GC	234	0.2 - 0.4	1,528,956	3,057,912			
NC	30	0.15 – 0.3	147,015	294,030			
0	31	0.3 - 0.7	303,831	708,939			
REC	32	0.5 – 1.3	392,040	1,019,304			
UMU	190	0.3 – 0.6	1,229,045	2,458,091			
VMU	58	8,000 sq ft per acre (.18)	464,000	464,000			
		Existing gross floor area	-2,116,501	-2,116,501			
	632		2,227,715	6,584,096			

Residential Revitalization Areas Acreage Analysis

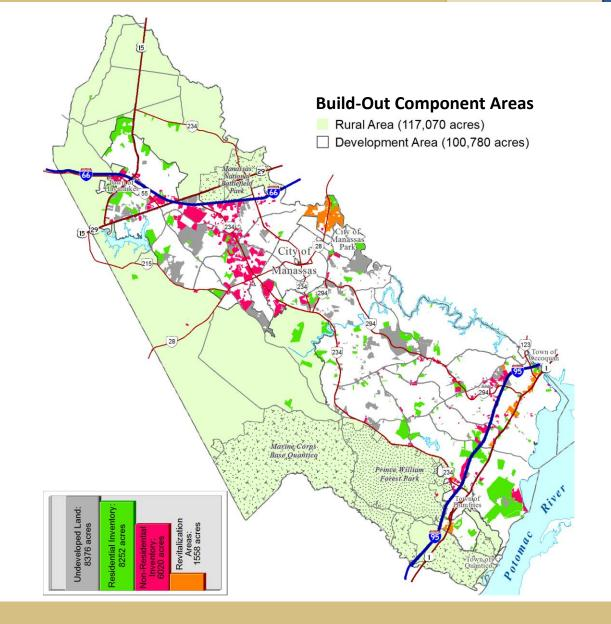
Developed Area Analysis

This is an analysis consisting of approximately 76,574 acres of land in the development area that is developed with residential and nonresidential uses referred to as the developed area. The entire development area contains 100,780 acres which is 46 percent of the land area in Prince William County, not including any other jurisdictions. Each year the calculated size of the developed area increases as land develops. Public facilities, religious institutions, public and private permanent open space areas, protected HOA lands, and large established businesses were considered as developed land when reviewing this area and included in the totals. As of December 2014, 62.4 million non-residential square feet of gross floor area have been built in this area along with 129,923 residential units. The developed area does not include the build-out, revitalization, residential inventory, non-residential inventory, or rural areas.

Rural Area Analysis

This is an analysis consisting of approximately 24,819 acres that are undeveloped or underdeveloped in the rural area which shows that approximately 3,338 more residential units could be built in the rural area through subdivision or development of vacant lots. The rural area contains 117,070 acres which is 54 percent of the land area in Prince William County. This does not include any residential units that might be built on Marine Corps Base Quantico. Public facilities, religious institutions, public and private permanent open space, and large established businesses were considered as developed land when calculating residential units. Real Estate Assessment records indicate that, within the rural area, 34 residential units were built in 2014.

Privately owned parcels of at least 20 acres were found to have the potential for 2,039 more housing units. There are also 1,299 undeveloped lots available that are less than 20 acres. The rural area currently contains 7,613 existing residential units. The rural area also contains 2.1 million non-residential square feet of gross floor area. This does not include any facilities or residential units on Marine Corps Base Quantico whose 25,351 acres were included in the total land area. The Manassas National Battlefield Park and Prince William Forest Park are among some of the other large features in this area.





Inventory of Units in Residential Rezonings Remaining to be Built as of December 31, 2014

Column descriptions:

Case Name - This column indicates the current name attached to the zoning case. A marketing name was shown on some cases in parentheses.

Case Number - This column indicates the case number attached to the zoning case.

Zone - This column indicates the zoning district of the zoned land.

Type - This column indicates the unit type counted in the inventory, either single-family detached (SF), single-family attached (i.e., townhouse) (TH), or multi-family (MF). An "M" indicates that the mix of units has been estimated because the proffers allow the developer flexibility of unit type.

Approved - This column indicates the maximum number of units permitted by proffers where applicable. In cases without proffers or where the proffers did not specify the maximum, a maximum theoretical yield was calculated based on the zoning district and acreage. An "@" indicates a calculated unit total. An "!" indicates the actual number of approved units has been reduced to match the subdivision plat or remaining area and no longer gives the entire rezoning quantity.

Built - This column reflects the number of units based on assigned premise addresses that have been issued a certificate of occupancy.

Remaining - This column calculates the Approved units minus the Built units and represents the number of units yet to be built for that rezoning case or portion of. **District** - This column indicates the Magisterial District containing the Zoning Case. An "*" indicates the zoning case is in more than one district.

For additional symbol explanation, refer to the notes at the end of the table.

Т	a	b	le	7

Case Name ⁷	Case Number	Zone	Type ³	Approved ¹	Built ²	Remaining	District ⁶
AVENDALE	PLN2006-00781	PMR	SF	295	48	247	BRENTSVILLE
BREDA & MCDERMOTT PROPERTIES	PLN2006-00683	PMR	SF	38	2	36	BRENTSVILLE
CAMP GLENKIRK	PLN2008-00480	PMR	SF	157 !	148	9	BRENTSVILLE
GLENKIRK ESTATES	PLN2000-00031	PMR	SF	151	122	29	BRENTSVILLE
HAYMARKET LANDING	PLN2006-00517	R-4	SF	60	0	60	BRENTSVILLE
HOPEWELLS LANDING I	PLN2003-00082	R-4C	SF	233	227	6	BRENTSVILLE
HUNTER AT HAYMARKET	PLN2010-00182	R-4	SF	25	0	25	BRENTSVILLE
JENNELL ESTATES	PLN2006-00893	PMR	SF	65	0	65	BRENTSVILLE
LAYCOCK PROPERTY	PLN2006-00004	R-4	SF	2	0	2	BRENTSVILLE

Case Name ⁷	Case Number	Zone	Type ³	Approved ¹	Built ²	Remaining	District ⁶
MADISON CRESCENT PROFFER AMENDMENT	PLN2013-00174	PMD	тн	71	0	71	BRENTSVILLE
MADISON CRESCENT PROFFER AMENDMENT	PLN2013-00175	PMD	MF	9	0	9	BRENTSVILLE
MADISON SQUARE	PLN2008-00325	PMD	SF	25	0	25	BRENTSVILLE
PEMBROOKE	PLN2012-00339	PMR	тн	55	0	55	BRENTSVILLE
ROCK HILL ESTATES	REZ1988-0093	R-4	SF	42 !	41	1	BRENTSVILLE
RUDDLE	PLN2003-00361	SR-1	SF	9	5	4	BRENTSVILLE
SMITH'S POND	PLN2006-00168	R-4	SF	20	5	15	BRENTSVILLE
SOMERSET	REZ1998-0002	R-16	MF	165 [@]	113	52	BRENTSVILLE
TURNING LEAF ESTATES	PLN2004-00389	R-4	SF	20	18	2	BRENTSVILLE
TURTLE POINT AT LAKE MANASSAS	PLN2014-00362	RPC	тн	70	1	69	BRENTSVILLE
UNIVERSITY OF VIRGINIA PROPERTY	PLN2003-00373	SR-1	SF	150	0	150	BRENTSVILLE
UNIVERSITY VILLAGE	PLN2003-00250	PMD	MF	336	0	336	BRENTSVILLE
UNIVERSITY VILLAGE	PLN2003-00250	R-6	SF	45	37	8	BRENTSVILLE
VILLAGES OF PIEDMONT II	PLN2011-00359	R-4	SF	132	2	130	BRENTSVILLE
VILLAGES OF PIEDMONT II	PLN2011-00359	R-6	тн	261	0	261	BRENTSVILLE
WELLINGTON GLEN	PLN2012-00105	PMD	MF	624	208	416	BRENTSVILLE
WENTWORTH GREEN AT VA GATEWAY PROMENADE	PLN2012-00169	PMR	тн	125	36	89	BRENTSVILLE
WENTWORTH GREEN AT VA GATEWAY PROMENADE	PLN2012-00169	PMR	MF	125	0	125	BRENTSVILLE
WENTWORTH GREEN AT VA GATEWAY PROMENADE	PLN2012-00169	PMR	SF	71	2	69	BRENTSVILLE
YOUTH FOR TOMORROW	REZ1996-0035	R-4	SF	120	0	120	BRENTSVILLE
ABC 123 ACADEMY	PLN2006-00483	SR-1	SF	2	0	2	COLES
BARRETT (Sunnybrook)	REZ1983-0037	R-16	MF	304	67	237	COLES *
BRADLEY SQUARE	PLN2013-00040	R-6	TH	124	0	124	COLES
BREN MILL	REZ1987-0047	SR-1	SF	65	50	15	COLES
BYRNE & DE GASTYNE PROPERTIES	PLN2006-00160	R-4	SF	12	0	12	COLES
CHARLES A. YOUNG	PLN2005-00223	SR-1	SF	3	1	2	COLES
CLASSIC HOLLOW	PLN2003-00433	SR-1	SF	24	11	13	COLES
CLASSIC RIDGE	PLN2003-00424	SR-1	SF	20	2	18	COLES
CLASSIC SPRINGS	PLN2003-00268	SR-1	SF	33	28	5	COLES
CLASSIC WOODS	PLN2001-00172	SR-5	SF	6	4	2	COLES
CORNWELL	REZ1988-0029	SR-1	SF	6	0	6	COLES

Case Name ⁷	Case Number	Zone	Type ³	Approved ¹	Built ²	Remaining	District ⁶
CRISP	REZ1998-0003	SR-1	SF	5	0	5	COLES
FERLAZZO PROPERTY	PLN2009-00414	PMR	SF	59	28	31	COLES
GRANT AVENUE ASSEMBLAGE	PLN2014-00187	PMR	SF	56	0	56	COLES
HAILEE'S GROVE	PLN2004-00179	R-4	SF	21	18	3	COLES
HAWKINS ESTATES	PLN2005-00256	PMR	SF	311	235	76	COLES
HERITAGE CROSSING	PLN2014-00020	PMR	TH	102	0	102	COLES *
HOPE HILL CROSSING	PLN2007-00515	R-4	SF	169	146	23	COLES
JPI-YORKSHIRE	PLN2006-00072	PMR	SF	4	0	4	COLES
JPI-YORKSHIRE	PLN2006-00072	PMR	MF	110	16	94	COLES
LIGHTHORSE LEE FARM	REZ1988-0079	SR-1	SF	2	1	1	COLES
MILFORD CROSSING	REZ1990-0047	R-6	тн	62	0	62	COLES
MITSOPOULOS	PLN2003-00044	SR-1	SF	9	8	1	COLES
NEW DOMINION SQUARE AMENDMENT	PLN2015-00057	PMR	тн	336	0	336	COLES
OLD DOMINION HUNT (Penny Packer Square)	REZ1987-0042	R-4	SF	87	0	87	COLES
OLD DOMINION HUNT (Penny Packer Square)	REZ1987-0042	R-6	тн	63	0	63	COLES
ORCHARD BRIDGE	REZ1985-0003	R-16	MF	1,260	269	991	COLES
ORCHARD BRIDGE ADDITION	PLN2001-00170	R-16	MF	20	18	2	COLES
PARKWAY WEST II	PLN2006-00679	R-4C	SF	22	19	3	COLES
PINEVIEW HILLS	REZ1991-0034	SR-1	SF	9	0	9	COLES
POSEY CANOVA	PLN2004-00350	SR-1	SF	7	4	3	COLES
PRICE EAGLE	REZ1986-0018	R-16	MF	20	0	20	COLES
SARATOGA HUNT	PLN2000-00115	R-4	SF	155 !	152	3	COLES *
SPRIGGS WOOD	PLN2004-00238	R-4	SF	11	1	10	COLES
SPRING HILL FARMS	PLN2003-00045	R-4	SF	6	0	6	COLES
TAYLOE CROTEAU	PLN2006-00419	SR-1	SF	2	1	1	COLES
THE RESERVE AT CANNON BRANCH	PLN2013-00372	R-4	SF	26	0	26	COLES
TOKEN VALLEY (Sorensen)	PLN2005-00301	SR-1	SF	12	1	11	COLES
TOKEN VALLEY PROPERTY	PLN2003-00109	SR-1	SF	4	0	4	COLES
VANDELINDE PROPERTY	PLN2006-00269	SR-1	SF	5	1	4	COLES
WALKER'S STATION	PLN2012-00331	PMR	MF	296	0	296	COLES
WALKER'S STATION	PLN2012-00331	PMR	TH	103	0	103	COLES

Case Name ⁷	Case Number	Zone	Type ³	Approved ¹	Built ²	Remaining	District ⁶
WEBSTERS LANDING	PLN2008-00633	R-4	SF	5	0	5	COLES
WELDEN	PLN2008-00064	SR-1	SF	62	1	61	COLES
WILSON PROPERTY	PLN2006-00752	SR-1	SF	6	0	6	COLES
WOLF RUN RESIDENTIAL	PLN2012-00021	R-4	SF	11	0	11	COLES
WOODLAND FARMS	PLN2013-00101	SR-1C	SF	30	1	29	COLES
DOMINION VALLEY	PLN2005-00197	RPC	SF M	2,369	1,970	399	GAINESVILLE
DOMINION VALLEY	PLN2005-00197	RPC	MF M	223	72	151	GAINESVILLE
DOMINION VALLEY	PLN2005-00197	RPC	тн м	678	603	75	GAINESVILLE
HELLER PROPERTY	PLN2002-00173	RPC	SF	175	165	10	GAINESVILLE
HERITAGE HUNT - SIMS PROPERTY LANDBAY 3/4	PLN2013-00259	PMD	тн	217 !	192	25	GAINESVILLE
MARKET CENTER	PLN2006-00234	PMD	тн	58	47	11	GAINESVILLE
REGENCY AT CATHARPIN CREEK	PLN2013-00080	PMR	SF	208	0	208	GAINESVILLE
SIMS PROPERTY	PLN2002-00125	PMD	MF	60 !	30	30	GAINESVILLE
STOKES COMMONS	PLN2006-00765	R-16	ТН	18	0	18	GAINESVILLE
THE HAVEN AT HAYMARKET CROSSING	PLN2013-00291	R-16	MF	316	0	316	GAINESVILLE
VILLAGE PLACE	PLN2002-00139	PMD	MF M	167	0	167	GAINESVILLE
AURORA	PLN2004-00332	R-4	SF	4	0	4	NEABSCO
DALE CITY 4	REZ1990-0006	RPC	ТН	3,695	3,146	549	NEABSCO *
DALE CITY 4	REZ1990-0006	RPC	MF	969	402	567	NEABSCO *
DALE CITY 4	REZ1990-0006	RPC	SF	11,226	11,205	21	NEABSCO *
DANE RIDGE	PLN2004-00072	R-16	MF	126	56	70	NEABSCO
HABITAT FOR HUMANITY AT WEBSTERS WAY	PLN2008-00195	R-4	SF	7	0	7	NEABSCO
HOADLY MANOR ESTATES	PLN2012-00306	R-4	SF	39	0	39	NEABSCO
HYLTON ENTERPRISES	REZ1988-0026	R-4	SF	82	19	63	NEABSCO
LAROCHE/GERMAN PROPERTIES	PLN2011-00059	R-4	SF	17	0	17	NEABSCO
NEABSCO COMMON PROFFER AMENDMENT	PLN2009-00554	O(H)	MF	360	0	360	NEABSCO
PHELPS	REZ1983-0029	R-2	SF	163	0	163	NEABSCO *
WHISPERING DOVE ESTATES	PLN2004-00064	R-4	SF	7 !	0	7	NEABSCO
CHRIST CHAPEL	REZ1991-0014	R-30	MF	90 @	0	90	OCCOQUAN
CLARKE PROPERTY	PLN2006-00534	PMR	SF	21	0	21	OCCOQUAN
GARCIA	PLN2001-00147	SR-1	SF	30	23	7	OCCOQUAN

Case Name ⁷	Case Number	Zone	Type ³	Approved ¹	Built ²	Remaining	District ⁶
GLASS PROPERTY REZONING	PLN2013-00011	R-4	SF	20	0	20	OCCOQUAN
HOADLY FALLS	PLN2005-00207	SR-1	SF	16	0	16	OCCOQUAN
HORNBAKER - BOCS	REZ1995-0043	R-4	SF	19 !	15	4	OCCOQUAN
LONGPOINTE	PLN2014-00097	PMD	MF	216	0	216	OCCOQUAN
MALVERN CHASE	PLN2002-00170	SR-1	SF	32	29	3	OCCOQUAN
MAY'S QUARTER AT REID'S PROSPECT	PLN2006-00898	PMR	SF	257	5	252	OCCOQUAN
MOORE PROPERTY	PLN2003-00431	SR-1	SF	18	0	18	OCCOQUAN
OCCOQUAN OVERLOOK (GARCIA PROPERTY)	PLN2007-00817	SR-5	SF	2	0	2	OCCOQUAN
REIDS PROSPECT	PLN2000-00041	PMD	тн	12	0	12	OCCOQUAN
RUNNING CREEK	PLN2001-00164	SR-1	SF	26	14	12	OCCOQUAN
TACKETT'S VILLAGE	PLN2004-00375	PMR	MF	72	36	36	OCCOQUAN
THE OAKS III	PLN2010-00457	SR-1	SF	1	0	1	OCCOQUAN
VANTAGE POINTE	PLN2011-00161	PMR	тн	57	51	6	OCCOQUAN
ANN WALL - BOCS	REZ1958-0000	R-4	SF	8 !	6	2	POTOMAC
BARNES GOODMAN PROPERTY	PLN2013-00256	R-4	SF	13	1	12	POTOMAC
BERRY BUHL BERRY VENTURES - BOCS	REZ1958-0000	R-4	SF	15 [@]	0	15	POTOMAC
BLITZ TIPP (Port O Dumfries)	REZ1958-0118	R-16	MF	60 [@]	0	60	POTOMAC
BRADY'S VILLAGE	PLN2012-00023	V	MF	12	0	12	POTOMAC
BRIARWOOD OVERLOOK	PLN2011-00440	R-16	MF	73	0	73	POTOMAC
CARBOROUGH HEIGHTS - BOCS	REZ1958-0000	R-4	SF	38 !	25	13	POTOMAC
EAGLES POINTE - BOCS	REZ1958-0000	R-4	SF	223 !	125	98	POTOMAC
EAGLES POINTE - BOCS	REZ1958-0000	R-4C	SF	194 !	191	3	POTOMAC
EBY	REZ1966-0009	R-16	MF	25	0	25	POTOMAC
EWELL'S MILL ESTATES	PLN2005-00119	PMR	SF	100	92	8	POTOMAC
FISHER PROPERTY	PLN2005-00469	R-4	SF	9	4	5	POTOMAC
FOUR SEASONS AT HISTORIC VIRGINIA	PLN2005-00166	PMR	тн	400	0	400	POTOMAC
FOUR SEASONS AT HISTORIC VIRGINIA	PLN2005-00166	PMR	MF	300	0	300	POTOMAC
GRAHAM PARK - BOCS	REZ1958-0000	R-4	SF	115 !	105	10	POTOMAC
HAWKINS	REZ1958-0073	R-4	SF	30	21	9	POTOMAC
HYLTON	REZ1971-0034	R-4	SF	6 @	0	6	POTOMAC
J F FLICK - BOCS	REZ1958-0000	R-4	SF	30 !	24	6	POTOMAC

Case Name ⁷	Case Number	Zone	Type ³	Approved ¹	Built ²	Remaining	District ⁶
JOSE L. PENA PROPERTY	PLN2007-00678	R-4	SF	2	1	1	POTOMAC
MARTIN LONAS (Potomac Highlands)	REZ1967-0032	R-16	ТН М	250	110	140	POTOMAC
METTS ADDITION - BOCS	REZ1958-0000	R-4	SF	7 !	4	3	POTOMAC
MUTUAL INVESTMENT (Briarwood II)	REZ1967-0041	R-16	MF	70 [@]	0	70	POTOMAC
POTOMAC SHORES	PLN2012-00420	PMD, PMR	MF M	1,329	0	1,329	POTOMAC *
POTOMAC SHORES	PLN2012-00420	PMD, PMR	SF M	1,329	92	1,237	POTOMAC *
POTOMAC SHORES	PLN2012-00420	PMD, PMR	ТН М	1,329	0	1,329	POTOMAC *
POWELLS CREEK OVERLOOK	REZ1990-0041	R-4	SF	51	14	37	POTOMAC
REPUBLIC (Eagles Point)	PLN2001-00175	PMR	SF	141 !	87	54	POTOMAC
REPUBLIC (Eagles Point)	PLN2001-00175	R-4	SF	293 !	26	267	POTOMAC
STONEWALL MANOR - BOCS	REZ1998-0034	R-4	SF	111 !	104	7	POTOMAC
THE HAVEN AT FORTUNA VILLAGE	PLN2011-00373	R-16	MF	244	148	96	POTOMAC
YARBROUGH	PLN2004-00218	R-4	SF	9	4	5	POTOMAC
BELMONT CENTER	REZ1999-0022	PMD	MF	742	0	742	WOODBRIDGE
CAFRITZ (Newport, Port Potomac)	REZ1958-0040	R-4C	SF	249	236	13	WOODBRIDGE
COMPTON (Orchard Landing)	REZ1969-0009	R-16	MF	442 [@] !	72	370	WOODBRIDGE
DAWSON PROPERTY	PLN2004-00390	R-6	SF	11	0	11	WOODBRIDGE
FEATHERSTONE SQUARE	PLN2013-00046	PMR	MF	114	0	114	WOODBRIDGE
FEATHERSTONE SQUARE	PLN2013-00046	PMR	TH	30	0	30	WOODBRIDGE
KENSINGTON PLACE	PLN2012-00256	R-30	MF	188 !	0	188	WOODBRIDGE
KNIGHTSBRIDGE	PLN2014-00099	R-16	MF	30	0	30	WOODBRIDGE
OPITZ CROSSING	PLN2004-00247	PMR	MF	130	70	60	WOODBRIDGE
PAHLAVINA PROPERTY - BOCS	REZ1958-0000	R-4	SF	2 !	1	1	WOODBRIDGE
POTOMAC HEIGHTS	PLN2004-00189	PMR	MF	288	19	269	WOODBRIDGE
POTOMAC TOWN CENTER	PLN2011-00179	PMD	MF	500	312	188	WOODBRIDGE
POTOMAC VIEW 2 - BOCS	REZ1958-0000	R-4	SF	4 !	0	4	WOODBRIDGE
POWELLS LANDING	REZ1988-0023	R-6	TH	84 !	45	39	WOODBRIDGE
RIPPON CENTER	PLN2009-00022	PMR	MF	550	0	550	WOODBRIDGE
RIPPON LANDING (Freestone Point North)	REZ1986-0026	RPC	MF	516	0	516	WOODBRIDGE
RIPPON LANDING (Freestone Point West)	REZ1986-0026	RPC	MF	110	0	110	WOODBRIDGE
RIVERGATE PROFFER AMENDMENT	PLN2013-00009	PMR	MF	720	0	720	WOODBRIDGE

Case Name ⁷	Case Number	Zone	Type ³	Approved ¹	Built ²	Remaining	District ⁶
SAINT MARGARET'S CHURCH	PLN2006-00439	PMR	MF	148	0	148	WOODBRIDGE
TYRELL	REZ1970-0032	R-4	SF	10	0	10	WOODBRIDGE
VENTURA	PLN2003-00412	R-4	SF	2	0	2	WOODBRIDGE
WOODBRIDGE CLAY AND BELL	REZ1958-0100	R-16	MF	558 @	152	406	WOODBRIDGE
					to	tal ⁵ 19.616	

Notes:

- 1. Unless otherwise noted, approved units are based on recorded proffers. Cases marked with an @ are not proffered and the approved number of units is a theoretical yield considering allowed lot size and buildable area. Approved units marked with an exclamation point (!) indicates the actual number of approved units has been reduced to match the subdivision plat or remaining area and no longer gives the entire rezoning quantity.
- 2. Built units are based on 12/31/2014 GIS Premise Address database.
- 3. Unit types marked with an "*M*" indicate that the mix of units has been estimated because the proffers allow the developer flexibility of unit type.
- 4. Dale City remaining units are based on Hylton Enterprises' "Land Pipeline Report".
- 5. This total does not include any A-1 zoned residential subdivisions.
- 6. Cases marked with an asterisk (*) overlap into an adjoining District. The District name indicated contained more of the project area in these instances.
- 7. Case Names ending in "- BOCS" are from the original 1958 BOCS rezonings or later BOCS initiated and approved rezonings. In these instances, the subdivision or owner name is the Case Name.



Inventory of Units in Rural Area Residential Rezonings Remaining to be Built as of December 31, 2014

Column descriptions:

Case Name - This column indicates the current name attached to the zoning case. A marketing name was shown on some cases in parentheses.

Case Number - This column indicates the case number attached to the zoning case.

Zone - This column indicates the zoning district of the zoned land.

Type - This column indicates the unit type counted in the inventory, either single-family detached (SF), single-family attached (i.e., townhouse) (TH), or multi-family (MF). **Approved** - This column indicates the maximum number of units permitted by proffers where applicable. In cases without proffers or where the proffers did not specify the maximum, a maximum theoretical yield was calculated based on the zoning district and acreage. An "@" indicates a calculated unit total. An "!" indicates the actual number of approved units has been reduced to match the subdivision plat or remaining area and no longer gives the entire rezoning quantity.

Built - This column reflects the number of units based on assigned premise addresses that have been issued a certificate of occupancy.

Remaining - This column calculates the Approved units minus the Built units and represents the number of units yet to be built for that rezoning case or portion of. **District** - This column indicates the Magisterial District containing the Zoning Case. An "*" indicates the zoning case is in more than one district.

For additional symbol explanation, refer to the notes at the end of the table.

Case Name ⁴ Approved ¹ **Case Number** Zone Type Built² Remaining **GATEWAY OAKS** SF PLN2001-00001 SR-1 8 7 1 SF **GREENWICH GREEN** REZ1990-0030 SR-5 8 1 7 1 **JONES - BOCS R-4** SF REZ1958-0000 63 1 11 52 SF **BRADLEY FOREST - BOCS** REZ1958-0000 **R-4** 180 1 164 16 SF **BRISTOW WOODS** REZ1989-0090 **SR-5** 16 0 16 COMPTON REZ1983-0002 SR-1 SF 6 1 4 2 SF COMPTON REZ1983-0002 **SR-5** 13 1 2 11 LION TRACT LAKE JACKSON SHORES - BOCS REZ1958-0000 **R-4** SF 54 @ 30 24

Table 8

Prince William County | Build-Out Analysis 2014

District

COLES

COLES

COLES

COLES

COLES

BRENTSVILLE

BRENTSVILLE

BRENTSVILLE

Case Name ⁴	Case Number	Zone	Туре	Approved ¹	Built ²	Remaining	District
MAGRATH LAKE JACKSON SHORES - BOCS	REZ1958-0000	R-4	SF	147 @	70	77	COLES
OAKS JOHNSON LAKE JACKSON HILLS - BOCS	REZ1958-0000	R-4	SF	99 @	31	68	COLES
CHIMNEYS	REZ1989-0055	SR-5	SF	2	0	2	GAINESVILLE
CHIMNEYS	REZ1989-0070	SR-5	SF	2	1	1	GAINESVILLE
GEISEL	REZ1984-0048	SR-1	SF	1	0	1	GAINESVILLE
GEISEL	REZ1984-0048	SR-5	SF	2	0	2	GAINESVILLE
MEADOWLIN	REZ1986-0001	SR-1	SF	40 !	34	6	GAINESVILLE
					tot	al ³ 271	

Notes:

- 1. Unless otherwise noted, approved units are based on recorded proffers. Cases marked with an @ are not proffered and the approved number of units is a theoretical yield considering allowed lot size and buildable area. Approved units marked with an exclamation point (!) indicates the actual number of approved units has been reduced to match the subdivision plat or remaining area and no longer gives the entire rezoning quantity.
- 2. Built units are based on 12/31/2014 GIS Premise Address database.
- 3. This total does not include any A-1 zoned residential subdivisions.
- 4. Case Names ending in "- BOCS" are from the original 1958 BOCS rezonings or later BOCS initiated and approved rezonings. In these instances, the subdivision name is the Case Name.



Rezonings Approved by the Board of County Supervisors that Created Additional Residential Units

Table 9			Ŭ					
Case Number	Case Name	Acreage	Single Family Units	Townhouse Units	Multi-Family Units	Unit Total	Approval Date	Application Type
PLN2013-00372	RESERVE AT CANNON BRANCH	15.15	26	-	-	26	4/15/2014	Rezoning
PLN2014-00020	HERITAGE CROSSING	15.80	-	102	-	102	5/06/2014	Rezoning
PLN2013-00291	THE HAVEN AT HAYMARKET CROSSING	19.78	-	-	316	316	7/15/2014	Rezoning
PLN2014-00099	KNIGHTSBRIDGE	2.07	-	-	30	30	10/14/2014	Rezoning
PLN2014-00187	GRANT AVENUE ASSEMBLAGE	21.29	56	-	-	56	11/18/2014	Rezoning
PLN2015-00057	NEW DOMINION SQUARE AMENDMENT	41.40	-	12	-	12	11/18/2014	Rezoning
PLN2014-00097	LONGPOINTE	21.86	-	-	216	216	12/16/2014	Rezoning
		137.35	82	114	562	758 To	tal Units	

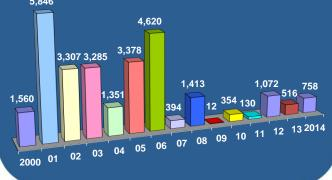
1/1/2014 through 12/31/2014

Column descriptions:

Case Number - This column indicates the case number attached to the zoning case. Case Name - This column indicates the current name attached to the zoning case. Acreage - This column indicates the amount of rezoned land area in acres. Single Family Units - This column indicates the approved quantity of detached single family dwelling units. Townhouse Units - This column indicates the approved quantity of attached single family dwelling units. Multi-Family Units - This column indicates the approved quantity of attached multi-family dwelling units. Unit Total - This column indicates the sum of dwelling units in the three categories. Approval Date - This column represents the date the rezoning was approved by the Board. Application Type - This column indicates the case type, in these instances, all cases were Rezonings.

Quick Facts!

Last year 758 new units were added to the Residential Inventory through Rezonings. 5.846





Inventory of Major Non-Residential Rezonings Remaining to be Built as of December 31, 2014

Column descriptions:

Case Name - This column indicates the current name attached to the zoning case. Cases with "(SUP)" at the end of the name are special use permits. A marketing name was shown on some cases in parentheses also.

Case Number - This column indicates the case number attached to the zoning or special use permit case.

Zone - This column indicates the zoning district of the zoned land.

Remaining Acreage - This column indicates the acreage that is still available to be built upon. This can represent the entire or a partial amount of the zoning or special use permit case.

Remaining Square Feet - This column indicates the potential amount of non-residential square feet that remains to be built of the indicated portion of the zoning or special use permit case.

District - This column indicates the Magisterial District containing the zoning or special use permit case. An "*" indicates the case is in more than one district.

For additional symbol explanation, refer to the notes at the end of the table.

Table 10

Case Name 1	Case Number	Zone	Remaining Acreage ²	Remaining Square Feet ³	District ⁴
3DF ASSOCIATES	PLN2005-00299	M-2	6.34	141,190	BRENTSVILLE
ABLE AT WELLINGTON	REZ1998-0022	M/T	3.55	34,794	BRENTSVILLE
AIRPORT COMMERCE CENTER	REZ1985-0045	B-1	2.99	19,562	BRENTSVILLE
AIRPORT GATEWAY COMMERCE CENTER I	PLN2011-00437	M/T	26.62	409,812	BRENTSVILLE
AIRPORT GATEWAY COMMERCE CENTER I	PLN2011-00437	PBD	74.63	1,132,472	BRENTSVILLE
AIRPORT GATEWAY COMMERCE CENTER II	PLN2002-00025	PBD	82.01	1,245,598	BRENTSVILLE
ALBRITE PROPERTY	PLN2007-00406	M/T	8.60	57,000	BRENTSVILLE
ALLIANCE MOVING	REZ1988-0075	M-2	3.08	29,000	BRENTSVILLE
ARC-BOCS	REZ1958-0021	M-1	414.29	3,383,752	BRENTSVILLE
BARRETTS CROSSING	PLN2001-00167	M-2	7.52	100,000	BRENTSVILLE
BEYER AUTOMOTIVE	PLN2001-00277	B-1	4.44	29,030	BRENTSVILLE

BRISTOW INDUSTRIAL PARKPLN2003-00242M/T42.13BRISTOW INDUSTRIAL PARKPLN2003-00242M-210.45BROAD RUN LOTPLN2011-00257M/T3.00BROAD VIEW CENTERREZ1989-0039M-250.37BUCKEYE TIMBER PROPERTIESPLN2008-00600M-223.00CAROLINA FREIGHTREZ1990-0069M/T2.68CASEY'S CORNERPLN2014-00095B-12.41COHN BERNSTEINREZ1971-0001M-2109.93CONTRACTORS COURTPLN2013-00113M/T6.78DWOSKINREZ1985-0048M/T26.15DWOSKINREZ1971-0029M-13.44ELI LILLYPLN2007-00299M-13.44ELI LILLYPLN2007-00749PBD117.10GAINESVILLE CENTERREZ1994-0016B-113.67GAINESVILLE DEVELOPMENTREZ1968-0026B-10.21GARDNERREZ1965-0052B-129.59	412,902 85,380 29,403 411,397 253,000 26,251 15,747	BRENTSVILLE BRENTSVILLE BRENTSVILLE BRENTSVILLE BRENTSVILLE BRENTSVILLE
BROAD RUN LOT PLN2011-00257 M/T 3.00 BROAD VIEW CENTER REZ1989-0039 M-2 50.37 BUCKEYE TIMBER PROPERTIES PLN2008-00600 M-2 23.00 CAROLINA FREIGHT REZ1990-0069 M/T 2.68 CASEY'S CORNER PLN2014-00095 B-1 2.41 COHN BERNSTEIN REZ1971-0001 M-2 109.93 CONTRACTORS COURT PLN2013-00113 M/T 6.78 DWOSKIN REZ1971-0029 M-2 19.74 EARL'S AUTOBODY PLN2007-00299 M-1 3.44 ELI LILLY PLN2007-00749 PBD 117.10 GAINESVILLE CENTER REZ1994-0016 B-1 13.67	29,403 411,397 253,000 26,251 15,747	BRENTSVILLE BRENTSVILLE BRENTSVILLE
BROADVIEW CENTER REZ1989-0039 M-2 50.37 BUCKEYE TIMBER PROPERTIES PLN2008-00600 M-2 23.00 CAROLINA FREIGHT REZ1990-0069 M/T 2.68 CASEY'S CORNER PLN2014-00095 B-1 2.41 COHN BERNSTEIN REZ1971-0001 M-2 109.93 CONTRACTORS COURT PLN2013-00113 M/T 6.78 DWOSKIN REZ1985-0048 M/T 26.15 DWOSKIN REZ1971-0029 M-2 19.74 EARL'S AUTOBODY PLN2007-00299 M-1 3.44 ELI LILLY PLN2007-00749 PBD 117.10 GAINESVILLE CENTER REZ1994-0016 B-1 13.67	411,397 253,000 26,251 15,747	BRENTSVILLE BRENTSVILLE
BUCKEYE TIMBER PROPERTIES PLN2008-00600 M-2 23.00 CAROLINA FREIGHT REZ1990-0069 M/T 2.68 CASEY'S CORNER PLN2014-00095 B-1 2.41 COHN BERNSTEIN REZ1971-0001 M-2 109.93 CONTRACTORS COURT PLN2013-00113 M/T 6.78 DWOSKIN REZ1985-0048 M/T 26.15 DWOSKIN REZ1971-0029 M-2 19.74 EARL'S AUTOBODY PLN2007-00299 M-1 3.44 ELI LILLY PLN2007-00749 PBD 19.29 ELI LILLY AT INNOVATION PLN2007-00749 PBD 117.10 GAINESVILLE CENTER REZ1994-0016 B-1 13.67 GAINESVILLE DEVELOPMENT REZ1968-0026 B-1 0.21	253,000 26,251 15,747	BRENTSVILLE
CAROLINA FREIGHT REZ1990-0069 M/T 2.68 CASEY'S CORNER PLN2014-00095 B-1 2.41 COHN BERNSTEIN REZ1971-0001 M-2 109.93 CONTRACTORS COURT PLN2013-00113 M/T 6.78 DWOSKIN REZ1985-0048 M/T 26.15 DWOSKIN REZ1971-0029 M-2 19.74 EARL'S AUTOBODY PLN2007-00299 M-1 3.44 ELI LILLY PLN2007-00749 PBD 19.29 ELI LILLY AT INNOVATION PLN2007-00749 PBD 117.10 GAINESVILLE CENTER REZ1994-0016 B-1 13.67 GAINESVILLE DEVELOPMENT REZ1968-0026 B-1 0.21	26,251 15,747	
CASEY'S CORNER PLN2014-00095 B-1 2.41 COHN BERNSTEIN REZ1971-0001 M-2 109.93 CONTRACTORS COURT PLN2013-00113 M/T 6.78 DWOSKIN REZ1985-0048 M/T 26.15 DWOSKIN REZ1971-0029 M-2 19.74 EARL'S AUTOBODY PLN2007-00299 M-1 3.44 ELI LILLY PLN2007-00343 PBD 19.29 ELI LILLY AT INNOVATION PLN2007-00749 PBD 117.10 GAINESVILLE CENTER REZ1994-0016 B-1 13.67 GAINESVILLE DEVELOPMENT REZ1968-0026 B-1 0.21	15,747	BRENTSVILLE
COHN BERNSTEIN REZ1971-0001 M-2 109.93 CONTRACTORS COURT PLN2013-00113 M/T 6.78 DWOSKIN REZ1985-0048 M/T 26.15 DWOSKIN REZ1971-0029 M-2 19.74 EARL'S AUTOBODY PLN2007-00299 M-1 3.44 ELI LILLY PLN2002-00343 PBD 19.29 ELI LILLY AT INNOVATION PLN2007-00749 PBD 117.10 GAINESVILLE CENTER REZ1994-0016 B-1 13.67		
CONTRACTORS COURT PLN2013-00113 M/T 6.78 DWOSKIN REZ1985-0048 M/T 26.15 DWOSKIN REZ1971-0029 M-2 19.74 EARL'S AUTOBODY PLN2007-00299 M-1 3.44 ELI LILLY PLN2002-00343 PBD 19.29 ELI LILLY AT INNOVATION PLN2007-00749 PBD 117.10 GAINESVILLE CENTER REZ1994-0016 B-1 13.67 GAINESVILLE DEVELOPMENT REZ1968-0026 B-1 0.21		BRENTSVILLE
DWOSKIN REZ1985-0048 M/T 26.15 DWOSKIN REZ1971-0029 M-2 19.74 EARL'S AUTOBODY PLN2007-00299 M-1 3.44 ELI LILLY PLN2002-00343 PBD 19.29 ELI LILLY AT INNOVATION PLN2007-00749 PBD 117.10 GAINESVILLE CENTER REZ1994-0016 B-1 13.67 GAINESVILLE DEVELOPMENT REZ1968-0026 B-1 0.21	897,815	BRENTSVILLE
DWOSKIN REZ1971-0029 M-2 19.74 EARL'S AUTOBODY PLN2007-00299 M-1 3.44 ELI LILLY PLN2002-00343 PBD 19.29 ELI LILLY AT INNOVATION PLN2007-00749 PBD 117.10 GAINESVILLE CENTER REZ1994-0016 B-1 13.67 GAINESVILLE DEVELOPMENT REZ1968-0026 B-1 0.21	66,451	BRENTSVILLE
EARL'S AUTOBODY PLN2007-00299 M-1 3.44 ELI LILLY PLN2002-00343 PBD 19.29 ELI LILLY AT INNOVATION PLN2007-00749 PBD 117.10 GAINESVILLE CENTER REZ1994-0016 B-1 13.67 GAINESVILLE DEVELOPMENT REZ1968-0026 B-1 0.21	256,292	BRENTSVILLE
ELI LILLY PLN2002-00343 PBD 19.29 ELI LILLY AT INNOVATION PLN2007-00749 PBD 117.10 GAINESVILLE CENTER REZ1994-0016 B-1 13.67 GAINESVILLE DEVELOPMENT REZ1968-0026 B-1 0.21	161,226	BRENTSVILLE
ELI LILLY AT INNOVATION PLN2007-00749 PBD 117.10 GAINESVILLE CENTER REZ1994-0016 B-1 13.67 GAINESVILLE DEVELOPMENT REZ1968-0026 B-1 0.21	49,400	BRENTSVILLE
GAINESVILLE CENTER REZ1994-0016 B-1 13.67 GAINESVILLE DEVELOPMENT REZ1968-0026 B-1 0.21	189,055	BRENTSVILLE
GAINESVILLE DEVELOPMENTREZ1968-0026B-10.21	1,147,720	BRENTSVILLE
	89,324	BRENTSVILLE
GARDNER REZ1965-0052 B-1 29.59	1,372	BRENTSVILLE
	193,339	BRENTSVILLE
GASKINS REZ1979-0042 M-2 6.40	52,262	BRENTSVILLE
GOUGH REZ1958-0004 B-1 2.63	17,156	BRENTSVILLE
HB INVESTMENTS PLN2006-00185 M-1 1.75	20,800	BRENTSVILLE
HERBERT REZ1976-0020 M-1 29.24	238,880	BRENTSVILLE
HERITAGE CROSSING PLN2014-00020 PMR 3.97	38,870	BRENTSVILLE
HORNBAKER INDUSTRIAL PARK PLN2001-00313 M-1 8.06	65,830	BRENTSVILLE
HORNBAKER INDUSTRIAL PARK-PHASE 3 PLN2008-00354 M/T 10.07	98,696	BRENTSVILLE
HUNTER - BOCS REZ1958-0021 M-1 31.62	258,273	BRENTSVILLE
HUNTER AT HAYMARKET PLN2010-00182 O(M) 35.01	343,146	BRENTSVILLE
HUNTER PROPERTY PLN2010-00309 M-1 97.18	793,718	BRENTSVILLE
HURST REZ1965-0009 M-1 23.38	152,765	BRENTSVILLE
IBM REZ1980-0030 M-2 56.01	457,488	BRENTSVILLE
IBM PROFFER AMENDMENTPLN2008-00154PBD46.01	450,973	BRENTSVILLE
INDEPENDENCE REZ1996-0029 M-2 48.85	398,955	BRENTSVILLE

Case Name 1	Case Number	Zone	Remaining Acreage ²	Remaining Square Feet ³	District ⁴
INDEPENDENCE REALTY	PLN2011-00404	M/T	5.31	52,052	BRENTSVILLE
INDUSTRIAL COMPLEX - BOCS	REZ1979-0039	M-2	156.27	1,276,358	BRENTSVILLE
INDUSTRIAL COMPLEX - BOCS		PBD			-
	PLN2007-00535		297.60	2,916,742	BRENTSVILLE
	PLN2007-00522	M-2	1.82	14,872	BRENTSVILLE
JAMES MADISON BUSINESS PARK	PLN2010-00045	B-1	12.30	80,387	BRENTSVILLE
JPI-YORKSHIRE	PLN2006-00072	B-1	3.61	25,000	BRENTSVILLE
KIM & PAK PARCEL	PLN2005-00216	O(M)	0.97	9,507	BRENTSVILLE
LACY	REZ1958-0034	M-1	17.45	142,523	BRENTSVILLE
LAKE VIEW PROFESSIONAL CENTER	PLN2010-00193	O(M)	10.02	129,500	BRENTSVILLE
LAWS AUCTION	REZ1989-0064	B-1	1.95	12,723	BRENTSVILLE
LEWIS	REZ1969-0034	M-1	6.16	50,295	BRENTSVILLE
MADISON SQUARE	PLN2008-00325	PMD	18.24	162,200	BRENTSVILLE
MANASSAS ASSOCIATES I	REZ1974-0037	B-1	14.35	93,746	BRENTSVILLE
MANASSAS BUSINESS PARK	PLN2006-00498	PBD	155.84	573,000	BRENTSVILLE
MARSHALL CENTER	REZ1988-0083	B-1	25.07	163,788	BRENTSVILLE
MATRIX	PLN2001-00348	M-1	3.98	32,507	BRENTSVILLE
MAUCK	REZ1982-0001	M-2	8.77	71,595	BRENTSVILLE
MCDONALDS	REZ1991-0017	B-1	0.70	4,574	BRENTSVILLE
MECKLER	REZ1969-0022	B-1	4.17	27,275	BRENTSVILLE
MOORE	REZ1970-0015	M-1	17.92	146,362	BRENTSVILLE
N AND E COMPANY	REZ1971-0042	M-1	34.75	283,785	BRENTSVILLE *
NEW BRISTOW OFFICE CENTER	PLN2005-00014	O(L)	1.37	8,958	BRENTSVILLE
NEW BRISTOW VILLAGE	PLN2001-00157	PMR	15.96	175,000	BRENTSVILLE
PAXTON BUSINESS PARK	PLN2001-00269	M-1	20.45	167,002	BRENTSVILLE
PAXTON BUSINESS PARK	PLN2001-00269	O(F)	11.45	112,199	BRENTSVILLE
PLANTATION INVESTMENT	REZ1974-0036	M-2	9.67	78,979	BRENTSVILLE
POMEROY - BOCS	REZ1979-0039	M-2	10.14	82,778	BRENTSVILLE
PRICE EAGLE	REZ1986-0018	B-1	6.14	40,110	BRENTSVILLE
PRINCE WILLIAM ELECTRIC COOPERATIVE	REZ1958-0060	B-1	15.93	104,087	BRENTSVILLE
PRINCE WILLIAM GATEWAY	PLN2006-00943	O(M)	16.07	157,454	BRENTSVILLE
RANDOLPH RIDGE, LLC	PLN2011-00325	M/T	4.88	29,504	BRENTSVILLE

RECTOR SEELEY REZ1966-0047 M-1 28.04 229,017 BRENTSVILL REDSTONE INDUSTRIAL PARK PI.N2008-00253 M-1 47.68 339,425 BRENTSVILL RINALDI REZ1979-0039 M-2 8.86 72,331 BRENTSVILLI RINALDI - BOCS REZ1979-0039 M-2 8.86 72,331 BRENTSVILLI SARAH CENTER PLN2008-00260 M-1 10.72 87,801 BRENTSVILLI SARAH CENTER PLN2008-00260 M-2 1.78 21,600 BRENTSVILLI SARLE CENTER PLN2014-00096 B-1 3.75 6,558 BRENTSVILLI SHELTS PROPERTY / HORNBAKER INDUSTRIAL PLN2013-00329 MT 4.30 42,643 BRENTSVILLI SOMER WOOD PLN2004-00026 O(1) 3.43 22,442 BRENTSVILLI SOMERWOOD PLN2004-00026 O(1) 3.43 22,442 BRENTSVILLI SOMERWOOD REZ1989-0038 B-1 0.67 4,380 BRENTSVILLI STADLER PROPERTY PLN201-00074	Case Name 1	Case Number	Zone	Remaining Acreage ²	Remaining Square Feet ³	District ⁴
REDSTONE INDUSTRIAL PARK PLN2008-00253 M-1 47.68 389,426 BRENTSVILLI RINALDI RINALDI - BOCS REZ1997-0035 M-1 2.32 16,949 BRENTSVILLI RPT INDUSTRIAL PARK REZ1998-0056 M-1 10.72 87,801 BRENTSVILLI SARAH CENTER SAVILLE REZ1989-0056 M-1 10.72 87,801 BRENTSVILLI SARAH CENTER SAVILLE REZ1987-0077 M-1 4.79 39,118 BRENTSVILLI SILLS PROPERTY / HORNBAKER INDUSTRIAL PLN2014-00096 B-1 3.75 6.558 BRENTSVILLI SOMER WOOD SOMER WOOD PLN2002-00202 O/L 3.43 22,442 BRENTSVILLI STOMES REZ1987-0037 B-1 3.14 20,356 BRENTSVILLI SOMER WOOD BED 87.02 853,126 BRENTSVILLI STOMES REZ1987-0037 B-1 3.14 20,356 BRENTSVILLI STONES REZ1987-0038 B-1 0.67 4,380 BRENTSVILLI STONES REZ1989-0038 B-1 0.67 4,380 BRENTSVILLI STONES REZ1989-0039 PA2 2.101 172,540 BRENTSVILLI STONES REZ1989-0030 PA2 7.24 60,000 BRENTSVIL	RECTOR	REZ1976-0002	B-1	9.64	62,993	BRENTSVILLE
RIALDI REZ1997-0035 M-1 2.32 18,949 BRENTSVILLI RINALDI - BOCS RINALDI - BOCS REZ1979-0039 M-2 8.86 72,331 BRENTSVILLI BRENTSVILLI SARAH CENTER SARAH CENTER PLN2008-00280 M-2 1.78 21,600 BRENTSVILLI SAVILLE SAVILLE REZ1967-0017 M-1 4.79 39,118 BRENTSVILLI SILLS PROPERTY / HORBAKER INDUSTRIAL PLN2014-00026 0.1 3.43 22,634 BRENTSVILLI SOMERWOOD PLN2002-00026 O(L) 3.43 22,442 BRENTSVILLI SOMERWOOD PLN2001-00007 B-1 3.14 20,536 BRENTSVILLI STOKES REZ1987-0089 PBD 26.01 254,965 BRENTSVILLI STOKES REZ1987-0089 PBD 26.01 254,965 BRENTSVILLI STOKES REZ1987-0089 PBD 26.01 254,965 BRENTSVILLI STOKES REZ1986-0021 M-1 3.51 273,724 BRENTSVILLI STOKES REZ1986-0021 M-1 3.51 273,724 BRENTSVILLI UNIVERSITY VILLAGE PLN2010-0036 M-1 2.64 0,000 BRENTSVILLI UNIVERSITY VILLAGE PLN2004-00165	RECTOR SEELEY	REZ1966-0047	M-1	28.04	229,017	BRENTSVILLE
RNALDI- BOCS REZ1979-0039 M-2 8.86 72,331 BRENTSVILLI RPT INDUSTRIAL PARK RPT INDUSTRIAL PARK REZ1989-0056 M-1 10.72 87,801 BRENTSVILLI SARAH CENTER SARAH CENTER PLN2008-00280 M-2 1.78 21,600 BRENTSVILLI SHEETZ-BALLS FORD ROAD (SUP) PLN2014-00096 B-1 3.75 6.558 BRENTSVILLI SOMERWOOD SILLS PROFERTY / HORNBAKER INDUSTRIAL PLN2014-00096 B-1 3.75 6.558 BRENTSVILLI SOMERWOOD SOMERWOOD PLN2002-00202 OL() 3.43 22,442 BRENTSVILLI STOLER PROFERTY / HORNBAKER INDUSTRIAL PLN2002-00206 OL() 3.43 22,442 BRENTSVILLI STOLER PROFERTY SOMERWOOD PLN2002-00206 OL() 3.43 22,643 BRENTSVILLI STOLER PROFERTY STOKES REZ1987-0039 PBD 26,01 25,4965 BRENTSVILLI STRINGER STONECREST REZ1987-0003 B-1 0.67 4,380 BRENTSVILLI STRINGER PLN2001-00174 B-1 1.38 9,017 BRENTSVILLI STRINGER PLN2001-00174 B-1 1.36<	REDSTONE INDUSTRIAL PARK	PLN2008-00253	M-1	47.68	389,426	BRENTSVILLE
RPT INDUSTRIAL PARK REZ1989-0056 M-1 10.72 87.801 BRENTSVILLI SARAH CENTER SARAH CENTER PIX.2008-00280 M-2 1.78 21.600 BRENTSVILLI SAVILLE SAVILLE REZ1967-0017 M-1 4.79 39.118 BRENTSVILLI SILLS FORD ROAD (SUP) PIX.2014-00096 B-1 3.75 6.558 BRENTSVILLI SILLS PROPERTY / HORNBAKER INDUSTRIAL PIX.2003-0026 O(L) 3.43 22.442 BRENTSVILLI SOMER WOOD PIX.2002-0026 O(L) 3.43 22.442 BRENTSVILLI STADLER PROPERTY BRENTSVILLI STADLER PROPERTY PIX.2001-00076 B-1 3.14 20.536 BRENTSVILLI STADLER PROPERTY STONECREST REZ1987-0089 PBD 26.01 254.965 BRENTSVILLI STINIGER SUPEROR PROPERTIES - BOCS REZ1989-0034 B-1 0.67 4,380 BRENTSVILLI UNIVERSITY VILLAGE PIX.2003-00250 M-2 7.24 60.00 BRENTSVILLI UNIVERSITY VILLAGE PIX.2003-00250 M-2 7.24 60.00 BRENTSVILLI UNIVERSITY VILLAGE PIX.2003-00250 M-2 7.24 60.00 BRENTSVILLI UNIVERSITY VILLAGE P	RINALDI	REZ1987-0035	M-1	2.32	18,949	BRENTSVILLE
SARAH CENTER PLN2008-00280 M-2 1.78 21.600 BRENTSVILLI SAVILLE REZ1967-0017 M-1 4.79 39,118 BRENTSVILLI SHEETZ-BALLS FOOR ROAD (SUP) PLN2014-00096 B-1 3.75 6.558 BRENTSVILLI SULLS PROPERTY / HORNBAKER INDUSTRIAL PLN2002-00026 O(L) 3.43 22.442 BRENTSVILLI SOMERWOOD PLN2002-00026 O(L) 3.43 22.442 BRENTSVILLI SOMERWOOD PLN2005-00600 PBD 87.02 883.126 BRENTSVILLI STADLER PROPERTY PLN2011-00007 B-1 3.14 20.536 BRENTSVILLI STOKES REZ1987-0039 PBD 26.01 254.965 BRENTSVILLI STONEGRER PLN2001-00174 B-1 1.38 9.017 BRENTSVILLI SUPERIOR PROPERTIES - BOCS REZ1987-0032 M-2 7.24 60.000 BRENTSVILLI UNIVERSITY VILLAGE PLN2003-00250 M-2 7.24 60.000 BRENTSVILLI UNIVERSITY VILLAGE PLN20	RINALDI - BOCS	REZ1979-0039	M-2	8.86	72,331	BRENTSVILLE
SAVILLE REZ1967-0017 M-1 4.79 39,118 BRENTSVILLI SHEETZ-BALLS FOR DR OAD (SUP) PLN2014-00096 B-1 3.75 6.558 BRENTSVILLI SILLS PROPERTY / HORNBAKER INDUSTRIAL PLN2013-00329 MT 4.30 42,634 BRENTSVILLI SOMERWOOD PLN2002-00026 O(L) 3.43 22,442 BRENTSVILLI SOWDER PROFFER AMENDMENT PLN2005-00600 PBD 87.02 853,126 BRENTSVILLI STADLER PROPERTY PLN2011-00007 B-1 3.14 20,536 BRENTSVILLI STOKES REZ1987-0089 PBD 26.01 254,965 BRENTSVILLI STONECREST REZ1989-0038 B-1 0.67 4,380 BRENTSVILLI SUPERIOR PROFERTIES - BOCS REZ1958-0021 M-1 33.51 273,724 BRENTSVILLI UNIVERSITY VILLAGE PLN2003-00250 M-2 7.24 60,000 BRENTSVILLI UNIVERSITY VILLAGE PLN2012-00366 A-1 17.64 40,000 BRENTSVILLI VIRGINIA GARE RENT	RPT INDUSTRIAL PARK	REZ1989-0056	M-1	10.72	87,801	BRENTSVILLE
SHEETZ-BALLS FORD ROAD (SUP) PLN2014-00096 B-1 3.75 6.558 BRENTSVILLI SILLS PROPERTY / HORNBAKER INDUSTRIAL PLN2013-00329 MT 4.30 42.634 BRENTSVILLI SOMER WOOD PLN2002-00026 O(L) 3.43 22.442 BRENTSVILLI SOWDER PROFFER AMENDMENT PLN2010-0007 B-1 3.14 20.536 BRENTSVILLI STALER PROPERTY PLN2011-00007 B-1 3.14 254,965 BRENTSVILLI STOKES RE21987-0089 PBD 26.01 254,965 BRENTSVILLI STONECREST RE21989-0038 B-1 0.67 4,380 BRENTSVILLI SUPERIOR PROPERTIES - BOCS RE21986-0021 M-1 3.51 273,724 BRENTSVILLI UNIVERSITY VILLAGE PLN2003-00250 M-2 7.24 60,000 BRENTSVILLI UNIVERSITY VILLAGE PLN2012-0036 A-1 17.64 40,000 BRENTSVILLI VICTORY'S CROSSING CHURCH (SUP) PLN2014-00198 B-1 0.54 48,500 BRENTSVILLI <t< td=""><td>SARAH CENTER</td><td>PLN2008-00280</td><td>M-2</td><td>1.78</td><td>21,600</td><td>BRENTSVILLE</td></t<>	SARAH CENTER	PLN2008-00280	M-2	1.78	21,600	BRENTSVILLE
SILLS PROPERTY / HORNBAKER INDUSTRIAL PLN2013-00329 MT 4.30 42,634 BRENTSVILLI SOMERWOOD PLN2002-00026 O(L) 3.43 22,442 BRENTSVILLI SOWDER PROFFER AMENDMENT PLN2005-00600 PBD 87.02 853,126 BRENTSVILLI STADLER PROFERTY PLN2011-00007 B-1 3.14 20,536 BRENTSVILLI STOKES RE21987-0089 PBD 26.01 254,965 BRENTSVILLI STONECREST REZ1987-0089 PBD 26.01 254,965 BRENTSVILLI SUPERIOR PROPERTIES - BOCS RE21987-0021 M-1 33.51 273,724 BRENTSVILLI SUPERIOR PROPERTIES - BOCS RE21958-0021 M-1 33.51 273,724 BRENTSVILLI UNIVERSITY VILLAGE PLN2003-00250 M-2 7.24 60.000 BRENTSVILLI UNIVERSITY VILLAGE PLN2012-00153 M-1 2.76 22,542 BRENTSVILLI VIRGINA GRAEWAY PROMENDE HOTEL PLN2014-00198 B-1 0.54 45,500 BRENTSVILLI	SAVILLE	REZ1967-0017	M-1	4.79	39,118	BRENTSVILLE
SOMERWOOD PLN2002-00026 O(L) 3.43 22,442 BRENTSVILLI SOWDER PROFFER AMENDMENT PLN2005-00600 PBD 87.02 853,126 BRENTSVILLI STADLER PROPERTY PLN2011-00007 B-1 3.14 20,536 BRENTSVILLI STOKES REZ1987-0089 PBD 26.01 254,965 BRENTSVILLI STOREREST REZ1989-0038 B-1 0.67 4,380 BRENTSVILLI SUPERIOR PROPERTIES - BOCS REZ1989-0034 RPC 21.01 273,724 BRENTSVILLI UNIVERSITY VILLAGE PLN2003-00250 M-2 7.24 60,000 BRENTSVILLI UNIVERSITY VILLAGE PLN2003-00250 M-2 7.24 60,000 BRENTSVILLI VIRGINIA GRAME RENTAL, INC. PLN2012-00366 A-1 17.64 40,000 BRENTSVILLI VIRGINIA GRAME RENTAL, INC. PLN2012-00366 A-1 17.64 40,000 BRENTSVILLI VIRGINIA MEADOWS REZ1988-0004 M-2 19.15 156,396 BRENTSVILLI VIRGINIA MEADOWS<	SHEETZ-BALLS FORD ROAD (SUP)	PLN2014-00096	B-1	3.75	6,558	BRENTSVILLE
SOWDER PROFFER AMENDMENT PLN2005-00600 PBD 87.02 853,126 BRENTSVILLI STADLER PROPERTY PLN2011-00007 B-1 3.14 20,536 BRENTSVILLI STOKES REZ1987-0089 PBD 26.01 254,965 BRENTSVILLI STONECREST REZ1989-0038 B-1 0.67 4,380 BRENTSVILLI STRINGER PLN2001-00174 B-1 1.38 9,017 BRENTSVILLI SUPERIOR PROPERTIES - BOCS REZ1986-0021 M-1 33.51 273,724 BRENTSVILLI UNIVERSITY VILLAGE PLN2003-00250 M-2 7.24 60,000 BRENTSVILLI UNIVERSITY VILLAGE PLN2003-00250 M-2 7.24 60,000 BRENTSVILLI VICTORY'S CROSING CHURCH (SUP) PLN2012-00366 A-1 17.64 40,000 BRENTSVILLI VIRGINIA CRANE RENTAL, INC. PLN2012-00153 M-1 2.76 22,542 BRENTSVILLI VIRGINIA CRANE RENTAL, INC. PLN2014-00138 B-1 0.54 84,500 BRENTSVILLI VIRGINI	SILLS PROPERTY / HORNBAKER INDUSTRIAL	PLN2013-00329	M/T	4.30	42,634	BRENTSVILLE
STADLER PROPERTY PLN2011-00007 B-1 3.14 20,536 BRENTSVILLI STOKES REZ1987-0089 PBD 26.01 254,965 BRENTSVILLI STONECREST REZ1989-0038 B-1 0.67 4,380 BRENTSVILLI STRINGER PLN2001-00174 B-1 1.38 9,017 BRENTSVILLI SUPERIOR PROPERTIES - BOCS REZ1958-0021 M-1 33.51 273,724 BRENTSVILLI UNIVERSITY VILLAGE PLN2008-00324 RPC 21.01 172,540 BRENTSVILLI VINVERSITY VILLAGE PLN2003-00250 M-2 7.24 60,000 BRENTSVILLI VICTORY'S CROSSING CHURCH (SUP) PLN2012-00366 A-1 17.64 40,000 BRENTSVILLI VIRGINIA CRANE RENTAL, INC. PLN2012-00366 A-1 17.64 40,000 BRENTSVILLI VIRGINIA CRANE RENTAL, INC. PLN2014-00198 B-1 0.54 84,500 BRENTSVILLI VIRGINIA GATEWAY PROMENADE HOTEL PLN2014-00198 B-1 0.54 84,500 BRENTSVILLI <	SOMERWOOD	PLN2002-00026	O(L)	3.43	22,442	BRENTSVILLE
STOKESREZ1987-0089PBD26.01254,965BRENTSVILLISTONECRESTREZ1989-0038B-10.674,380BRENTSVILLISTRINGERPLN2001-00174B-11.389,017BRENTSVILLISUPERIOR PROPERTIES - BOCSREZ1958-0021M-133.51273,724BRENTSVILLITHE SHOPPES AT LAKE MANASSASPLN2008-00324RPC21.01172,540BRENTSVILLIUNIVERSITY VILLAGEPLN2003-00250M-27.2460,000BRENTSVILLIVICTORY'S CROSSING CHURCH (SUP)PLN2012-00366A-117.6440,000BRENTSVILLIVIRGINIA CRANE RENTAL, INC.PLN2012-00366A-12.7622,542BRENTSVILLIVIRGINIA GATEWAY PROMENADE HOTELPLN2014-00198B-10.5484,500BRENTSVILLIVIRGINIA MEADOWSREZ1986-0004M-219.15156,396BRENTSVILLIWAUA-VA. TIRE & AUTO SUP AMENDMENT (SUP)PLN2013-00275B-12.6811,700BRENTSVILLIWELLINGFORD INDUSTRIAL PARKREZ1984-0053M-12.5020,427BRENTSVILLIWELLINGFORD SOUTHRE21989-0069M-226.85219,288BRENTSVILLIWELLINGFORD EQUITIESREZ1989-0067M-23.0625,003BRENTSVILLIWELLINGFORD GLENPLN2004-00105O(F)14.66148,500BRENTSVILLIWELLINGFORD SOUTHREZ1989-0057M-23.0625,003BRENTSVILLIWELLINGFORD SOUTHREZ1989-0057M-23.0625,003	SOWDER PROFFER AMENDMENT	PLN2005-00600	PBD	87.02	853,126	BRENTSVILLE
STONECREST REZ1989-0038 B-1 0.67 4,380 BRENTSVILLI STRINGER STRINGER PLN2001-00174 B-1 1.38 9,017 BRENTSVILLI SUPERIOR PROPERTIES - BOCS REZ1958-0021 M-1 33.51 273,724 BRENTSVILLI BRENTSVILLI SUPERIOR PROPERTIES - BOCS REZ1958-0021 M-1 33.51 273,724 BRENTSVILLI BRENTSVILLI BRENTSVILLI UNIVERSITY VILLAGE PLN2008-00324 RPC 21.01 172,540 BRENTSVILLI BRENTSVILLI UNIVERSITY VILLAGE PLN2003-00250 M-2 7.24 60,000 BRENTSVILLI UNIVERSITY VILLAGE PLN2003-00250 PMD 27.59 173,300 BRENTSVILLI UNIVERSITY VILLAGE PLN2012-00366 A-1 17.64 40,000 BRENTSVILLI UNIVERSITY VILLAGE PLN2012-00153 M-1 2.76 22,542 BRENTSVILLI UNIVERSITY VILLAGE PLN2012-00153 M-1 2.76 22,542 BRENTSVILLI UNIVERSITY PROMENADE HOTEL PLN2014-00198 B-1 0.54 84,500 BRENTSVILLI UNIVERSITY AND SUP AMENDMENT (SUP) PLN2013-00275 B-1 2.68 11,700 BRENTSVILLI UNIVERSITY AND SUP AMENDMENT (SUP) PLN2013-00275 B-1 2.68 11,702 BR	STADLER PROPERTY	PLN2011-00007	B-1	3.14	20,536	BRENTSVILLE
STRINGERPLN2001-00174B-11.389,017BRENTSVILLISUPERIOR PROPERTIES - BOCSREZ1958-0021M-133.51273,724BRENTSVILLITHE SHOPPES AT LAKE MANASSASPLN2008-00324RPC21.01172,540BRENTSVILLIUNIVERSITY VILLAGEPLN2003-00250M-27.2460,000BRENTSVILLIUNIVERSITY VILLAGEPLN2003-00250PMD27.59173,300BRENTSVILLIVICTORY'S CROSSING CHURCH (SUP)PLN2012-00366A-117.6440,000BRENTSVILLIVIRGINIA CRANE RENTAL, INC.PLN2012-00153M-12.7622,542BRENTSVILLIVIRGINIA GATEWAY PROMENADE HOTELPLN2014-00198B-10.5484,500BRENTSVILLIVIRGINIA MEADOWSREZ1986-0004M-219.15156,396BRENTSVILLIWAWA-VA. TIRE & AUTO SUP AMENDMENT (SUP)PLN2013-00275B-12.6811,700BRENTSVILLIWELLINGFORD INDUSTRIAL PARKPLN2004-00180M-18.4569,021BRENTSVILLIWELLINGFORD SOUTHREZ1989-0069M-226.85219,288BRENTSVILLIWELLINGFORD SOUTHREZ1989-0057M-23.0625,003BRENTSVILLIWELLINGTON EQUITIESREZ1985-0057M-23.0625,003BRENTSVILLIWELLINGTON GLENPLN2004-00105O(F)14.66148,500BRENTSVILLI	STOKES	REZ1987-0089	PBD	26.01	254,965	BRENTSVILLE *
SUPERIOR PROPERTIES - BOCS REZ1958-0021 M-1 33.51 273,724 BRENTSVILL THE SHOPPES AT LAKE MANASSAS PLN2008-00324 RPC 21.01 172,540 BRENTSVILL UNIVERSITY VILLAGE PLN2003-00250 M-2 7.24 60,000 BRENTSVILL UNIVERSITY VILLAGE PLN2003-00250 PMD 27.59 173,300 BRENTSVILL VICTORY'S CROSSING CHURCH (SUP) PLN2012-00366 A-1 17.64 40,000 BRENTSVILL VIRGINIA CRANE RENTAL, INC. PLN2012-00153 M-1 2.76 22,542 BRENTSVILL VIRGINIA GATEWAY PROMENADE HOTEL PLN2014-00198 B-1 0.54 84,500 BRENTSVILL VIRGINIA MEADOWS REZ1986-0004 M-2 19.15 156,396 BRENTSVILL VIRGINIA MEADOWS REZ1984-0053 M-1 2.50 20,427 BRENTSVILL WELLINGFORD INDUSTRIAL PARK PLN2004-00180 M-1 8.45 69,021 BRENTSVILL WELLINGFORD SOUTH REZ1989-0069 M-2 26.85 219,288 BRENTSVILL <td>STONECREST</td> <td>REZ1989-0038</td> <td>B-1</td> <td>0.67</td> <td>4,380</td> <td>BRENTSVILLE</td>	STONECREST	REZ1989-0038	B-1	0.67	4,380	BRENTSVILLE
THE SHOPPES AT LAKE MANASSAS PLN2008-00324 RPC 21.01 172,540 BRENTSVILL UNIVERSITY VILLAGE PLN2003-00250 M-2 7.24 60,000 BRENTSVILL UNIVERSITY VILLAGE PLN2003-00250 PMD 27.59 173,300 BRENTSVILL VICTORY'S CROSSING CHURCH (SUP) PLN2012-00366 A-1 17.64 40,000 BRENTSVILL VIRGINIA CRANE RENTAL, INC. PLN2012-00153 M-1 2.76 22,542 BRENTSVILL VIRGINIA GATEWAY PROMENADE HOTEL PLN2014-00198 B-1 0.54 84,500 BRENTSVILL VIRGINIA MEADOWS REZ1986-0004 M-2 19.15 156,396 BRENTSVILL VAWA-VA. TIRE & AUTO SUP AMENDMENT (SUP) PLN2013-00275 B-1 2.68 11,700 BRENTSVILL WELLINGFORD INDUSTRIAL PARK REZ1984-0053 M-1 2.50 20,427 BRENTSVILL WELLINGFORD SOUTH REZ1989-0069 M-2 26.85 219,288 BRENTSVILL WELLINGTON GLEN PLN2004-00105 O(F) 14.66 148,500 <td< td=""><td>STRINGER</td><td>PLN2001-00174</td><td>B-1</td><td>1.38</td><td>9,017</td><td>BRENTSVILLE</td></td<>	STRINGER	PLN2001-00174	B-1	1.38	9,017	BRENTSVILLE
UNIVERSITY VILLAGEPLN2003-00250M-27.2460,000BRENTSVILLIUNIVERSITY VILLAGEPLN2003-00250PMD27.59173,300BRENTSVILLIVICTORY'S CROSSING CHURCH (SUP)PLN2012-00366A-117.6440,000BRENTSVILLIVIRGINIA CRANE RENTAL, INC.PLN2012-00153M-12.7622,542BRENTSVILLIVIRGINIA GATEWAY PROMENADE HOTELPLN2014-00198B-10.5484,500BRENTSVILLIVIRGINIA MEADOWSREZ1986-0004M-219.15156,396BRENTSVILLIWAWA-VA. TIRE & AUTO SUP AMENDMENT (SUP)PLN2013-00275B-12.6811,700BRENTSVILLIWELLINGFORD INDUSTRIAL PARKREZ1984-0053M-12.5020,427BRENTSVILLIWELLINGFORD SOUTHREZ1989-0069M-226.85219,288BRENTSVILLIWELLINGTON EQUITIESREZ1985-0057M-23.0625,003BRENTSVILLIWELLINGTON GLENPLN2004-00105O(F)14.66148,500BRENTSVILLI	SUPERIOR PROPERTIES - BOCS	REZ1958-0021	M-1	33.51	273,724	BRENTSVILLE
UNIVERSITY VILLAGEPLN2003-00250PMD27.59173,300BRENTSVILLIVICTORY'S CROSSING CHURCH (SUP)PLN2012-00366A-117.6440,000BRENTSVILLIVIRGINIA CRANE RENTAL, INC.PLN2012-00153M-12.7622,542BRENTSVILLIVIRGINIA GATEWAY PROMENADE HOTELPLN2014-00198B-10.5484,500BRENTSVILLIVIRGINIA MEADOWSREZ1986-0004M-219.15156,396BRENTSVILLIWAWA-VA. TIRE & AUTO SUP AMENDMENT (SUP)PLN2013-00275B-12.6811,700BRENTSVILLIWELLINGFORD INDUSTRIAL PARKREZ1984-0053M-12.5020,427BRENTSVILLIWELLINGFORD SOUTHREZ1989-0069M-226.85219,288BRENTSVILLIWELLINGTON EQUITIESREZ1985-0057M-23.0625,003BRENTSVILLIWELLINGTON GLENPLN2004-00105O(F)14.66148,500BRENTSVILLI	THE SHOPPES AT LAKE MANASSAS	PLN2008-00324	RPC	21.01	172,540	BRENTSVILLE
VICTORY'S CROSSING CHURCH (SUP)PLN2012-00366A-117.6440,000BRENTSVILLIVIRGINIA CRANE RENTAL, INC.PLN2012-00153M-12.7622,542BRENTSVILLIVIRGINIA GATEWAY PROMENADE HOTELPLN2014-00198B-10.5484,500BRENTSVILLIVIRGINIA MEADOWSREZ1986-0004M-219.15156,396BRENTSVILLIWAWA-VA. TIRE & AUTO SUP AMENDMENT (SUP)PLN2013-00275B-12.6811,700BRENTSVILLIWELLINGFORD INDUSTRIAL PARKREZ1984-0053M-12.5020,427BRENTSVILLIWELLINGFORD SOUTHREZ1989-0069M-226.85219,288BRENTSVILLIWELLINGTON EQUITIESREZ1985-0057M-23.0625,003BRENTSVILLIWELLINGTON GLENPLN2004-00105O(F)14.66148,500BRENTSVILLI	UNIVERSITY VILLAGE	PLN2003-00250	M-2	7.24	60,000	BRENTSVILLE
VIRGINIA CRANE RENTAL, INC.PLN2012-00153M-12.7622,542BRENTSVILLIVIRGINIA GATEWAY PROMENADE HOTELPLN2014-00198B-10.5484,500BRENTSVILLIVIRGINIA MEADOWSREZ1986-0004M-219.15156,396BRENTSVILLIWAWA-VA. TIRE & AUTO SUP AMENDMENT (SUP)PLN2013-00275B-12.6811,700BRENTSVILLIWELLINGFORD INDUSTRIAL PARKREZ1984-0053M-12.5020,427BRENTSVILLIWELLINGFORD SOUTHREZ1989-0069M-226.85219,288BRENTSVILLIWELLINGTON EQUITIESREZ1985-0057M-23.0625,003BRENTSVILLIWELLINGTON GLENPLN2004-00105O(F)14.66148,500BRENTSVILLI	UNIVERSITY VILLAGE	PLN2003-00250	PMD	27.59	173,300	BRENTSVILLE
VIRGINIA GATEWAY PROMENADE HOTELPLN2014-00198B-10.5484,500BRENTSVILLVIRGINIA MEADOWSREZ1986-0004M-219.15156,396BRENTSVILLWAWA-VA. TIRE & AUTO SUP AMENDMENT (SUP)PLN2013-00275B-12.6811,700BRENTSVILLWELLINGFORD INDUSTRIAL PARKREZ1984-0053M-12.5020,427BRENTSVILLWELLINGFORD INDUSTRIAL PARKPLN2004-00180M-18.4569,021BRENTSVILLWELLINGFORD SOUTHREZ1989-0069M-226.85219,288BRENTSVILLWELLINGTON EQUITIESREZ1985-0057M-23.0625,003BRENTSVILLWELLINGTON GLENPLN2004-00105O(F)14.66148,500BRENTSVILL	VICTORY'S CROSSING CHURCH (SUP)	PLN2012-00366	A-1	17.64	40,000	BRENTSVILLE
VIRGINIA MEADOWSREZ1986-0004M-219.15156,396BRENTSVILLWAWA-VA. TIRE & AUTO SUP AMENDMENT (SUP)PLN2013-00275B-12.6811,700BRENTSVILLWELLINGFORD INDUSTRIAL PARKREZ1984-0053M-12.5020,427BRENTSVILLWELLINGFORD INDUSTRIAL PARKPLN2004-00180M-18.4569,021BRENTSVILLWELLINGFORD SOUTHREZ1989-0069M-226.85219,288BRENTSVILLWELLINGTON EQUITIESREZ1985-0057M-23.0625,003BRENTSVILLWELLINGTON GLENPLN2004-00105O(F)14.66148,500BRENTSVILL	VIRGINIA CRANE RENTAL, INC.	PLN2012-00153	M-1	2.76	22,542	BRENTSVILLE
WAWA-VA. TIRE & AUTO SUP AMENDMENT (SUP)PLN2013-00275B-12.6811,700BRENTSVILLWELLINGFORD INDUSTRIAL PARKREZ1984-0053M-12.5020,427BRENTSVILLWELLINGFORD INDUSTRIAL PARKPLN2004-00180M-18.4569,021BRENTSVILLWELLINGFORD SOUTHREZ1989-0069M-226.85219,288BRENTSVILLWELLINGTON EQUITIESREZ1985-0057M-23.0625,003BRENTSVILLWELLINGTON GLENPLN2004-00105O(F)14.66148,500BRENTSVILL	VIRGINIA GATEWAY PROMENADE HOTEL	PLN2014-00198	B-1	0.54	84,500	BRENTSVILLE
WELLINGFORD INDUSTRIAL PARK REZ1984-0053 M-1 2.50 20,427 BRENTSVILL WELLINGFORD INDUSTRIAL PARK PLN2004-00180 M-1 8.45 69,021 BRENTSVILL WELLINGFORD SOUTH REZ1989-0069 M-2 26.85 219,288 BRENTSVILL WELLINGTON EQUITIES REZ1985-0057 M-2 3.06 25,003 BRENTSVILL WELLINGTON GLEN PLN2004-00105 O(F) 14.66 148,500 BRENTSVILL	VIRGINIA MEADOWS	REZ1986-0004	M-2	19.15	156,396	BRENTSVILLE
WELLINGFORD INDUSTRIAL PARK PLN2004-00180 M-1 8.45 69,021 BRENTSVILL WELLINGFORD SOUTH REZ1989-0069 M-2 26.85 219,288 BRENTSVILL WELLINGTON EQUITIES REZ1985-0057 M-2 3.06 25,003 BRENTSVILL WELLINGTON GLEN PLN2004-00105 O(F) 14.66 148,500 BRENTSVILL	WAWA-VA. TIRE & AUTO SUP AMENDMENT (SUP)	PLN2013-00275	B-1	2.68	11,700	BRENTSVILLE
WELLINGFORD SOUTH REZ1989-0069 M-2 26.85 219,288 BRENTSVILLE WELLINGTON EQUITIES REZ1985-0057 M-2 3.06 25,003 BRENTSVILLE WELLINGTON GLEN PLN2004-00105 O(F) 14.66 148,500 BRENTSVILLE	WELLINGFORD INDUSTRIAL PARK	REZ1984-0053	M-1	2.50	20,427	BRENTSVILLE
WELLINGTON EQUITIES REZ1985-0057 M-2 3.06 25,003 BRENTSVILL WELLINGTON GLEN PLN2004-00105 O(F) 14.66 148,500 BRENTSVILL	WELLINGFORD INDUSTRIAL PARK	PLN2004-00180	M-1	8.45	69,021	BRENTSVILLE
WELLINGTON GLEN PLN2004-00105 O(F) 14.66 148,500 BRENTSVILLE	WELLINGFORD SOUTH	REZ1989-0069	M-2	26.85	219,288	BRENTSVILLE
	WELLINGTON EQUITIES	REZ1985-0057	M-2	3.06	25,003	BRENTSVILLE
WELLINGTON GLEN PLN2012-00105 PMD 99.96 1,045,600 BRENTSVILL	WELLINGTON GLEN	PLN2004-00105	O(F)	14.66	148,500	BRENTSVILLE
	WELLINGTON GLEN	PLN2012-00105	PMD	99.96	1,045,600	BRENTSVILLE

Case Name 1	Case Number	Zone	Remaining Acreage ²	Remaining Square Feet ³	District ⁴
WELLINGTON GLEN	PLN2004-00105	PMD	21.77	278,000	BRENTSVILLE
WELLINGTON PARK	PLN2009-00016	B-1	10.77	180,000	BRENTSVILLE
WELLINGTON SQUARE	REZ1988-0025	B-1	2.26	14,772	BRENTSVILLE
WELLINGTON STATION	REZ1989-0022	M-2	18.75	153,159	BRENTSVILLE
WENTWORTH GREEN AT VA GATEWAY	PLN2004-00385	PMR	24.08	236,006	BRENTSVILLE
WINDY KNOLL CENTER (SUP)	PLN2013-00111	A-1	10.22	1,020	BRENTSVILLE
WORSHAM	REZ1979-0021	M-2	20.20	165,011	BRENTSVILLE
YORKSHIRE PROFESSIONAL CENTER	REZ1990-0040	O(L)	1.72	16,200	BRENTSVILLE
YOUTH FOR TOMORROW/STADLER PROP	PLN2010-00397	B-1	39.04	255,122	BRENTSVILLE
AEC LIMITED - BOCS	REZ1958-0000	B-1	7.53	49,191	COLES
BERKSHIRE ASSOCIATES	REZ1958-0059	M-1	5.76	47,082	COLES
BREEDEN	REZ1958-0052	B-1	8.92	58,299	COLES
COLCHESTER BUSINESS PARK	PLN2009-00117	M/T	19.35	189,649	COLES
COLCHESTER CORPORATION	REZ1985-0052	M/T	2.19	21,489	COLES
CORRIDOR BUSINESS PARK	REZ1987-0069	M-2	53.27	435,063	COLES
DIBEX	REZ1989-0079	B-1	5.41	35,322	COLES
EVERGREEN TERRACE	PLN2000-00094	B-1	9.71	30,370	COLES
GARCIA OFFICE PARK	PLN2002-00204	O(L)	4.86	31,741	COLES
GAS-A-GOGO (SUP)	PLN2011-00287	B-1	0.59	4,000	COLES
GLEN-GERY CAPITAL LAND DEVELOPMENT	PLN2006-00848	M/T	16.39	160,633	COLES
GLEN-GERY CAPITAL LAND DEVELOPMENT	PLN2006-00848	M-2	98.61	805,395	COLES
GLEN-GERY GODWIN DRIVE PROPERTY	PLN2010-00141	M-1	151.13	1,234,383	COLES
GREAT OAK	REZ1987-0021	M-2	7.50	61,256	COLES
HOADLY - GRACE REFORMED PRESB CH (SUP)	PLN2012-00175	A-1	5.83	10,562	COLES
KELLER ROBINSON	PLN2000-00196	B-1	3.81	24,904	COLES
LAWSON	REZ1976-0027	B-1	0.19	1,267	COLES
STAPLES MILL	REZ1998-0018	B-2	2.94	14,422	COLES
VETERANS FARM CLUB (PWC Fairgrounds)	REZ1958-0048	B-1	48.07	314,110	COLES
VOGEL	REZ1987-0023	PBD	9.69	94,970	COLES
WILLIAMS	REZ1974-0030	B-1	6.91	45,142	COLES
WOODBRIDGE SEVENTH DAY ADVENTIST	PLN2008-00424	O(M)	6.40	60,000	COLES

Case Name 1	Case Number	Zone	Remaining Acreage ²	Remaining Square Feet ³	District ⁴
AMERICAN TRADE CENTER	REZ1990-0024	B-3	4.99	16,302	GAINESVILLE
AMERICAN TRADE CENTER	REZ1990-0024	M-2	2.05	16,780	GAINESVILLE
BALLS FORD BUSINESS PARK	PLN2006-00126	O(H)	7.67	125,211	GAINESVILLE
BALLSFORD	REZ1998-0019	PBD	40.69	398,803	GAINESVILLE
BATTLEFIELD BUSINESS PARK	REZ1998-0027	PBD	10.84	106,257	GAINESVILLE
BATTLEFIELD BUSINESS PARK	REZ1988-0030	PBD	5.44	53,271	GAINESVILLE
BETHLEHEM WOODS	PLN2004-00114	M-2	3.83	31,318	GAINESVILLE
BREEDEN	REZ1972-0011	B-1	1.46	9,564	GAINESVILLE
BULL RUN	REZ1985-0023	B-1	9.21	64,491	GAINESVILLE
BULL RUN MOUNTAINS CONSERVANCY (SUP)	PLN2013-00331	A-1	0.85	2,343	GAINESVILLE
CUSHING ROAD	PLN2014-00225	M/T	32.11	175,500	GAINESVILLE
ELITE SHOOTING SPORTS INDOOR RANGE (SUP)	PLN2014-00167	M-1	4.38	65,000	GAINESVILLE
FORT WARREN	REZ1967-0028	B-1	1.91	12,461	GAINESVILLE
GOSSOM	REZ1967-0013	B-1	1.00	6,535	GAINESVILLE
GREENHILL CROSSING	REZ1998-0002	B-1	1.68	10,977	GAINESVILLE
HAYMARKET CROSSING	PLN2008-00668	PBD	72.67	712,239	GAINESVILLE
HEATHCOTE DEVELOPMENT	PLN2012-00007	O(M)	2.81	40,000	GAINESVILLE
HERITAGE HUNT - SIMS PROPERTY	PLN2013-00259	PMD	12.63	700,000	GAINESVILLE
HERITAGE HUNT - SIMS PROPERTY LANDBAY 2	PLN2013-00258	PMD	10.22	90,000	GAINESVILLE
HERITAGE HUNT COMMERCIAL	PLN2003-00046	PBD	20.35	199,450	GAINESVILLE
HERITAGE HUNT COMMERCIAL - LB - C (SUP)	PLN2013-00274	PBD	7.07	100,000	GAINESVILLE
HERITAGE HUNT COMMERCIAL - LB - D	PLN2010-00456	PBD	2.14	19,308	GAINESVILLE
HOPPMANN	REZ1997-0009	M-2	12.87	105,136	GAINESVILLE
JOHN MARSHALL COMMONS	REZ1987-0051	B-1	12.82	83,762	GAINESVILLE
JOHN MARSHALL COMMONS	REZ1987-0051	M-2	12.51	102,172	GAINESVILLE
LATSIOS-HINNATT - BOCS	REZ1979-0039	M-2	20.70	169,067	GAINESVILLE
LIBBY	REZ1981-0015	M-1	49.82	405,996	GAINESVILLE
LILLYS - BOCS	REZ1979-0039	M-2	13.63	111,323	GAINESVILLE
LINCH GROUP	REZ1988-0076	O(L)	1.71	11,163	GAINESVILLE
LINDEN	REZ1987-0015	M-2	17.42	142,283	GAINESVILLE
LINDEN	REZ1987-0015	O(L)	9.29	60,701	GAINESVILLE

Case Name 1	Case Number	Zone	Remaining Acreage ²	Remaining Square Feet ³	District ⁴
MARKET CENTER AT HAYMARKET	PLN2008-00680	PMD	2.55	50,000	GAINESVILLE
MIDWOOD	PLN2003-00162	PBD	87.82	860,724	GAINESVILLE
MIDWOOD CENTER	PLN2003-00108	PBD	30.65	300,401	GAINESVILLE
MOUNT JACKSON	REZ1990-0068	B-1	1.12	7,384	GAINESVILLE
ORCHARD GLEN REZONING	PLN2007-00274	O(F)	0.87	26,983	GAINESVILLE
SHEETZ @ SUDLEY MANOR PLACE (SUP)	PLN2013-00243	B-1	3.07	6,489	GAINESVILLE
SIXTY SIX COMMERCE CENTER	PLN2003-00093	M-1	2.07	16,907	GAINESVILLE
SOMERSET	REZ1998-0002	B-1	3.70	24,189	GAINESVILLE
SOUTHVIEW	REZ1997-0004	B-1	100.97	1,132,560	GAINESVILLE
THE VILLAGE AT HEATHCOTE	PLN2004-00298	PBD	7.49	73,409	GAINESVILLE
VILLAGE PLACE	PLN2002-00139	PMD	41.80	650,200	GAINESVILLE
WESTMARKET	REZ1988-0081	B-1	32.77	214,118	GAINESVILLE
WHEELER	REZ1958-0043	B-1	18.08	118,135	GAINESVILLE
WHEELER SMITH WOOD SOLITE	REZ1969-0021	M-1	246.44	2,012,799	GAINESVILLE
AMERICAN FIRE EQUIPMENT	PLN2005-00298	M-1	3.94	50,000	NEABSCO
CENTREPOINTE	REZ1991-0016	PBD	17.26	169,182	NEABSCO
COUNTY CENTER	PLN2000-00132	PMD	5.11	83,472	NEABSCO
DALE CITY	REZ1969-0018	RPC	143.77	939,393	NEABSCO*
DUVALL	REZ1984-0021	B-1	1.34	8,756	NEABSCO
ELM FARM	REZ1972-0024	O(H)	20.97	342,492	NEABSCO
GARBER	REZ1973-0024	O(H)	25.04	409,019	NEABSCO
GILBERT	REZ1974-0033	O(L)	1.29	8,429	NEABSCO
HOLLIS	REZ1985-0004	O(L)	1.04	6,823	NEABSCO
HYLTON CHAPEL	REZ1994-0001	B-1	3.56	23,261	NEABSCO
LONG MCGLOTHLIN	REZ1987-0033	B-1	9.34	61,028	NEABSCO
MASSEY	REZ1983-0001	O(L)	3.30	21,540	NEABSCO
NEABSCO COMMON PROFFER AMENDMENT	PLN2009-00554	O(H)	11.30	396,780	NEABSCO
PRINCE WILLIAM TOWN CENTER ADDITION	PLN2001-00100	O(M)	3.17	44,000	NEABSCO
REDDING	REZ1973-0016	B-1	2.52	16,466	NEABSCO
RIDGEFIELD VILLAGE	REZ1999-0024	B-1	4.48	29,272	NEABSCO
THE WARTIME MUSEUM (Museum Area)	PLN2010-00379	RPC	93.70	100,000	NEABSCO

Case Name 1	Case Number	Zone	Remaining Acreage ²	Remaining Square Feet ³	District ⁴
TOWN CROSSING	REZ1989-0101	B-1	8.45	55,186	NEABSCO
UPTON FOREST	REZ1984-0024	M-2	3.35	27,385	NEABSCO
WALNUT GROVE	REZ1989-0074	B-1	22.02	143,879	NEABSCO
WILLIAMS	REZ1987-0008	O(L)	1.96	12,791	NEABSCO
ANDERSON	REZ1971-0009	M-2	33.51	273,677	OCCOQUAN
APPLE FEDERAL CREDIT UNION (SUP)	PLN2013-00144	B-1	1.67	3,800	OCCOQUAN
CATON'S CROSSING	PLN2009-00339	PMD	12.24	199,948	OCCOQUAN
CLARKE ELECTRICAL	REZ1990-0038	M-2	1.33	10,898	OCCOQUAN
DAVIS	REZ1973-0013	B-1	1.23	8,038	OCCOQUAN
DAVIS FORD HORNER LLC	REZ1997-0041	B-1	2.68	17,511	OCCOQUAN
ENGLISH OAKS II COMMERCE CENTER	PLN2007-00146	O(M)	9.86	96,629	OCCOQUAN
GARBER PROPERTY	PLN2000-00055	B-1	4.93	32,213	OCCOQUAN
GLEATON	REZ1976-0003	B-1	18.31	119,638	OCCOQUAN
GORDON	REZ1968-0025	M-1	28.94	246,067	OCCOQUAN
J. MANLEY GARBER	REZ1975-0016	B-1	1.18	7,710	OCCOQUAN
KAZOBIE LP	REZ1987-0053	B-1	3.53	23,079	OCCOQUAN
KINCHELOE	REZ1983-0009	B-1	1.92	12,545	OCCOQUAN
LAKE POINT OFFICE PARK	REZ1995-0014	B-1	19.97	130,468	OCCOQUAN
LONGPOINTE	PLN2014-00097	PMD	16.70	417,900	OCCOQUAN
LYNCH	REZ1998-0010	B-1	4.46	29,170	OCCOQUAN
OHS	REZ1985-0027	O(L)	0.35	2,272	OCCOQUAN
OLD BRIDGE ESTATES	REZ1987-0074	B-2	2.13	10,438	OCCOQUAN
PARK CENTER NORTH	REZ1990-0037	PBD	43.07	422,145	OCCOQUAN
POTOMAC INDUSTRIAL PARK	REZ1991-0033	B-1	3.02	19,733	OCCOQUAN
PRINCE WILLIAM COMMONS	PLN2000-00118	PBD	23.36	228,951	OCCOQUAN
RADNOR DEVELOPMENT	REZ1988-0013	PBD	25.77	252,589	OCCOQUAN
REIDS PROSPECT	PLN2000-00041	PMD	16.96	277,042	OCCOQUAN
RIVERSIDE	REZ1989-0076	B-1	1.54	10,034	OCCOQUAN
ROLLINGWOOD CENTER	PLN2004-00160	B-1	1.42	10,000	OCCOQUAN
SMOKETOWN STATION	REZ1991-0035	PBD	0.53	5,195	OCCOQUAN
STAYBRIDGE SUITES - TELEGRAPH ROAD	PLN2008-00328	B-1	2.62	17,105	OCCOQUAN

Case Name 1	Case Number	Zone	Remaining Acreage ²	Remaining Square Feet ³	District ⁴
TELEGRAPH ROAD ASSOCIATES	REZ1987-0077	B-1	9.74	63,641	OCCOQUAN
TELEGRAPH ROAD ASSOCIATES	REZ1987-0077	M-2	12.33	100,686	OCCOQUAN
TELEGRAPH ROAD HOTEL	PLN2007-00280	B-1	2.97	19,425	OCCOQUAN
THE GLEN	PLN2006-00525	B-1	2.97	19,406	OCCOQUAN
THE GLEN CHICK-FIL-A	PLN2014-00056	B-1	1.38	4,927	OCCOQUAN
THE OAKS III	PLN2010-00457	O(L)	2.77	32,500	OCCOQUAN
TRAVERS	REZ1982-0015	B-1	0.61	3,986	OCCOQUAN
TRAVERS	PLN2004-00119	M-2	8.94	72,997	OCCOQUAN
TRIBUTE AT THE GLEN	PLN2014-00013	B-1	2.97	120,000	OCCOQUAN
VALUE ENGINEERING	REZ1968-0016	B-1	1.38	9,017	OCCOQUAN
VANTAGE POINTE	PLN2011-00161	B-1	1.03	5,000	OCCOQUAN
WASHINGTON INDUSTRIAL PARK	REZ1985-0063	M-2	7.20	58,806	OCCOQUAN
WEST LAKE RIDGE CONVENIENCE CENTER	REZ1986-0063	B-1	2.66	17,369	OCCOQUAN
WOOD INTERSTATE	REZ1974-0007	B-1	1.49	9,739	OCCOQUAN
AJAY REALTY	PLN2001-00271	M-2	2.99	15,000	POTOMAC
ASHLAND	REZ1997-0034	B-1	21.40	139,828	POTOMAC
AWANA HOTEL (SUP)	PLN2011-00256	B-1	3.04	13,580	POTOMAC
BLACKWELL	REZ1995-0057	M-2	3.07	25,097	POTOMAC
CONSEJEROS DE JUDA MONTE DE SION (SUP)	PLN2010-00167	A-1	11.35	29,000	POTOMAC
FIRST MOUNT ZION BAPTIST CHURCH	PLN2013-00373	B-1	8.69	120,000	POTOMAC
HYLTON	REZ1971-0034	B-1	21.45	140,154	POTOMAC
JOHNSON WIMSATT (Southbridge Plaza)	REZ1967-0029	B-1	2.53	16,531	POTOMAC
KELLYS RIDGE DEVELOPMENT (EGG)	REZ1990-0080	B-1	4.57	29,860	POTOMAC
MANDERFIELD	REZ1958-0082	B-1	10.96	71,642	POTOMAC
PERS CONSTRUCTION	PLN2003-00051	M-2	2.87	23,478	POTOMAC
POTOMAC SHORES	PLN2012-00420	PMD	225.88	3,700,000	POTOMAC
PRINCE WILLIAM FIVE ASSOCIATES	REZ1975-0001	B-1	27.00	176,418	POTOMAC
PRINCETON WOODS PAD SITE 1	REZ1990-0080	B-1	1.31	8,560	POTOMAC
PRINCETON WOODS PAD SITE 2	REZ1966-0037	B-1	1.66	10,846	POTOMAC
QUANTICO GATEWAY	PLN2003-00288	B-1	3.83	25,025	POTOMAC
SMITAL CORPORATION	REZ1998-0030	B-1	1.35	8,829	POTOMAC

Case Name 1	Case Number	Zone	Remaining Acreage ²	Remaining Square Feet ³	District ⁴
SOUTH DUMFRIES - BOCS	REZ1958-0000	B-1	4.71	30,808	POTOMAC
THE CALVERT COMPANY	REZ1986-0062	B-1	8.25	53,900	POTOMAC
TOWNSEND	REZ1972-0030	B-1	8.90	58,153	POTOMAC
TOWNSEND	REZ1980-0003	M-2	54.37	444,055	POTOMAC
VAN BUREN INVESTMENTS	REZ1986-0014	PBD	34.69	339,997	POTOMAC
WICKLIFFE BUSINESS CENTER	REZ1989-0035	M-2	25.66	209,612	POTOMAC
WICKLIFFE VILLAGE	REZ1988-0009	M-2	58.50	477,766	POTOMAC
1120 HORNER RD	REZ1958-0000	B-1	1.32	10,781	WOODBRIDGE
BARRONS GRANT	REZ1995-0008	B-1	1.14	7,419	WOODBRIDGE
BB&T MARUMSCO PLAZA (SUP)	PLN2012-00130	B-1	0.92	4,600	WOODBRIDGE
BELMONT CENTER	REZ1999-0022	PMD	18.60	2,200,000	WOODBRIDGE
BRAXTON	REZ1968-0004	B-1	2.70	17,642	WOODBRIDGE
BURKE AND HERBERT BANK (SUP)	PLN2010-00118	B-1	0.81	2,412	WOODBRIDGE
COWLES NISSAN (SUP)	PLN2014-00120	B-1	1.87	15,991	WOODBRIDGE
DAWSON	REZ1980-0015	B-1	2.39	15,616	WOODBRIDGE
ELROD (Potomac Club, Park Square)	REZ1973-0025	B-1	38.56	251,951	WOODBRIDGE
FEATHERSTONE IND PARK	REZ1986-0017	M-1	9.88	80,695	WOODBRIDGE
HARVEST LIFE CHANGERS CHURCH (SUP)	PLN2010-00284	B-1	15.54	205,000	WOODBRIDGE
HEPNER	REZ1976-0025	O(L)	0.62	4,083	WOODBRIDGE
HESS	REZ1967-0034	B-1	17.51	114,410	WOODBRIDGE
I-95 INVESTORS	REZ1993-0011	B-1	1.20	7,860	WOODBRIDGE
JONES	REZ1973-0021	O(L)	2.90	18,944	WOODBRIDGE
KIRCHER	REZ1985-0041	B-1	18.36	119,937	WOODBRIDGE
KOONS	PLN2003-00065	B-1	4.40	28,740	WOODBRIDGE
LINDSAY AUTOMOBILE DEALERSHIP (SUP)	PLN2012-00139	B-1	1.79	38,230	WOODBRIDGE
MALLOY HYUNDAI (SUP)	PLN2006-00725	B-1	2.77	18,112	WOODBRIDGE
MARUMSCO PLAZA PAD SITES	REZ1958-0032	B-1	1.72	11,238	WOODBRIDGE
PATTERSON	REZ1989-0054	B-1	0.94	6,142	WOODBRIDGE
POTOMAC HOSPITAL	PLN2003-00299	O(H)	8.51	80,000	WOODBRIDGE
POTOMAC TOWN CENTER	PLN2011-00179	PMD	6.20	469,550	WOODBRIDGE
RIPPON CENTER	PLN2009-00022	PMR	0.82	47,000	WOODBRIDGE

Case Name 1	Case Number	Zone	Remaining Acreage ²	Remaining Square Feet ³	District ⁴
RIVER OAKS	REZ1991-0006	B-1	2.28	14,910	WOODBRIDGE
SCHAEFFER	REZ1971-0020	B-1	1.21	7,932	WOODBRIDGE
SOWER	REZ1972-0037	O(L)	2.01	12,989	WOODBRIDGE
WALTERS	REZ1972-0026	B-1	3.18	20,800	WOODBRIDGE
WILLS	REZ1958-0094	B-1	1.85	12,057	WOODBRIDGE
WOODBRIDGE CLAY AND BELL	REZ1958-0100	B-1	14.42	94,155	WOODBRIDGE
			total ⁶ ± 6,020	total ⁷ 57,287,426	

Notes:

- 1. Case Names ending in "-BOCS" are from the original 1958 BOCS rezonings or later BOCS initiated and approved rezonings. In these instances, the subdivision or project name is the Case Name. Cases with "(SUP)" at the end of the name are special use permits.
- 2. The remaining acreage was determined to be the land available to be developed or the entire zoned area dependent on the zoning case. In some instances, this acreage may reflect only a small amount of the original rezoning or special use permit case. The acreage indicated was calculated by using the County's GIS software.
- 3. The remaining building area was calculated by several different methods. Most zoning cases (primarily older) were calculated by using modified FAR values. These values were adjusted to reflect current trends in development. Other cases use the proffered or conditioned building area amounts, or specific proffered or conditioned FAR values.
- 4. Cases marked with an asterisk (*) overlap into an adjoining District. The District name indicated contained more of the project area in these instances.
- 5. Dale City RPC undeveloped land was calculated using the FAR of the B-1 zoning district. Dale City consists of multiple zoning cases to include portions of: REZ1968-0001, REZ1969-0018, REZ1975-0014, REZ1999-0017, and REZ1999-0039.
- 6. The total is not the absolute total acreage to be built upon for non-residential purposes. This total represents the total acreage listed in this report containing only major zoning and special use permit cases with structures yet to be built.
- 7. The total is not the absolute non-residential building area to be built for non-residential purposes. This total represents the square feet listed in this report containing only major zoning and special use permit cases with structures yet to be built.



Table 11

Rezonings and Special Use Permits Approved by the Board of County Supervisors for Non-Residential Development

Case Number	Case Name	Acreage	Zone	Total Sq Ft	Application Type	Approval Date	District
PLN2013-00331	BULL RUN MOUNTAINS CONSERVANCY	0.85	A-1	2,343	SUP	3/11/2014	Gainesville
PLN2014-00095	CASEY'S CORNER	2.41	B-1	15,747	REZ	7/15/2014	Brentsville
PLN2014-00120	COWLES NISSAN	1.87	B-1	15,991	SUP	11/18/2014	Woodbridge
PLN2014-00225	CUSHING ROAD	32.11	M/T	175,500	REZ	10/21/2014	Gainesville
PLN2014-00167	ELITE SHOOTING SPORTS INDOOR RANGE	4.38	M-1	65,000	SUP	4/15/2014	Gainesville
PLN2013-00373	FIRST MOUNT ZION BAPTIST CHURCH	8.69	B-1	120,000	REZ	8/5/2014	Potomac
PLN2014-00020	HERITAGE CROSSING	3.97	PMR	38,870	REZ	5/6/2014	Coles
PLN2014-00097	LONGPOINTE	16.50	PMD	417,900	REZ	12/16/2014	Occoquan
PLN2014-00096	SHEETZ-BALLS FORD ROAD	3.75	B-1	6,558	SUP	7/15/2014	Brentsville
PLN2014-00056	THE GLEN CHICK-FIL-A	1.38	B-1	4,927	REZ	7/15/2014	Occoquan
PLN2014-00013	TRIBUTE AT THE GLEN	2.97	B-1	120,000	REZ	2/11/2014	Occoquan
PLN2012-00153	VIRGINIA CRANE RENTAL, INC.	2.76	M-1	22,542	REZ	4/15/2014	Brentsville
	Tota	ls 81.64		1,005,378			

Column descriptions:

Case Number - This column indicates the case number attached to the planning case.

Case Name - This column indicates the current name attached to the planning case.

Acreage - This column indicates the amount of non-residential land area in acres.

Zone - This column indicates the zoning district of the zoned land.

Total Sq Ft - This column indicates the sum of gross floor area in the four categories.

Application Type - This column indicates the planning case type, i.e. rezoning (REZ), proffer amendment (PRA), or special use permit (SUP).

Approval Date - This column represents the date the case was approved by the Board.

District - This column indicates the Magisterial District containing the zoning or special use permit case. An "*" indicates the case is in more than one district.

1/1/2014 through 12/31/2014

Non-Residential Inventory Floor Area Ratio Trends

Table 12	LRLU classifications and FAR Values							
	Long-Range Land Use Designation	Allowable FAR	Average FAR (used for calculations)					
	CEC	0.5	0.2					
	CR	0.1	0.1					
	El	0.5	0.25					
	FEC	0.5	0.25					
	GC	0.4	0.2					
	NC	0.3	0.15					
	0	0.7	0.3					
	RCC	0.4	0.2					
	REC	1.3	0.5					
	UMU	per plan	0.3					
	VMU	per plan	0.18					

Table 13	Zoning Districts and FAR Values							
	Zoning District Designation	Allowable FAR	Average FAR (used for calculations)					
	B-1	0.4	0.2					
	B-2	0.3	0.15					
	B-3	0.1	0.1					
	M-1	0.5	0.25					
	M-2	0.5	0.25					
	M/T	0.75	0.3					
	O(F)	0.5	0.3					
	O(H)	1.25	0.5					
	O(L)	0.35	0.2					
	O(M)	0.65	0.3					
	PBD	0.5	0.3					
	PMD	0.75	0.5					
	PMR	0.3	0.3					
	RPC	0.3	0.3					

GIS Tables and Data

Table 14

Undeveloped Acres in the Development Area	
Land Use	Undeveloped
Classification	Acreage
CEC	393.9
CR	1.4
EI	55.4
ER	1,431.8
FEC	987.1
GC	70.9
NC	23.6
0	274.3
RCC	21.3
REC	895.8
SRH	117.8
SRL	845.5
SRM	91.9
SRR	3,148.5
URH	11.7
URM	5.6
	8,376.5

Undeveloped Area by Long-Range Land Use

The development potential of undeveloped A-1 lands within the development area (tables 3 and 4 – page 7) is calculated from the values in table 14. Some long-range land use classifications (CEC, RCC, and REC) are used in both residential and non-residential calculations as they offer a mix of potential development. A portion of the ER (798 acres) that falls within the SRR classified parcels was added to the SRR acreage during the calculation process to obtain the 3,947 acres on table 3 (page 7) as the density calculation may include the ER area of the project in this land use classification. The average FAR was used for calculations to determine mid-range or average totals.

Revitalization Areas by Long-Range Land Use

The development potential of underdeveloped lands within the revitalization areas (tables 5 and 6 – page 9) is calculated from the values in Table 15. Some long-range land use classifications (CEC, REC, UMU, and VMU) are used in both residential and non-residential calculations as they offer a mix of potential development. The average FAR was also used for calculations to determine midrange or average totals.

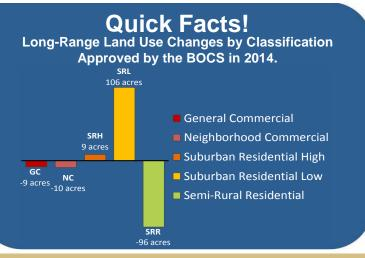


Table 15

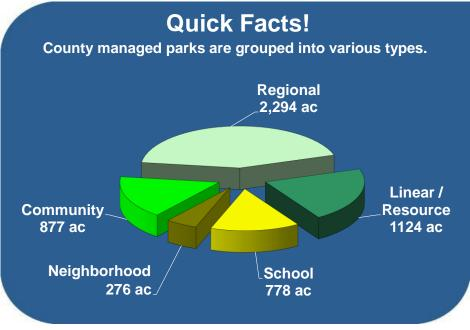
Undeveloped Acres in the Revitalization Areas	
Land Use	Undeveloped
Classification	Acreage
CEC	56.6
ER	159.0
GC	233.6
NC	30.8
0	30.8
REC	31.9
SRH	96.2
SRL	597.7
SRM	24.6
UMU	190.5
URH	5.4
URL	0.9
URM	43.6
VMU	58
	1,559.6

Park Land Inventory

Parks

Park land is distributed throughout all areas of the County. For calculations within this report, parks and open space lands are generally interpreted as developed land. New development often brings new park land through subdivision or proffers. Additionally, new park land is acquired, conservation easements are recorded, and historical and cultural resources are protected. The County goal, established in the *Parks, Open Space and Trails* chapter of the *Comprehensive Plan*, is to provide 70 acres of parkland per 1,000 people. This goal is further defined to contain 15 acres of County-owned park lands for every 1,000 people. The larger standard was created as a means of taking into account the large amount of federal and state park lands that are available in the County. The estimated total park land is 28,548 acres.

The County's GIS was used to calculate acreage totals from the parks layer. As of December 31, 2014, the total County managed park lands is 5,349 acres. The Department of Parks and Recreation manages 4,464 acres of which 329 acres of land are



leased. Additionally, the GIS indicates that the School Board controls approximately 778 acres of park lands and approximately 440 additional acres are maintained by Public Works as historic resources open to the public.

The estimated population for Prince William County on December 31, 2014 was 425,992. Thus, the County currently has 67 acres of park land per 1,000 people and 12.5 acres per 1,000 people of County-owned park land.

Park Type Descriptions

Neighborhood Park

This general classification of parks includes parks that serve neighborhoods and mixed-use centers in suburban and urban areas of the County. Neighborhood parks primarily offer a variety of active or passive recreation opportunities, or a combination of both, in close proximity to residences and employment centers. Areas designated for natural and/or cultural resource protection may also be included within these parks.

Community Park

This park classification includes parks that serve larger geographic areas of the County and provide a variety of indoor and outdoor recreation facilities and park experiences. Portions of these parks may be designated for natural and/or cultural resource protection.

Regional Park

This park classification includes larger parks that serve the County and provide a variety of larger-scale indoor or outdoor recreation facilities, or both, and facilities that are unique within the County. Areas designated for natural and/or cultural resource protection and management will be included within these parks.

Linear and Resource-Based Park

This classification includes parks that primarily preserve, protect, and interpret natural and/or cultural resources.

Leased Park

This classification primarily includes ball fields and golf courses leased by the County for public park use.

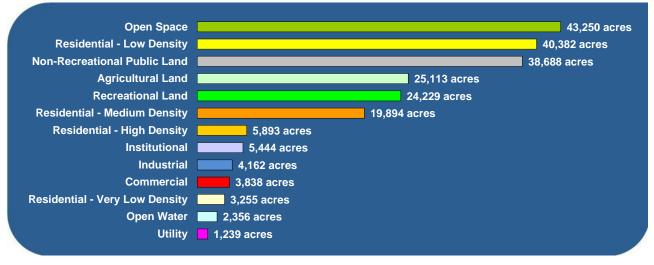
School-Community Use Park

This classification includes active and passive recreation areas of County schools. These lands are owned by the County School Board and are not counted toward the County's park total at this time although the Department of Parks & Recreation programs and maintains some of them. The overall land total is divided equally between park and open space acreage totals.

Current Land Use Analysis

Current Land Use

This is an analysis of the current land use conditions of the lands of Prince William County. Real Estate Assessment data was linked to each parcel to determine the current use or status. These categories were developed in conjunction with the Watershed Management Division of Public Works for watershed planning purposes.



Agricultural Land – Farming and livestock uses.

Commercial – Developed businesses, shopping areas, office clusters, restaurants, and hotels.

Industrial – Industrial parks, manufacturing facilities, warehousing, landfills, and quarries.

Institutional – Schools, churches, colleges, universities, cemeteries, police and fire stations, libraries, county buildings, and other public assembly facilities.

Non-Recreational Public Land – Lands owned by the state and federal government, Virginia Department of Transportation rights-ofway, and Marine Corps Base Quantico.

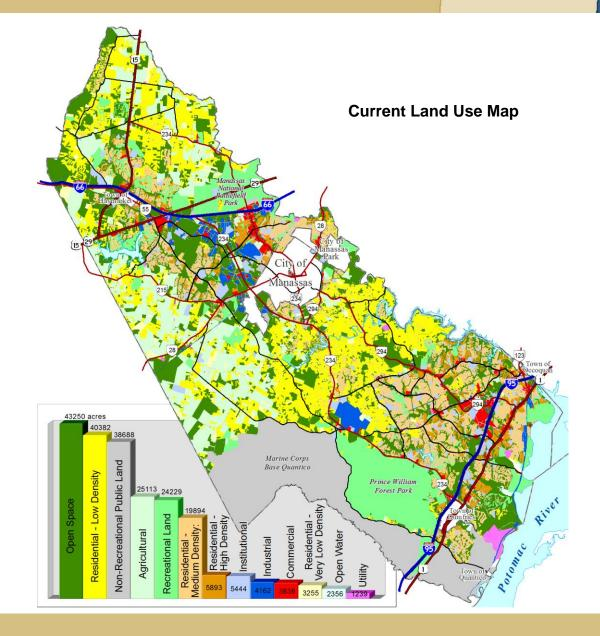
Open Space – Undeveloped land and protected open space areas, as well as residential and non-residential parcels not yet developed.

Open Water – Large bodies of water, primarily the Potomac and Occoquan Rivers.

Current Land Use Analysis

Recreational Land – Park lands owned by Prince William County, along with state and federal parks.
Residential-High Density – Developed residential lots of less than 6,000 square feet.
Residential-Low Density – Developed residential lots between 1 and 20 acres.
Residential-Medium Density – Developed residential lots between 6,000 square feet and 1 acre.
Residential-Very Low Density – Developed residential lots greater than 20 acres.
Utility – Power and pipeline rights-of-way, solid waste disposal facilities, and power plants.

Current Land Use Analysis Map



List of Abbreviations

A-1	Agricultural zoning district
A-1C	Agricultural Clustered zoning district
AE	Agricultural or Estate long-range land use classification
B-1	General Business zoning district
B-2	Neighborhood Business zoning district
B-3	Convenience Retail zoning district
BOCS	Board of County Supervisors
CEC	Community Employment Center long-range land use classification
CR	Convenience Retail long-range land use classification
DU	Dwelling units
EI	Industrial Employment long-range land use classification
ER	Environmental Resource long-range land use classification
FAR	Floor Area Ratio
FEC	Flexible-Use Employment Center long-range land use classification
GC	General Commercial long-range land use classification
GFA	Gross Floor Area
GIS	Geographic Information System
HOA	Homeowners Association
LRLU	Long-Range Land Use

M-1	Heavy Industrial zoning district
M-2	Light Industrial zoning district
M/T	Industrial/Transportation zoning district
МСВ	Marine Corps Base
MF	Multi-family dwelling
MTN	Mass Transit Node long-range land use classification
NC	Neighborhood Commercial long-range land use classification
0	Office long-range land use classification
O(F)	Office/Flex zoning district
O(H)	High-Rise Office zoning district
O(L)	Low-Rise Office zoning district
O(M)	Mid-Rise Office zoning district
PBD	Planned Business District zoning district
PL	Public Land long-range land use classification
PMD	Planned Mixed Use District zoning district
PMR	Planned Mixed Residential zoning district
PWC	Prince William County
R-2	Suburban Residential zoning district
R-2C	Suburban Residential Clustered zoning district

List of Abbreviations

R-4	Suburban Residential zoning district
R-4C	Suburban Residential Clustered zoning district
R-6	Suburban Residential zoning district
R-16	Suburban Residential High zoning district
R-30	Urban Residential zoning district
RCC	Regional Commercial Center long-range land use classification
REC	Regional Employment Center long-range land use classification
REZ	Rezoning
ROD	Redevelopment Overlay District
RPC	Residential Planned Community zoning district and long-range land use classification
SF	Single-family detached dwelling or Square Feet
Sq Ft	Square feet
SR-1	Semi-Rural Residential zoning district
SR-1C	Semi-Rural Residential Clustered zoning district
SR-3	Semi-Rural Residential zoning district
SR-3C	Semi-Rural Residential Clustered zoning district
SR-5	Semi-Rural Residential zoning district
SR-5C	Semi-Rural Residential Clustered zoning district
SRH	Suburban Residential High long-range land use classification

- SRL Suburban Residential Low long-range land use classification
- **SRM** Suburban Residential Medium long-range land use classification
- SRR Semi-Rural Residential long-range land use classification
- SUP Special Use Permit
- TH Townhouse dwelling
- **UMU** Urban Mixed-Use long-range land use classification
- URH Urban Residential High long-range land use classification
- URL Urban Residential Low long-range land use classification
- **URM** Urban Residential Medium long-range land use classification
- VMU Village Mixed-Use long-range land use classification
- **VDOT** Virginia Department of Transportation

Links and Additional Information

Previous versions of the "Build-Out Analysis" can be found at:

http://www.pwcgov.org/BuildOutAnalysis

The methodology used to calculate and create the data for the Build-Out Analysis can be found at:

http://www.pwcgov.org/Planning/Documents/BuildOut/BuildOutMethodology.pdf

Instructions explaining how to geographically find a zoning case on the County's GIS application called "County Mapper XM" can be found at:

http://www.pwcgov.org/Planning/Documents/BuildOut/CountyMapperXM.pdf

The County Mapper XM interactive GIS application can be accessed here:

http://www.pwcgov.org/CountyMapper

An interactive map of pending planning cases can be found at:

http://www.pwcgov.org/PendingCasesMap

The Planning Office can be contacted by email at Planning@pwcgov.org





