

As of December 31, 2018



# PRINCE WILLIAM COUNTY PLANNING OFFICE

5 County Complex Court, Suite 210 Prince William, Virginia 22192-9201 703-792-7615

www.pwcgov.org/planning

Rebecca Horner, AICP, CZA Director of Planning

June 18, 2018

### **Table of Contents**

Title	Page
Introduction	2
Component Areas	3
Executive Summary	
Component Analysis	7
Build-Out Analysis	
Undeveloped Area Analysis	
Residential Inventory Analysis	
Non-Residential Inventory Analysis	
Revitalization Areas Analysis	
Developed Area Analysis	
Rural Area Analysis	
Component Areas Map	
Residential Inventory	
Development Area Table	13
Rural Área Table	
Residential Rezonings Approved by the BOCS	22
Non-Residential Inventory	
Development Area Table	
Non-Residential Rezonings and Special Use Permits	
Approved by the BOCS	

Title	Page
Non-Residential Floor Area Ratio Trends.	37
GIS Tables and Data	
Parkland Inventory	
Current Land Use Analysis	
Current Land Use Map	
List of Abbreviations	
Links and Additional Information	46

A build-out analysis shows the maximum planned future development within a locality. Such an analysis does not show the ideal or preferred conditions but provides an assessment of the current zoning districts, long-range land use of undeveloped lots, and potential redevelopment areas. The resulting charts, numeric data, and graphics depict how Prince William County is changing.

The County's geographic information system (GIS) has been used to create layers and tables to monitor different types of development within the County at a parcel or project level. Using GIS, the Planning Office can track areas that are developed, developing, or undevelopable such as conserved or protected lands, publicly owned lands, parks, cultural resources, etc. These layers are compared to determine remaining and future growth capacity.

This build-out analysis is prepared annually by the Planning Office. Each update is based on occupancy permits, rezonings, special-use permits, and comprehensive plan amendments that have been issued or approved during the

**Quick Facts!** For purposes of the build-out analysis the County is divided into component areas. **Rural Residential MCB Quantico** Inventory 10.4% 3.4% **Developed Area** 37.3% **Rural Developed/ Preserved Area** Revitalization 27.7% Areas 0.6% Rural Undeveloped Non-Residential Undeveloped Area Residential Inventory 12.2% Area Inventory 2.6% 3.4% 2.3%

year. The data provided in this report show the quantity of residential units built and an approximation of units yet to be built, commonly referred to as the "pipeline". Non-residential development is similarly analyzed based on building floor area. This report also includes estimates of residential and non-residential capacity in revitalization areas. The existing density or intensity in these areas is less than currently allowed.

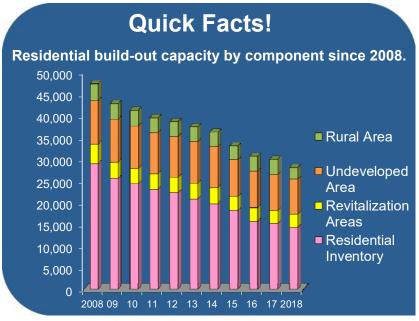
Supplemental sections provide information regarding parks and existing land use. Parkland acreage generally increases each year as new land is acquired. Also included is a listing and map of current land uses in the County by category.

### **Component Areas**

The primary component areas of the Build-Out Analysis are the developed area, undeveloped area, residential inventory, non-residential inventory, revitalization areas, and the rural area. These areas do not include cities, towns, or large water bodies within the County. The Component Areas Map (page 12) provides a graphic of these areas within the County. The geographic sizes and locations of these areas change as land development projects evolve. As land changes from being undeveloped to zoned and finally developed, it moves through these categories. Some older developed areas of the County are planned for redevelopment.

#### **Developed Area**

The developed area contains both residential and non-residential projects that have reached completion with no additional land area available for development. Public facilities, religious institutions, cemeteries, and other similar features that may or may not be fully developed are assumed to be built to their full potential in this area.



#### **Undeveloped Area**

The undeveloped area is A-1 zoned land that is not in the rural area and has not been developed. Some larger tracts of undeveloped R-4 and B-1 zoned lands designated in 1958 when zoning was established in the County and currently planned for a different use were also added. This analysis assumes that these areas will be rezoned to a higher intensity use in accordance with the *Comprehensive Plan*. For calculating potential development, the *Comprehensive Plan*'s long-range land use designation was used. These designations offer a high and low range for residential development and a high and average range for non-residential development. An approximate mid-range was used for residential calculations and the average was used for non-residential calculations.

#### **Development Area Residential and Non-Residential Inventories**

These areas contain projects that have rezoning approval by the Board of County Supervisors. The projects can be in any phase of development. Some projects may be in the middle of the construction process, some may just contain a pad site that is undeveloped, while others may be a project in which no development has started. Tables 7 and 10 give a breakdown by individual project in these areas.

#### **Revitalization Areas**

The revitalization areas are focused on three areas within the County identified for redevelopment. Woodbridge, Triangle, and Yorkshire are older commercial corridors that are not utilized to their full potential in their current zoning district or their long-range land use classification. Some larger tracts of undeveloped R-4 and B-1 zoned lands designated in 1958 when zoning was established in the County and currently planned for a different use were also added. This analysis assumes that these areas will be rezoned to a higher intensity use in accordance with the *Comprehensive Plan*. For calculating potential development, the *Comprehensive Plan's* long-range land use classification was used. These classifications offer a high and low range for residential development and a high and average range for non-residential development. An approximate mid-range was used for residential calculations and an averaged floor area ratio (FAR) was used for non-residential calculations.

In the Woodbridge area, VDOT is implementing the Route 1 widening project resulting in right-of-way acquisitions that potentially leave remnant parcels for future redevelopment. This, in some instances, provides a newly cleared lot that may receive more appropriately denser development when redeveloped. In turn, this continues to shift some of the potential build-out numbers in their prospective long-range land use categories. Additionally, some areas identified as redevelopable have been removed from this analysis when property owners have substantially renovated or redeveloped their property.

#### **Rural Developed or Preserved Area**

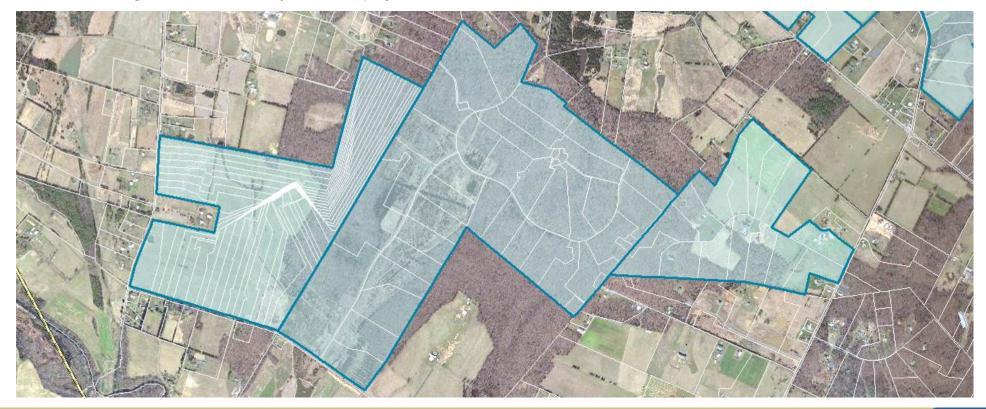
The rural area encompasses more than 50 percent of the County. This area contains large lot residential land tracts, parks, agricultural and forestal land, along with numerous small businesses. Manassas National Battlefield Park and Prince William Forest Park are in this area. These parks are included in the total acreage but not used for calculations as no development will occur in these areas. Marine Corps Base Quantico is also in the rural area, which includes large-scale residential and non-residential uses, but is not included in the report as it is not subject to County zoning. The base compromises approximately 22,763 acres representing 19 percent of the rural area or 10 percent of the County total. The current long-range land use and A-1 zoning district of the rural area allows only potential residential calculations based on lot size. Non-residential uses are allowed within the rural area, but there is no process by which to determine future growth potential.

#### **Rural Undeveloped Area**

This area contains buildable lots less than 20 acres with no residential dwelling. It also contains larger parcels that may or may not contain a residential dwelling and calculates how many additional lots could be created through 10-acre subdivision. It does not account for family subdivisions which typically create smaller legal lots.

#### **Rural Area Residential Inventory**

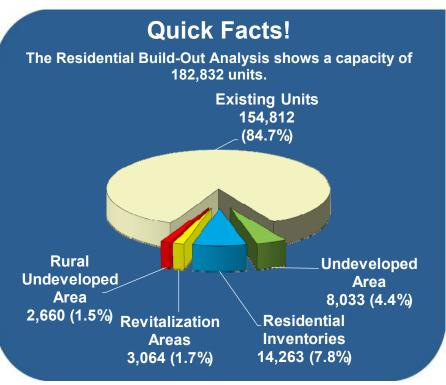
This area contains projects that have rezoning approval by the Board of County Supervisors and numerous by-right subdivisions that have been filed and accepted. These projects can be in any phase of development. Some projects may simply have a subdivision plan filed, others could be in the middle of the construction process. The remainder may be approved projects where no development has started. Table 8 gives a breakdown by individual project of this area.



### **Executive Summary**

The Build-Out Analysis shows that Prince William County has capacity for 28,020 additional residential dwelling units as shown in Table 1 (page 7). Adding this to the 154,812 units that existed as of December 2018 brings the residential build-out to 182,832 units. There is also a potential for 78.1 million non-residential square feet of gross floor area to be built. Adding this to the 91.3 million square feet of gross floor area already built brings the total to 169.4 million non-residential square feet, as shown in Table 2 (page 7). The information generated for the Build-Out Analysis helps to provide the data and methodology used by staff to arrive at these conclusions.





### **Component Analysis**

Table 1 Residential Component Analysis							
Component # of Housing Units Comment							
Undeveloped Area	8,033	Approximate mid-point from table 3 – page 8					
Development Area Residential Inventory	13,524	Table 7 – pages 13 – 18					
Rural Area Residential Inventory	739	Table 8 – pages 19 and 21					
Revitalization Areas	3,064	Approximate mid-point from table 5 – page 10					
Rural Undeveloped Area	2,660	Rural Area Analysis page 11					
Subtotal Units to be Built	28,020						
Existing Units 2018	154,812	PWC Demographic Data					
Total	182,832						

Table 2 Non-Residential Component Analysis							
Component	Gross Floor Area (Sq Ft in millions)	Comment					
Undeveloped Area	20.2	Potential from table 4 – page 8					
Non-Residential Inventory	55.8	Table 10 – pages 23 – 34					
Revitalization Areas	2.1	Potential from table 6 – page 10, minus existing					
Potential Gross Floor Area	78.1	Subtotal					
Existing Gross Floor Area in the Development Area	88.4	Real Estate Assessments Data					
Existing Gross Floor Area in the Rural Area	2.9	Real Estate Assessments Data					
Existing Gross Floor Area 2018	91.3	Real Estate Assessments Data					
Total	169.4						

#### **Undeveloped Area Analysis**

An analysis of the approximately 7,383 acres (table 14 – page 38) of undeveloped land within the development area shows that 8,033 additional residential units could be built if this land was zoned consistently with the *Comprehensive Plan*, using the mid-point density range (table 3). This area also holds the potential for 20.2 million square feet of non-residential gross floor area (table 4). In addition to potential growth, this area currently contains 364 existing residential units and 14,062 non-residential square feet of gross floor area.

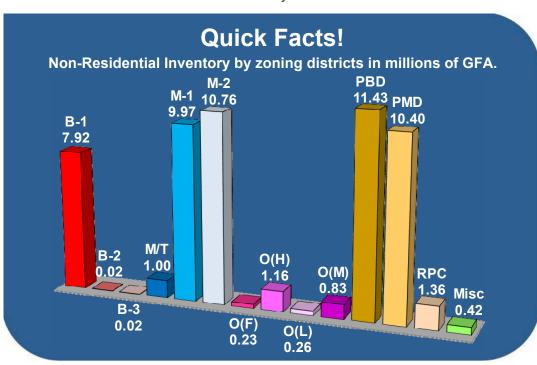
Table 3 Residential Development Area Undeveloped A-1 Zoned Acreage Analysis						
Resident	tial Housing Uni	ts available for each L	and Use Class	ification as of 1	2/31/2018	
Land Use Undeveloped Classification A-1 Acreage Density Density Potential Total Units (Minimum) Potential Total Units (Maximum) Potential Total Units (Minimum) Potential Total Units (Midpoint)						
CEC	337	6 - 12 DU/acre	379	758	569	
RCC	19	16 - 30 DU/acre	57	106	82	
REC	745	16 - 30 DU/acre 2,235		4,190	3,213	
SRH	91	10 -16 DU/acre	682	1,092	887	
SRL	739	1 - 4 DU/acre	554	2,217	1,386	
SRM	92	4 - 6 DU/acre	276	414	345	
SRR*	3,716	2.5 DU/acre	1,263	1,263	1,263	
URH	12	20 - 30 DU/acre	180	270	225	
URM	6	8 - 20 DU/acre	36	90	63	
	5,757		5,662	10,400	8,033	

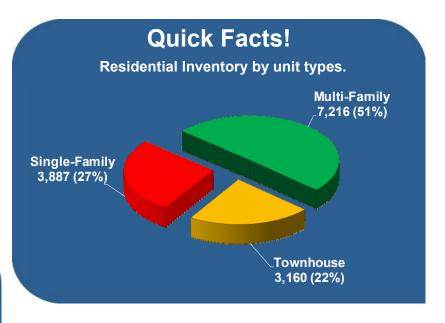
Table Legend Notes:
*SRR also includes 793 acres of ER that is in the SRR parcels
<sup>1</sup> See List of Abbreviations (page 44) and the Comprehensive Plan's Long-Range Land Use chapter for explanation of land uses.
<sup>2</sup> See table 12 – page 37

Table 4 Non-Residential Development Area Undeveloped A-1 Zoned						
Acreage Analysis						
Non-Residentia	Non-Residential Gross Floor Area available for each Land Use Classification as of 12/31/2018					
Land Use Classification <sup>1</sup>	Undeveloped A-1 Acreage	Estimated Floor Area Ratio <sup>2</sup> Average - Maximum	Average Gross Floor Area (Sq Ft)	Maximum Gross Floor Area (Sq Ft)		
CEC	337	0.2 - 0.5	1,651,469	4,128,671		
El	52	0.25 - 0.5	424,711	849,420		
FEC	770	0.25 - 0.5	6,288,975	12,577,950		
GC	68	0.2 - 0.4	444,312	888,624		
NC	19	0.15 - 0.3	93,110	186,219		
0	208	0.3 - 0.7	2,038,608	4,756,752		
RCC	19	0.2 - 0.4	93,110	186,219		
REC	745	0.5 – 1.3	9,127,181	23,730,671		
	2,218		20,161,476	47,304,526		

#### **Residential Inventory Analysis**

An analysis of the approximately 12,411 remaining acres of land already zoned for residential or mixed-use development, but partially developed or undeveloped within the development and rural areas, shows that there are approximately 14,263 residential units yet to be built (tables 7 and 8 – pages 13 through 21). Additionally, a data column has been added to these tables to indicate active zoning cases. These are cases where some type of development is currently occurring. While residential inventory land is removed when projects are completed, rezonings and proffer amendments added 32 additional acres and 152 new residential units to the total in 2018 (table 9 – page 22). The rural area also had additional new subdivisions added to the inventory.





#### **Non-Residential Inventory Analysis**

An analysis of the approximately 5,763 acres of land in the development and rural areas already zoned for non-residential or mixed-use development, but undeveloped or partially developed, shows that there is at least 55.8 million square feet of gross floor area of non-residential development zoned and unbuilt (table 10 – page 23 through 34). Rezonings and special use permits added 153 acres and 1,756,990 square feet gross floor area to the total in 2018. (table 11 – page 35 and 36).

#### **Revitalization Areas Analysis**

This is an analysis of 1,349 acres (table 15 page 38) of land in the development area that is zoned non-agricultural but has redevelopment potential for residential, nonresidential, and public uses. This area also contains 151 acres designated ER1. The three revitalization areas currently contain 1,741 existing housing units. Using the current long-range land use classification of each area taking into account the existing 1,741 housing units, these areas could yield an additional 3,064 housing units (table 5). This area also has the potential for an additional 2.110.647 square feet of nonresidential development (table 6). Currently this area contains 992,474 square feet of non-residential gross floor area to be developed.

Table I	Legend	Notes:
---------	--------	--------

<sup>1</sup> See List of Abbreviations (page 44) and the *Comprehensive Plan's* Long-Range Land Use chapter for explanation of land uses.

Table 5	Table 5 Residential Revitalization Areas Acreage Analysis						
Resident	Residential Housing Units available for each Land Use Classification as of 12/31/2018						
Land Use Classification <sup>1</sup>	Revitalization Acreage	Density	Potential Total Units (Minimum)	Potential Total Units (Maximum)	Potential Total Units (Midpoint)		
CEC	50	6 - 12 DU/acre	56	114	85		
REC	27	16 - 30 DU/acre	81	151	116		
SRH	93	10 - 16 DU/acre	697	1,116	907		
SRL	587	1 - 4 DU/acre	440	1,761	1,101		
SRM	17	4 - 6 DU/acre	51	76	63		
UMU	145	30 - 60 DU/acre	1,076	2,153	1,615		
URH	6	20 - 30 DU/acre	90	135	113		
URL	1	4 - 8 DU/acre	3	6	4		
URM	44	8 - 20 DU/acre	264	660	462		
VMU	49	7 - 30 DU/acre	139	596	339		
		Existing units	-1,741	-1,741	-1,741		
	1,019		1,156	5,027	3,064		

Table 6 Non-residential Revitalization Areas Acreage Analysis							
Non-Residentia	Non-Residential Gross Floor Area available for each Land Use Classification as of 12/31/2018						
Land Use Classification <sup>1</sup>	Aroa Patio 4   Groce Floor Aroa   Groce Floor						
CEC	50	0.2 - 0.5	245,025	612,563			
GC	148	0.2 - 0.4	967,032	1,934,064			
NC	15	0.15 – 0.3	73,508	147,015			
0	16	0.3 - 0.7	156,816	365,904			
REC	27	0.5 – 1.3	330,784	860,038			
UMU	145	0.3 - 0.6	937,956	1,875,911			
VMU	49	8,000 sq ft per acre (.18)	392,000	392,000			
		Existing gross floor area	-992,474	-992,474			
	450		2,110,647	5,195,021			

<sup>&</sup>lt;sup>2</sup> See table 12 – page 37

### **Developed Area Analysis**

This is an analysis consisting of approximately 81,285 acres of land in the development area that is developed with residential and non-residential uses referred to as the developed area. Generally, each year the calculated size of the developed area increases as land develops unless previously developed land becomes undeveloped. Public facilities, road right-or-ways, religious institutions, public and private permanent open space areas, protected HOA lands, and large established businesses were considered as developed land when reviewing this area and included in the totals. As of December 2018, 87.8 million non-residential square feet of gross floor area has been built in this area along with 138,133 residential units. The developed area does not include the undeveloped, revitalization, residential inventory, non-residential inventory, or rural areas.

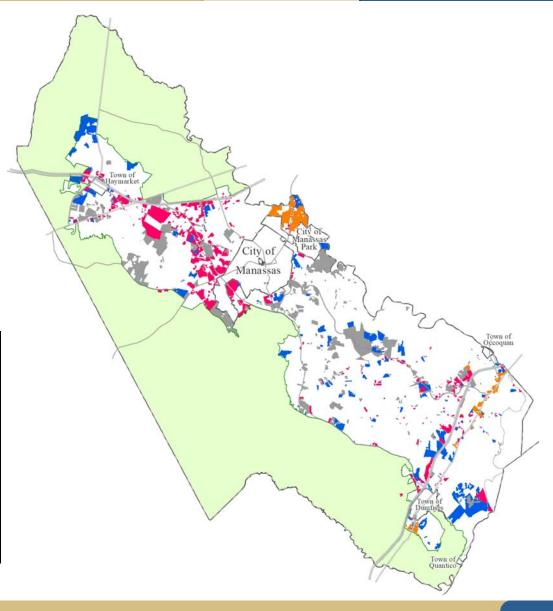
### **Rural Area Analysis**

The rural developed or preserved area contains lands that have already been developed or protected. This area contains approximately 60,311 acres of land. The entire rural area contains 117,047 acres which is approximately 54 percent of the land area in Prince William County, of which approximately 22,763 acres are in Marine Corps Base Quantico. The rural area analysis does not include any residential units that might be built on Marine Corps Base Quantico. Public facilities, religious institutions, public and private permanent open space were not considered for further development. Large established businesses with substantial infrastructure investment were considered as developed land when calculating residential units. The rural undeveloped area is an analysis consisting of approximately 26,585 acres that are undeveloped or underdeveloped. This area shows that approximately 2,660 more residential units could be built in this area through 10-acre subdivision or development of vacant lots not in existing subdivisions. The rural area does contain residentially rezoned and subdivided lands that are tracked separately in the rural area residential inventory section of this report (table 8 – page 19). An increased trend of recorded residential subdivision plats on farms and other agricultural businesses not previously in the rural housing calculation, have been moved into the rural area residential inventory section of this report by their subdivision name. Occupancy permits indicate that, within the rural area, 87 residential units were built in 2018.

Privately owned parcels 20 acres or larger were found to have the potential for 1,799 more housing units. There are also 861 undeveloped lots available that are less than 20 acres. The rural area currently contains 7,827 existing residential units. The rural area also contains 2.9 million non-residential square feet of gross floor area. This does not include any facilities or residential units on Marine Corps Base Quantico whose 22,763 acres were included in the total land area. The Manassas National Battlefield Park and Prince William Forest Park are among some of the other large features in this area that continue to acquire rural lands, removing them as potential residential uses.

**Component Areas Map** 

Component	Acres
Developed Area	81,285
Undeveloped Area	7,383
Residential Inventory	5,023
Rural Area	117,047
Non-Residential Inventory	5,763
Revitalization Areas	1,349





# Inventory of Units in Residential Rezonings Remaining to be Built as of December 31, 2018

#### Column descriptions:

**Case Name** - This column indicates the current name attached to the zoning case. A marketing or subdivision name was shown on some cases in parentheses. **Case Number** - This column indicates the case number attached to the zoning case.

**Zone** - This column indicates the zoning district of the zoned land. Text of "AR" indicates the zoning district is Age-Restricted.

**Type** - This column indicates the unit type counted in the inventory, either single-family detached (SF), single-family attached (i.e., townhouse) (TH), or multi-family attached (MF). An "M" indicates that the mix of units has been estimated because the proffers allow the developer flexibility of unit type.

Approved - This column indicates the maximum number of units permitted by proffers where applicable. In cases without proffers or where the proffers did not specify the maximum, a maximum theoretical yield was calculated based on the zoning district and acreage. An "@" indicates a calculated unit total. An "!" indicates the actual number of approved units has been reduced to match the subdivision plat or remaining area and may no longer give the entire rezoning quantity.

**Built** - This column reflects the number of completed units based on assigned premise addresses that have been issued a certificate of occupancy.

Active - This column indicates cases that have some type of development occurring at the time of this report.

Remaining - This column indicates the difference of Approved and Built and indicates the number of units yet to be built for that rezoning case or portion of.

**District** - This column indicates the Magisterial District containing the Zoning Case. An "\*" indicates the zoning case is in more than one district.

For additional symbol explanation, refer to the notes at the end of the table.

Table 7

Case Name 1	Case Number	Zone <sup>2</sup>	Туре	Approved	4	Built <sup>5</sup>	Active	Remaining	District 6
AVENDALE	PLN2006-00781	PMR	SF	295	¶	230	Yes	65	BRENTSVILLE
BREDA & MCDERMOTT PROPERTIES	PLN2006-00683	PMR	SF	38	¶	36	Yes	2	BRENTSVILLE
DEVLIN GROVE	PLN2014-00194	R-4	SF	4	¶	0		4	BRENTSVILLE
HAYMARKET LANDING	PLN2006-00517	R-4C	SF	60	¶	0		60	BRENTSVILLE
HUNTER AT HAYMARKET	PLN2010-00182	R-4	SF	25	¶	0		25	BRENTSVILLE
JENNELL ESTATES	PLN2006-00893	PMR	SF	65	¶	17	Yes	48	BRENTSVILLE
MADISON SQUARE	PLN2008-00325	PMD	SF	25	¶	0		25	BRENTSVILLE
TURTLE POINT AT LAKE MANASSAS	PLN2014-00362	RPC	TH	70	¶	28	Yes	42	BRENTSVILLE

Case Name 1	Case Number	Zone <sup>2</sup>	Type <sup>3</sup>	Approved	4	Built 5	Active	Remaining	District 6
UNIVERSITY OF VIRGINIA PROPERTY	PLN2003-00373	SR-1C	SF	150	¶	0		150	BRENTSVILLE
UNIVERSITY VILLAGE	PLN2003-00250	PMD	MF	336	¶	0	Yes	336	BRENTSVILLE
WELLINGTON GLEN	PLN2012-00105	PMD	MF	624	¶	448	Yes	176	BRENTSVILLE
YOUTH FOR TOMORROW	REZ1996-0035	R-4	SF	120	П	0		120	BRENTSVILLE
ABC 123 ACADEMY	PLN2006-00483	SR-1	SF	2	¶	0		2	COLES
BREN MILL	REZ1987-0047	SR-1	SF	65	¶	52		13	COLES
BYRNE & DE GASTYNE PROPERTIES	PLN2006-00160	R-4	SF	12	¶	0		12	COLES
CARTER'S GROVE	REZ2016-00006	SR-1C	SF	33	¶	0	Yes	33	COLES
CAYDEN RIDGE	PLN2014-00231	PMR	SF	149	¶	50	Yes	99	COLES
CHARLES A. YOUNG	PLN2005-00223	SR-1	SF	3	¶	1		2	COLES
CLASSIC RIDGE	PLN2003-00424	SR-1	SF	20	¶	18	Yes	2	COLES
CLASSIC WOODS	PLN2001-00172	SR-5	SF	6	¶	4		2	COLES
CORNWELL	REZ1988-0029	SR-1	SF	6	¶	0		6	COLES
CRISP	REZ1998-0003	SR-1	SF	5	¶	0		5	COLES
GRANT AVENUE ASSEMBLAGE	REZ2016-00003	PMR	SF	84	¶	19	Yes	65	COLES
IMMANUEL ANGLICAN CHURCH	REZ2015-20001	SR-1	SF	2	!¶	1		1	COLES
LIGHTHORSE LEE FARM	REZ1988-0079	SR-1	SF	2	¶	1		1	COLES
MALEK ESTATES - BOCS	REZ1958-0000	A-1	SF	6	!	1	Yes	5	COLES
MALLARD'S OVERLOOK NORTH	PLN2014-00312	SR-1C	SF	29	¶	0	Yes	29	COLES
NEW DOMINION SQUARE AMENDMENT	REZ2016-00002	PMR	TH	376	¶	207	Yes	169	COLES
OLD DOMINION HUNT (Penny Packer Square)	REZ1987-0042	R-4	SF	31	!¶	30	Yes	1	COLES
ORCHARD BRIDGE	REZ1985-0003	R-16	MF	1,260		338	Yes	922	COLES
PINEVIEW HILLS	REZ1991-0034	SR-1	SF	9	¶	0		9	COLES
PLANTATION LANE (SUP)	SUP2018-00008	R-4	SF	1	¶	0	Yes	1	COLES
PRICE EAGLE (Orchard Bridge)	REZ1986-0018	R-16	MF	20		0	Yes	20	COLES
RESERVE AT CANNON BRANCH	PLN2013-00372	R-4C	SF	26	¶	0		26	COLES
RICHMOND STATION	PLN2014-00316	PMR	MF	54	¶	0		54	COLES
RICHMOND STATION	PLN2014-00316	PMR	TH	104	¶	0		104	COLES
ROSEBERRY II	REZ2015-20004	R-4	SF	7	¶	0	Yes	7	COLES

Case Name 1	Case Number	Zone <sup>2</sup>	<b>Type</b> <sup>3</sup>	Approve	d 4	Built 5	Active	Remaining	District <sup>6</sup>
SPRIGGS WOOD	PLN2004-00238	R-4	SF	11	¶	1		10	COLES
SPRING HILL FARMS	PLN2003-00045	R-4	SF	6	¶	4	Yes	2	COLES
TOKEN VALLEY (Sorensen)	PLN2005-00301	SR-1	SF	12	¶	11	Yes	1	COLES
TOKEN VALLEY PROPERTY	PLN2003-00109	SR-1	SF	4	¶	0		4	COLES
VANDELINDE PROPERTY	PLN2006-00269	SR-1	SF	5	¶	1		4	COLES
WELDEN	PLN2008-00064	SR-1C	SF	62	¶	1		61	COLES
WILSON PROPERTY	PLN2006-00752	SR-1	SF	6	¶	0		6	COLES
WILSONS CORNER	REZ2016-00001	R-4	SF	3	¶	0		3	COLES
WOLF RUN RESIDENTIAL	PLN2012-00021	R-4	SF	11	¶	0		11	COLES
BLACKBURN	PLN2014-00040	PMD	TH	78	¶	0	Yes	78	GAINESVILLE
BLACKBURN	PLN2014-00040	PMR	SF	160	¶	0	Yes	160	GAINESVILLE
BLACKBURN	PLN2014-00040	PMR	TH	177	¶	0	Yes	177	GAINESVILLE
CARTER'S MILL	PLN2014-00190	PMR AR	SF	300	!¶	0	Yes	300	GAINESVILLE
CARTER'S MILL	PLN2014-00190	PMR AR	TH	190	!¶	0	Yes	190	GAINESVILLE
DOMINION VALLEY	PLN2005-00197	RPC	SF	2,369	!¶	2,269	Yes	100	GAINESVILLE
HAYMARKET CROSSING	REZ2015-20010	R-16	MF	216	¶	82	Yes	134	GAINESVILLE
HERITAGE HUNT - SIMS PROPERTY LANDBAY 3/4	PLN2013-00259	PMD	TH	70	!¶	65	Yes	5	GAINESVILLE
JOHN MARSHALL COMMONS	PLN2013-00115	V AR	TH	50	¶	0	Yes	50	GAINESVILLE
JOHN MARSHALL COMMONS	PLN2013-00115	V	TH	94	¶	0	Yes	94	GAINESVILLE
REGENCY AT CATHARPIN CREEK	PLN2013-00080	PMR AR	SF	208	¶	90	Yes	118	GAINESVILLE
STOKES COMMONS	PLN2006-00765	R-16	TH	18	¶	0		18	GAINESVILLE
VILLAGE PLACE	PLN2002-00139	PMD	MF M	167	¶	0		167	GAINESVILLE
APOLLO ENTERPRISES, LLC	REZ2016-00018	R-6	TH	100	¶	0	Yes	100	NEABSCO
AURORA	PLN2004-00332	R-4	SF	4	¶	0		4	NEABSCO
DALE CITY (Brightwood Forest P3)	REZ1968-0001	RPC	TH	428	@	0	Yes	428	NEABSCO
DALE CITY (Brightwood Forest P5)	REZ1979-0022	RPC	TH	10	!	0	Yes	10	NEABSCO
DALE CITY (Darbydale Apts)	REZ1970-0026	R-16	MF	163	@	0	Yes	163	NEABSCO
DALE CITY (Darbydale Townhouses)	REZ1974-0017	R-6	TH	30	@	0	Yes	30	NEABSCO
DALE CITY (Princedale)	PLN2010-00379	RPC	MF	199		0		199	NEABSCO

Case Name 1	Case Number	Zone <sup>2</sup>	Туре	Approve	d <sup>4</sup>	Built 5	Active	Remaining	District 6
DALE CITY (T-14)	PLN2014-00293	RPC AR	MF	378		0	Yes	378	NEABSCO
HOADLY MANOR ESTATES	PLN2012-00306	R-4	SF	39	¶	31	Yes	8	NEABSCO
HYLTON ENTERPRISES	REZ1988-0026	R-4	SF	82	¶	50	Yes	32	NEABSCO
LAROCHE/GERMAN PROPERTIES	PLN2011-00059	R-4	SF	17	¶	12	Yes	5	NEABSCO
NEABSCO COMMON PROFFER AMENDMENT	PLN2009-00554	O(H)	MF	360	¶	186	Yes	174	NEABSCO
PHELPS	REZ1983-0029	R-2	SF	163		0		163	NEABSCO *
WHISPERING DOVE ESTATES	PLN2004-00064	R-4	SF	7	!¶	0		7	NEABSCO
CHRIST CHAPEL	REZ1991-0014	R-30 AR	MF	90	@	0		90	OCCOQUAN
GARCIA PROPERTY	PLN2001-00147	SR-1	SF	30	¶	27		3	OCCOQUAN
GLASS PROPERTY REZONING	PLN2013-00011	R-4	SF	20	¶	14	Yes	6	OCCOQUAN
HOADLY FALLS	PLN2014-00251	SR-1	SF	16	¶	0		16	OCCOQUAN
HOADLY FALLS, PHASE II	PLN2013-00178	SR-1C	SF	15	¶	0		15	OCCOQUAN
HORNBAKER - BOCS	REZ1995-0043	R-4	SF	19	!	15		4	OCCOQUAN
LONGPOINTE	PLN2014-00097	PMD	MF	216	¶	0	Yes	216	OCCOQUAN
MALVERN CHASE	PLN2002-00170	SR-1	SF	32	¶	29		3	OCCOQUAN
MAY'S QUARTER AT REID'S PROSPECT	PLN2006-00898	PMR	SF	257	¶	145	Yes	112	OCCOQUAN
MOORE PROPERTY	PLN2003-00431	SR-1	SF	18	¶	0		18	OCCOQUAN
REIDS PROSPECT	PLN2000-00041	PMD	TH	12	¶	0	Yes	12	OCCOQUAN
RUNNING CREEK	PLN2001-00164	SR-1	SF	26	¶	17		9	OCCOQUAN
THE OAKS III	PLN2010-00457	SR-1	SF	1	¶	0		1	OCCOQUAN
ANN WALL - BOCS	REZ1958-0000	R-4	SF	8	!	6		2	POTOMAC
BERRY BUHL BERRY VENTURES - BOCS	REZ1958-0000	R-4	SF	15	@	0		15	POTOMAC
BLITZ TIPP (Port O Dumfries)	REZ1958-0118	R-16	MF	60	@	0		60	POTOMAC
BRIARWOOD OVERLOOK	PLN2011-00440	R-16	MF	73	¶	0		73	POTOMAC
CARBOROUGH HEIGHTS - BOCS	REZ1958-0000	R-4	SF	38	!	24		14	POTOMAC
COPPER MILL ESTATES - BOCS	REZ1958-0000	R-4	SF	55	!	19	Yes	36	POTOMAC
EAGLES POINTE - BOCS	REZ1958-0000	R-4	SF	223	!	188	Yes	35	POTOMAC
EBY	REZ1966-0009	R-16	MF	25		0		25	POTOMAC
FOUR SEASONS AT HISTORIC VIRGINIA	PLN2005-00166	PMR AR	MF	300	¶	0		300	POTOMAC

Case Name 1	Case Number	Zone <sup>2</sup>	Туре	Approve	d <sup>4</sup>	Built 5	Active	Remaining	District 6
FOUR SEASONS AT HISTORIC VIRGINIA	PLN2005-00166	PMR AR	TH	400	¶	0		400	POTOMAC
GRAHAM PARK - BOCS	REZ1958-0000	R-4	SF	108	!	100		8	POTOMAC
HAWKINS	REZ1958-0073	R-4	SF	30		21		9	POTOMAC
HYLTON	REZ1971-0034	R-4	SF	6	@	0		6	POTOMAC
J F FLICK - BOCS	REZ1958-0000	R-4	SF	30	!	17		13	POTOMAC
JOSE L. PENA PROPERTY	PLN2007-00678	R-4	SF	2	¶	1		1	POTOMAC
MALLARD'S OVERLOOK SOUTH	PLN2014-00374	SR-1C	SF	65	¶	1	Yes	64	POTOMAC
MARTIN LONAS (Potomac Highlands)	REZ1967-0032	R-16	TH M	250		169		81	POTOMAC
METTS ADDITION - BOCS	REZ1958-0000	R-4	SF	7	!	4		3	POTOMAC
MIA'S MEADOW	REZ2016-00015	PMR	SF	40	!¶	0	Yes	40	POTOMAC
MUTUAL INVESTMENT (Briarwood II)	REZ1967-0041	R-16	MF	70	@	50	Yes	20	POTOMAC
POTOMAC SHORES	PLN2014-00399	PMD, PMR	MF M	1,329	¶	0	Yes	1,329	POTOMAC
POTOMAC SHORES	PLN2014-00399	PMD, PMR	SF M	1,329	¶	595	Yes	734	POTOMAC
POTOMAC SHORES	PLN2014-00399	PMD, PMR	TH M	1,329	¶	157	Yes	1,172	POTOMAC
POWELLS CREEK OVERLOOK	REZ1990-0041	R-4	SF	51	¶	16	Yes	35	POTOMAC
QUANTICO HILLS OVERLOOK - BOCS	REZ1998-0034	R-4	SF	26	!	8	Yes	18	POTOMAC
REPUBLIC (Eagles Point)	PLN2001-00175	R-4	SF	293	!¶	222	Yes	71	POTOMAC
SADDLEBROOK RUN - BOCS	REZ1998-0034	R-4	SF	18	!	8	Yes	10	POTOMAC
BELMONT CENTER	REZ1999-0022	PMD AR	MF	112	¶	28		84	WOODBRIDGE
BELMONT CENTER	REZ1999-0022	PMD	MF	345	¶	0		345	WOODBRIDGE
DAWSON PROPERTY	PLN2004-00390	R-6	SF	11	¶	0		11	WOODBRIDGE
FEATHERSTONE SQUARE ADDITION PRA	PLN2013-00046	PMR	MF	26	¶	4	Yes	22	WOODBRIDGE
KNIGHTSBRIDGE	PLN2014-00099	R-16 AR	MF	30	¶	0		30	WOODBRIDGE
PAHLAVINA PROPERTY - BOCS	REZ1958-0000	R-4	SF	2	!	1		1	WOODBRIDGE
POTOMAC HOSPITAL	REZ1986-0066	R-32 AR	MF	410	!	0		410	WOODBRIDGE
POTOMAC TOWN CENTER PMD	REZ2017-00002	PMD	MF	192	¶	0	Yes	192	WOODBRIDGE
POTOMAC VIEW 2 - BOCS	REZ1958-0000	R-4	SF	4	!	0		4	WOODBRIDGE
RIPPON CENTER	PLN2009-00022	PMR	MF	550	¶	0		550	WOODBRIDGE
RIPPON LANDING (Freestone Point West)	REZ1986-0026	RPC	MF	110		0		110	WOODBRIDGE

Case Name 1	Case Number	Zone <sup>2</sup>	Туре	Approved 4	Built 5	Active	Remaining	District <sup>6</sup>
RIVERGATE PROFFER AMENDMENT	PLN2013-00009	PMR	MF	720 ¶	410	Yes	310	WOODBRIDGE
SAINT MARGARET'S CHURCH	PLN2006-00439	PMR	MF	148 ¶	0		148	WOODBRIDGE
TYRELL	REZ1970-0032	R-4	SF	10	0		10	WOODBRIDGE
VENTURA	PLN2003-00412	R-4	SF	2 ¶	0		2	WOODBRIDGE
WOODBRIDGE CLAY AND BELL	REZ1958-0100	R-16	MF	179 @	0		179	WOODBRIDGE

total <sup>7</sup> 13,524 active cases total <sup>8</sup> 9.193

Notes:

- 1. Case Names ending in "- BOCS" are from the original 1958 BOCS rezonings or later BOCS initiated and approved rezonings. In these instances, the subdivision or owner name is the Case Name. Case with "(SUP)" at the end of the name are special use permits that added residential units.
- 2. Zoning Districts marked with "AR" contain Age-Restricted housing.
- 3. Unit types marked with an "M" indicate that the mix of units has been estimated as the proffers allow the developer flexibility of unit type.
- 4. Unless otherwise noted, approved units are based on recorded proffers. Cases marked with a "¶" have monetary proffers. Cases marked with an @ are not proffered and the approved number of units is a theoretical yield considering allowed lot size and buildable area. Approved units marked with an exclamation point (!) indicates the actual number of approved units have been reduced to match the subdivision plat or remaining area and no longer gives the entire rezoning quantity.
- 5. Built units are based on 12/31/2018 GIS Premise Address database using occupancy permits issued.
- 6. Cases marked with an asterisk (\*) overlap into an adjoining District. The District name indicated contained more of the project area in these instances.
- 7. This total represents the total of the residential inventory in the development area and does not include units in the rural area.
- 8. This total represents the total number of units that are potentially going to be completed in the near future as these cases are actively being developed.





# Inventory of Units in Rural Area Residential Rezonings Remaining to be Built as of December 31, 2018

#### **Column descriptions:**

Case Name - This column indicates the current name attached to the zoning case. A marketing name was shown on some cases in parentheses.

**Case Number -** This column indicates the case number attached to the zoning case.

**Zone** - This column indicates the zoning district of the zoned land.

**Type** - This column indicates the unit type counted in the inventory, either single-family detached (SF), single-family attached (i.e., townhouse) (TH), or multi-family (MF). **Approved** - This column indicates the maximum number of units permitted by proffers where applicable. In cases without proffers or where the proffers did not specify the maximum, a maximum theoretical yield was calculated based on the zoning district and acreage. An "@" indicates a calculated unit total. An "!" indicates the actual number of approved units has been reduced to match the subdivision plat or remaining area and no longer gives the entire rezoning quantity.

Built - This column reflects the number of completed units based on assigned premise addresses that have been issued a certificate of occupancy.

Active - This column indicates cases that have some type of development occurring at the time of this report.

Remaining - This column indicates the difference of Approved & Built and represents the number of units yet to be built for that rezoning case or portion of.

**District** - This column indicates the Magisterial District containing the Zoning Case. An "\*" indicates the zoning case is in more than one district.

For additional symbol explanation, refer to the notes at the end of the table.

Table 8

Case Name <sup>3</sup>	Case Number	Zone	Туре	Approved 1	Built <sup>2</sup>	Active	Remaining	District
BEL WOOD FARM - BOCS	REZ1958-0000	A-1	SF	17 !	6		11	BRENTSVILLE
BELMONT FARMS - BOCS	REZ1958-0000	A-1	SF	10 !	5	Yes	5	BRENTSVILLE
BRISTOW RIDGE - BOCS	REZ1958-0000	A-1	SF	18 !	15	Yes	3	BRENTSVILLE
CARPALIN ACRES - BOCS	REZ1958-0000	A-1	SF	5!	1		4	<b>BRENTSVILLE</b>
CARRIAGE FORD - BOCS	REZ1958-0000	A-1	SF	13 !	8	Yes	5	BRENTSVILLE
CHARLENE PHILLIPS - BOCS	REZ1958-0000	A-1	SF	5!	1	Yes	4	<b>BRENTSVILLE</b>
COLVIN FARM - BOCS	REZ1958-0000	A-1	SF	29 !	28	Yes	1	BRENTSVILLE
COMPTON ESTATES - BOCS	REZ1958-0000	A-1	SF	18 !	0		18	BRENTSVILLE
EFFINGHAM FARM - BOCS	REZ1958-0000	A-1	SF	48 !	28		20	BRENTSVILLE

Case Name <sup>3</sup>	Case Number	Zone	Туре	Approved <sup>1</sup>	Built <sup>2</sup>	Active	Remaining	District
FLEETWOOD AT SLATE RUN - BOCS	REZ1958-0000	A-1	SF	10 !	0	Yes	10	BRENTSVILLE
FLICKINGER AND HOKE - BOCS	REZ1958-0000	A-1	SF	4 !	1	Yes	3	BRENTSVILLE
GOLDEN GWYNN ESTATES - BOCS	REZ1958-0000	A-1	SF	14 !	1	Yes	13	BRENTSVILLE
HAZELWOOD - BOCS	REZ1958-0000	A-1	SF	36 !	0		36	BRENTSVILLE
KELLY GREEN ESTATES - BOCS	REZ1958-0000	A-1	SF	17 !	10	Yes	7	BRENTSVILLE
LAKEVIEW FOREST - BOCS	REZ1958-0000	A-1	SF	7!	0		7	BRENTSVILLE
LEAR - BOCS	REZ1958-0000	A-1	SF	2!	0	Yes	2	<b>BRENTSVILLE</b>
MASSADALE - BOCS	REZ1958-0000	A-1	SF	15 !	4	Yes	11	BRENTSVILLE
MEADOWS AT SLATE RUN - BOCS	REZ1958-0000	A-1	SF	11 !	9	Yes	2	<b>BRENTSVILLE</b>
MEADOWVIEW FARM - BOCS	REZ1958-0000	A-1	SF	12 !	8		4	BRENTSVILLE
OLD CHURCH ESTATES - BOCS	REZ1958-0000	A-1	SF	16 !	8		8	<b>BRENTSVILLE</b>
SLATE RUN RESERVE - BOCS	REZ1958-0000	A-1	SF	12 !	4		8	BRENTSVILLE
SUNSHINE VISTA - BOCS	REZ1958-0000	A-1	SF	16 !	2	Yes	14	<b>BRENTSVILLE</b>
WILLIAM MUIRHEAD - BOCS	REZ1958-0000	A-1	SF	4 !	1	Yes	3	BRENTSVILLE
WINKLER - BOCS	REZ1958-0000	A-1	SF	4 !	0	Yes	4	BRENTSVILLE
BRADLEY FOREST - BOCS	REZ1958-0000	R-4	SF	180 !	166		14	COLES
BRISTOW WOODS	REZ1989-0090	SR-5	SF	16	0		16 ¶	COLES
CEDAR CREEK FARMS S2 - BOCS	REZ1958-0000	A-1	SF	16 !	11		5	COLES
COMPTON	REZ1983-0002	SR-1	SF	6 !	4		2	COLES
COMPTON	REZ1983-0002	SR-5	SF	13 !	11		2	COLES
DOVES LANDING - BOCS	REZ1958-0000	A-1	SF	8 !	0		8	COLES
JONES - BOCS	REZ1958-0000	R-4	SF	63 @!	11		52	COLES
LAKE VIEW TRACT - BOCS	REZ1958-0000	A-1	SF	18 !	0		18	COLES
LIBERTY OAKS S4 - BOCS	REZ1958-0000	A-1	SF	23 !	13	Yes	10	COLES
LION TRACT LAKE JACKSON SHORES - BOCS	REZ1958-0000	R-4	SF	54 @	31		23	COLES
MAGRATH LAKE JACKSON SHORES - BOCS	REZ1958-0000	R-4	SF	147@	72		75	COLES
MOOR GREEN ESTATES - BOCS	REZ1958-0000	A-1	SF	65 !	46	Yes	19	COLES
OAKS JOHNSON LAKE JACKSON HILLS - BOCS	REZ1958-0000	R-4	SF	99 @	31		68	COLES
UPPER LAKE JACKSON - BOCS	REZ1958-0000	A-1	SF	62 !	0		62	COLES
ALAVI FOUNDATION - BOCS	REZ1958-0000	A-1	SF	13 !	0		13	GAINESVILLE
CHIMNEYS	REZ1989-0055	SR-5	SF	2	0		2	GAINESVILLE
CHIMNEYS	REZ1989-0070	SR-5	SF	2	1		1	GAINESVILLE
CHRYSANTHEMUM FARM - BOCS	REZ1958-0000	A-1	SF	3 !	0	Yes	3	GAINESVILLE
FOREST HILLS OF VIRGINIA - BOCS	REZ1958-0000	A-1	SF	18 !	12		6	GAINESVILLE
GEISEL	REZ1984-0048	SR-1	SF	1	0		1	GAINESVILLE

Case Name <sup>3</sup>	Case Number	Zone	Туре	Approved 1	Built <sup>2</sup>	Active	Remaining	District
GEISEL	REZ1984-0048	SR-5	SF	2	0		2	GAINESVILLE
GEORGE W LANSDOWNE ESTATE - BOCS	REZ1958-0000	A-1	SF	11 !	2		9	GAINESVILLE
GREENWOOD FARM - BOCS	REZ1958-0000	A-1	SF	19 !	13	Yes	6	GAINESVILLE
HADDONFIELD - BOCS	REZ1958-0000	A-1	SF	13 !	7	Yes	6	GAINESVILLE
LAURA LANSDOWNE - BOCS	REZ1958-0000	A-1	SF	14 !	1		13	GAINESVILLE
MEADOWLIN	REZ1986-0001	SR-1	SF	40 !	35	Yes	5	GAINESVILLE
MOUNTAIN FARM - BOCS	REZ1958-0000	A-1	SF	115 !	69		46	GAINESVILLE
NORTHWOOD ESTATES S2 - BOCS	REZ1958-0000	A-1	SF	41 !	30		11	GAINESVILLE
THE RESERVE AT FALLEN OAKS - BOCS	REZ1958-0000	A-1	SF	22 !	2	Yes	20	GAINESVILLE
THE WOODS AT EVERGREEN - BOCS	REZ1958-0000	A-1	SF	4 !	0		4	GAINESVILLE
THUNDER OAK S4B - BOCS	REZ1958-0000	A-1	SF	18 !	12		6	GAINESVILLE
TRAPPERS RIDGE - BOCS	REZ1958-0000	A-1	SF	15 !	9	Yes	6	GAINESVILLE
WELDON ESTATES - BOCS	REZ1958-0000	A-1	SF	2!	0	Yes	2	GAINESVILLE

total <sup>4</sup> 739 active case units <sup>5</sup> 164

#### Notes:

- 1. Unless otherwise noted, approved units are based on recorded proffers. Cases marked with a "¶" have monetary proffers. Cases marked with an @ are not proffered and the approved number of units is a theoretical yield considering allowed lot size and buildable area. Approved units marked with an exclamation point (!) indicates the actual number of approved units have been determined by a subdivision plat, or remaining area, and may no longer give the entire rezoning or subdivision quantity.
- 2. Built units are based on 12/31/2018 GIS Premise Address database using occupancy permits issued.
- 3. Case Names ending in "- BOCS" are from the original 1958 BOCS rezonings or later BOCS initiated and approved rezonings. In these instances, the subdivision name is the Case Name.
- 4. This total represents the total units yet to be built in this report.
- 5. This total represents the number of units that will potentially be completed in the near future, as these cases are actively being developed.



# Rezonings Approved by the Board of County Supervisors that Created Additional Residential Units in 2018

Table 9

1/1/2018 through 12/31/2018

			Single Family	Townhouse	Multi-Family			·
Case Number	Case Name	Acreage	Units	Units	Units	<b>Unit Total</b>	<b>Approval Date</b>	District
SUP2018-00008	PLANTATION LANE	0.23	1	0	0	1	1/23/2018	COLES
PLN2013-00115	JOHN MARSHALL COMMONS	27.70	0	144	0	144	5/15/2018	GAINESVILLE
REZ2015-20004	ROSEBERRY II	3.99	7	0	0	7	10/16/2018	COLES
	Tot	al Acres 31.92	8	144	0	152 Tot	al Units	

#### **Column descriptions:**

Case Number - This column indicates the case number attached to the zoning case.

**Case Name** - This column indicates the current name attached to the zoning case.

Acreage - This column indicates the amount of rezoned land area in acres.

Single Family Units - This column indicates the approved quantity of detached single-family dwelling units.

**Townhouse Units** - This column indicates the approved quantity of attached single family dwelling units. **Multi-Family Units** - This column indicates the approved quantity of attached multi-family dwelling units.

Unit Total - This column indicates the sum of dwelling units in the three categories.

Approval Date - This column represents the date the rezoning was approved by the Board.





# Inventory of Non-Residential Rezonings Remaining to be Built as of December 31, 2018

#### Column descriptions:

Case Name - This column indicates the current name attached to the zoning case. Cases with "(SUP)" at the end of the name are special use permits. A marketing name was shown on some cases in parentheses.

Case Number - This column indicates the case number attached to the zoning or special use permit case.

**Zone** - This column indicates the zoning district of the zoned land.

**Remaining Acreage** - This column indicates the acreage that is still available to be built upon. This can represent the entire or a partial amount of the zoning or special use permit case.

Remaining Square Feet - This column indicates the potential amount of non-residential square feet that remains to be built of the indicated portion of the zoning or special use permit case.

District - This column indicates the Magisterial District containing the zoning or special use permit case. An "\*" indicates the case is in more than one district.

For additional symbol explanation, refer to the notes at the end of the table.

Table 10

Case Name 1	Case Number	Zone	Remaining Acreage <sup>2</sup>	Remaining Square Feet <sup>3</sup>	District <sup>4</sup>
3DF ASSOCIATES	PLN2005-00299	M-2	6.34	141,190	BRENTSVILLE
8534 WELLINGTON ROAD REZONING	REZ2018-00004	O(M)	1.79	45,614	BRENTSVILLE
AIRPORT COMMERCE CENTER	REZ1985-0045	B-1	2.99	19,562	BRENTSVILLE
ALBRITE INDUSTRIAL ROAD	REZ2018-00020	M/T	4.07	39,890	BRENTSVILLE
ALBRITE PROPERTY	PLN2007-00406	M/T	6.60	57,000	BRENTSVILLE
ALLIANCE MOVING	REZ1988-0075	M-2	3.08	29,000	BRENTSVILLE
ARC-BOCS	REZ1958-0021	M-1	416.37	3,400,789	BRENTSVILLE
AURA DEVELOPMENT	REZ2017-00023	M-2	261.71	2,502,270	BRENTSVILLE
BARRETT	REZ1958-0074	M-1	7.82	63,889	BRENTSVILLE
BARRETTS CROSSING	PLN2001-00167	M-2	7.52	100,000	BRENTSVILLE
BEYER AUTOMOTIVE	PLN2001-00277	B-1	4.44	29,030	BRENTSVILLE

BROAD RUN LOT	DI NICO 4 4 00057				District <sup>4</sup>
DROAD RON LOT	PLN2011-00257	M/T	3.00	29,403	BRENTSVILLE
BROADVIEW CENTER	REZ1989-0039	M-2	50.19	409,927	BRENTSVILLE
BUCKEYE TIMBER PROPERTIES	PLN2008-00600	M-2	23.00	253,000	BRENTSVILLE
CABELA'S REZONING	REZ2015-20005	B-1	1.91	10,000	BRENTSVILLE
CARNOCH WAY - BRAEMAR	REZ2016-00008	RPC	2.87	18,753	BRENTSVILLE
CASEY'S CORNER	PLN2014-00095	B-1	2.41	15,747	BRENTSVILLE
CFP, LLC (SUP)	PLN2013-00310	M-1	6.13	48,000	BRENTSVILLE
COHN BERNSTEIN	REZ1971-0001	M-2	107.12	874,903	BRENTSVILLE
CONTRACTORS COURT	PLN2013-00113	M/T	6.78	66,476	BRENTSVILLE
DC PADDOCK PRA	REZ2018-00019	M/T	1.85	2,500	BRENTSVILLE
DULLES AREA MUSLIM SOCIETY	PLN2014-00313	A-1	14.92	22,400	BRENTSVILLE
DWOSKIN	REZ1985-0048	M/T	26.15	256,292	BRENTSVILLE
DWOSKIN	REZ1971-0029	M-2	13.81	112,793	BRENTSVILLE
EARL'S AUTOBODY	PLN2007-00299	M-1	3.44	49,400	BRENTSVILLE
ECO-NIZE OFFICE	REZ2016-00020	O(L)	1.04	10,442	BRENTSVILLE
ELI LILLY	PLN2002-00343	PBD	19.29	189,055	BRENTSVILLE
ELI LILLY AT INNOVATION	PLN2007-00749	PBD	117.10	1,147,720	BRENTSVILLE
FLANNERY COURT - BOCS	REZ1979-0039	M-2	3.00	24,535	BRENTSVILLE
GAINESVILLE CENTER	REZ1994-0016	B-1	13.67	89,324	BRENTSVILLE
GAINESVILLE DEVELOPMENT	REZ1968-0026	B-1	1.12	7,346	BRENTSVILLE
GARDNER	REZ1965-0052	B-1	28.37	185,370	BRENTSVILLE
GASKINS	REZ1979-0042	M-2	6.40	52,262	BRENTSVILLE
GOUGH	REZ1958-0004	B-1	2.63	17,156	BRENTSVILLE
HADDAD GROUP REZONING	REZ2017-00009	B-1	8.03	52,436	BRENTSVILLE
HARPER'S STATION (SUP)	SUP2019-00006	B-1	8.62	260,000	BRENTSVILLE
HORNBAKER INDUSTRIAL PARK	PLN2001-00313	M-1	8.06	65,830	BRENTSVILLE
HORNBAKER INDUSTRIAL PARK-PHASE 3	PLN2008-00354	M/T	10.07	98,696	BRENTSVILLE
HUNTER AT HAYMARKET	PLN2010-00182	O(M)	35.01	343,146	BRENTSVILLE
HUNTER PROPERTY	PLN2010-00309	M-1	21.47	175,356	BRENTSVILLE

Case Name 1	Case Number	Zone	Remaining Acreage <sup>2</sup>	Remaining Square Feet <sup>3</sup>	District 4
HUNTER PROPERTY (13th HS PFR)	PFR2017-00017	M-1	83.52	348,000	BRENTSVILLE
HURST	REZ1965-0009	M-1	23.38	152,765	BRENTSVILLE
IBM	REZ1980-0030	M-2	56.01	457,488	BRENTSVILLE
INDEPENDENCE	REZ1996-0029	M-2	48.85	398,955	BRENTSVILLE
INDEPENDENCE REALTY	PLN2011-00404	M/T	5.31	52,052	BRENTSVILLE
INDUSTRIAL COMPLEX - BOCS	REZ1979-0039	M-2	120.99	988,155	BRENTSVILLE
INNOVATION AT PW	PLN2007-00535	PBD	273.70	2,682,534	BRENTSVILLE
INNOVATION EXECUTIVE CENTER	PLN2007-00522	M-2	1.82	14,872	BRENTSVILLE
JAMES MADISON BUSINESS PARK	PLN2010-00045	B-1	3.37	22,020	BRENTSVILLE
LACY	REZ1958-0034	M-1	13.72	112,051	BRENTSVILLE
LAKE VIEW PROFESSIONAL CENTER	PLN2010-00193	O(M)	10.02	129,500	BRENTSVILLE
LEWIS	REZ1969-0034	M-1	6.16	50,295	BRENTSVILLE
LIFETIME FITNESS AT VA GATEWAY	REZ2016-00019	B-1	4.47	29,207	BRENTSVILLE
MADISON SQUARE	PLN2008-00325	PMD	18.24	162,200	BRENTSVILLE
MANASSAS ASSOCIATES I	REZ1974-0037	B-1	14.35	93,746	BRENTSVILLE
MANASSAS BUSINESS PARK	PLN2006-00498	PBD	155.84	573,000	BRENTSVILLE
MATRIX	PLN2001-00348	M-1	3.98	32,507	BRENTSVILLE
MAUCK	REZ1982-0001	M-2	8.73	71,302	BRENTSVILLE
MCDONALDS	REZ1991-0017	B-1	1.75	11,414	BRENTSVILLE
MECKLER	REZ1969-0022	B-1	4.17	27,275	BRENTSVILLE
MOORE	REZ1970-0015	M-1	17.92	146,362	BRENTSVILLE
N AND E COMPANY	REZ1971-0042	M-1	32.86	268,384	BRENTSVILLE*
NEW BRISTOW OFFICE CENTER	PLN2005-00014	O(L)	1.37	8,958	BRENTSVILLE
NEW BRISTOW VILLAGE	PLN2001-00157	PMR	13.66	163,156	BRENTSVILLE
PLANTATION INVESTMENT	REZ1974-0036	M-2	9.67	78,979	BRENTSVILLE
POMEROY - BOCS	REZ1979-0039	M-2	9.91	80,953	BRENTSVILLE
PRINCE WILLIAM ELECTRIC COOPERATIVE	REZ1958-0060	B-1	15.93	104,087	BRENTSVILLE
PROGRESS BUSINESS CENTER	REZ1994-0004	M-1	5.31	43,336	BRENTSVILLE
RANDOLPH RIDGE - BOCS	REZ1979-0039	M-2	4.47	36,513	BRENTSVILLE

Case Name 1	Case Number	Zone	Remaining Acreage <sup>2</sup>	Remaining Square Feet <sup>3</sup>	District 4
RANDOLPH RIDGE - EGG LTD PARNERSHIP	REZ2016-00005	M-1	6.65	142,877	BRENTSVILLE
RANDOLPH RIDGE, LLC	PLN2011-00325	M/T	2.18	29,504	BRENTSVILLE
RECTOR	REZ1976-0002	B-1	9.64	62,993	BRENTSVILLE
RECTOR SEELEY	REZ1966-0047	M-1	28.04	229,017	BRENTSVILLE
REDSTONE INDUSTRIAL PARK	PLN2008-00253	M-1	47.68	389,426	BRENTSVILLE
RINALDI	REZ1987-0035	M-1	2.32	18,949	BRENTSVILLE
ROBERT TRENT JONES (LIDL)	REZ1996-0004	RPC	5.33	34,817	BRENTSVILLE
RPT INDUSTRIAL PARK	REZ1989-0056	M-1	6.33	51,689	BRENTSVILLE
SARAH CENTER	PLN2008-00280	M-2	1.78	21,600	BRENTSVILLE
SAVILLE	REZ1967-0017	M-1	4.79	39,118	BRENTSVILLE
SOMERWOOD	PLN2002-00026	O(L)	3.43	22,442	BRENTSVILLE
SOWDER PROFFER AMENDMENT	PLN2005-00600	PBD	87.02	853,126	BRENTSVILLE
STADLER PROPERTY	PLN2011-00007	B-1	3.14	20,536	BRENTSVILLE
STOKES	REZ1987-0089	PBD	26.01	254,965	BRENTSVILLE*
STONECREST	REZ1989-0038	B-1	5.32	34,778	BRENTSVILLE
STRINGER	PLN2001-00174	B-1	1.38	9,017	BRENTSVILLE
SUBMISSION MINISTRIES & FELLOWSHIP	SUP2017-00028	A-1	2.40	11,400	BRENTSVILLE
SUPERIOR PROPERTIES - BOCS	REZ1958-0021	M-1	28.89	235,988	BRENTSVILLE
THE SHOPPES AT LAKE MANASSAS	PLN2008-00324	RPC	6.08	59,590	BRENTSVILLE
UNIVERSITY VILLAGE	PLN2003-00250	M-2	7.24	60,000	BRENTSVILLE
UNIVERSITY VILLAGE	PLN2003-00250	PMD	27.59	173,300	BRENTSVILLE
USTA AT INNOVATION	REZ2017-00016	PBD	46.01	307,000	BRENTSVILLE
VICTORY'S CROSSING CHURCH (SUP)	PLN2012-00366	A-1	17.64	40,000	BRENTSVILLE
VIRGINIA CRANE RENTAL, INC.	PLN2012-00153	M-1	8.63	70,486	BRENTSVILLE
VIRGINIA GATEWAY (PROMENADE ADD)	PLN2012-00174	B-1	1.24	3,528	BRENTSVILLE
VIRGINIA GATEWAY PROMENADE HOTEL	PLN2014-00198	B-1	0.54	84,500	BRENTSVILLE
VIRGINIA MEADOWS	REZ1986-0004	M-2	19.15	156,396	BRENTSVILLE
WELLINGFORD INDUSTRIAL PARK	REZ1984-0053	M-1	2.50	20,427	BRENTSVILLE
WELLINGFORD INDUSTRIAL PARK	PLN2004-00180	M-1	5.62	45,942	BRENTSVILLE

Case Name 1	Case Number	Zone	Remaining Acreage <sup>2</sup>	Remaining Square Feet <sup>3</sup>	District <sup>4</sup>
WELLINGTON EQUITIES	REZ1985-0057	M-2	3.06	25,003	BRENTSVILLE
WELLINGTON GLEN	PLN2004-00105	O(F)	14.66	148,500	BRENTSVILLE
WELLINGTON GLEN	PLN2012-00105	PMD	96.60	1,004,751	BRENTSVILLE
WELLINGTON GLEN	PLN2004-00105	PMD	21.77	278,000	BRENTSVILLE
WELLINGTON PARK	PLN2009-00016	B-1	10.77	180,000	BRENTSVILLE
WELLINGTON SQUARE	REZ1988-0025	B-1	2.26	14,772	BRENTSVILLE
WELLINGTON STATION	REZ1989-0022	M-2	18.75	153,159	BRENTSVILLE
WORSHAM	REZ1979-0021	M-2	20.20	165,011	BRENTSVILLE
YOUTH FOR TOMORROW/STADLER PROP	PLN2015-00096	B-1	39.04	500,000	BRENTSVILLE
AEC LIMITED - BOCS	REZ1958-0000	B-1	7.53	49,191	COLES
AIRPORT GATEWAY COMMERCE CENTER I	PLN2011-00437	PBD	62.37	1,132,472	COLES
AIRPORT GATEWAY COMMERCE CENTER II	PLN2002-00025	PBD	82.01	1,245,598	COLES
ASHLAND SQUARE PARCEL B	REZ2018-00003	M-2	4.48	35,000	COLES
ASHWOOD ADDITION	REZ2018-00001	M-2	99.70	814,300	COLES
COLCHESTER BUSINESS PARK	PLN2009-00117	M/T	16.47	161,422	COLES
CORRIDOR BUSINESS PARK	REZ1987-0069	M-2	40.59	331,498	COLES
DIBEX	REZ1989-0079	B-1	5.41	35,322	COLES
EKE YAR LLC (SUP)	PLN2009-00553	B-1	1.39	3,500	COLES
ENGLISH GARDENS	REZ2018-00005	M/T	5.92	45,000	COLES
ENGLISH GARDENS	REZ2018-00005	O(F)	5.73	55,000	COLES
EVERGREEN TERRACE	PLN2000-00094	B-1	7.47	25,139	COLES
GARCIA OFFICE PARK	PLN2002-00204	O(L)	4.86	31,741	COLES
GLEN-GERY CAPITAL LAND DEVELOPMENT	PLN2006-00848	M/T	16.39	160,633	COLES
GLEN-GERY GODWIN DRIVE PROPERTY	PLN2010-00141	M-1	151.13	1,234,383	COLES
GREAT OAK	REZ1987-0021	M-2	7.50	61,256	COLES
HERITAGE CROSSING	PLN2014-00020	PMR	3.75	36,754	COLES
HOADLY - GRACE REFORMED PRESB CH (SUP)	PLN2012-00175	A-1	5.83	10,562	COLES
IMMANUEL ANGLICAN CHURCH (SUP)	SUP2015-20004	SR-1	5.06	20,000	COLES
JPI-YORKSHIRE	PLN2006-00072	B-1	2.15	25,000	COLES

Case Name 1	Case Number	Zone	Remaining Acreage <sup>2</sup>	Remaining Square Feet <sup>3</sup>	District 4
KELLER ROBINSON	PLN2000-00196	B-1	3.81	24,904	COLES
LAWS AUCTION	REZ1989-0064	B-1	1.95	12,723	COLES
LAWSON	REZ1976-0027	B-1	0.19	1,267	COLES
LIBERIA AVENUE	REZ2017-00024	B-1	16.07	309,600	COLES
LINDSAY CHRYSLER - MANASSAS	REZ2016-00007	B-1	8.84	22,800	COLES
LINDSAY COLLISION CENTER (SUP)	SUP2016-00024	B-1	5.02	33,000	COLES
LINDSAY VOLKSWAGEN - MANASSAS (SUP)	SUP2016-00004	B-1	4.41	24,200	COLES
MARSHALL CENTER	REZ1988-0083	B-1	25.07	163,788	COLES
PRICE EAGLE	REZ1986-0018	B-1	4.10	26,789	COLES
STAPLES MILL	REZ1998-0018	B-2	2.94	14,422	COLES
VETERANS FARM CLUB (PWC Fairgrounds)	REZ1958-0048	B-1	48.07	314,110	COLES
WILLIAMS	REZ1974-0030	B-1	6.91	45,142	COLES
WOLF RUN INDUSTRIAL	REZ2015-20002	M-1	18.75	28,000	COLES
WOODBRIDGE SEVENTH DAY ADVENTIST	PLN2008-00424	O(M)	6.40	60,000	COLES
YORKSHIRE PROFESSIONAL CENTER	REZ1990-0040	O(L)	1.72	16,200	COLES
AMERICAN TRADE CENTER	REZ1990-0024	B-3	4.99	16,302	GAINESVILLE
AMERICAN TRADE CENTER	REZ1990-0024	M-2	2.05	16,780	GAINESVILLE
BALLS FORD BUSINESS PARK	PLN2006-00126	O(H)	7.80	127,413	GAINESVILLE
BALLSFORD	REZ1998-0019	PBD	40.69	398,803	GAINESVILLE
BATTLEFIELD BUSINESS PARK	REZ1988-0030	PBD	5.44	53,271	GAINESVILLE
BATTLEFIELD BUSINESS PARK	REZ1998-0027	PBD	10.84	106,257	GAINESVILLE
BETHLEHEM ROAD PROFFER AMENDMENT	REZ2018-00017	M-1	18.36	299,837	GAINESVILLE
BETHLEHEM WOODS	PLN2004-00114	M-2	3.83	31,318	GAINESVILLE
BLACKBURN	PLN2014-00040	PMD	38.87	1,115,000	GAINESVILLE
BREEDEN	REZ1972-0011	B-1	9.89	64,596	GAINESVILLE
BULL RUN MOUNTAINS CONSERVANCY (SUP)	PLN2013-00331	A-1	0.85	2,343	GAINESVILLE
COVERSTONE LAND LTD	REZ1972-0008	B-1	0.77	5,009	GAINESVILLE
FORT WARREN	REZ1967-0028	B-1	1.91	12,461	GAINESVILLE
HAYMARKET CROSSING	PLN2008-00668	PBD	52.48	514,356	GAINESVILLE

PIND   8.56   161,226   GAINESVILLE	Case Name 1	Case Number	Zone	Remaining Acreage <sup>2</sup>	Remaining Square Feet <sup>3</sup>	District <sup>4</sup>
RECHTAGE HUNT - SIMS PROPERTY LANDBAY 2   PLN2013-00258   PMD   0.99   16,166   GAINESVILLE	HEATHCOTE DEVELOPMENT	PLN2012-00007	O(M)	2.81	40,000	GAINESVILLE
PENT	HERITAGE HUNT - SIMS PROPERTY	PLN2013-00259	PMD	8.56	161,226	GAINESVILLE
NoPMANN   REZ1997-0009   M-2   12.87   105,136   GAINESVILLE   AMES MADISON MARKETPLACE   REZ2017-00020   PBD   20.18   208,000   GAINESVILLE   AMES MADISON MARKETPLACE   REZ1987-0051   B-1   10.57   69,064   GAINESVILLE   COHN MARSHALL COMMONS   REZ1987-0051   M-2   12.23   99,889   GAINESVILLE   COHN MARSHALL COMMONS   PLN2013-00115   V   2.42   15,810   GAINESVILLE   COHN MARSHALL COMMONS   PLN2013-00115   V   2.42   15,810   GAINESVILLE   COHN MARSHALL COMMONS   REZ1981-0015   M-1   32.17   262,748   GAINESVILLE   COHN MARSHALL COMMONS   REZ1981-0015   M-1   32.17   262,748   GAINESVILLE   COHN MARSHALL COMMONS   REZ1981-0015   M-2   13.63   111,323   GAINESVILLE   COHN MARSHALL COMMONS   REZ1982-0039   M-2   13.63   111,323   GAINESVILLE   COHN MARSHALL COMMONS   REZ1982-0015   M-2   17.42   142,283   GAINESVILLE   COHN MARSHALL COMMONS   REZ1987-0015   M-2   17.42   142,283   GAINESVILLE   COHN MARSHALL COMMONS   REZ1987-0015   O(L)   9,29   60,701   GAINESVILLE   COHN MARSHALL COMMONS   REZ1987-0015   O(L)   9,29   60,701   GAINESVILLE   COHN MARSHALL COMMONS   REZ1987-0015   O(L)   9,29   60,701   GAINESVILLE   COMMONS   COHN MARSHALL COMMONS   PMD   1,02   16,582   GAINESVILLE   COMMONS   COHN MARSHALL COMMONS   PMD   1,02   16,582   GAINESVILLE   COMMONS   COMMONS   PMD   1,02   16,582   GAINESVILLE   COMMONS   COMMONS   PMD   1,02   1,384   GAINESVILLE   COMMONS   COMMON	HERITAGE HUNT - SIMS PROPERTY LANDBAY 2	PLN2013-00258	PMD	0.99	16,166	GAINESVILLE
AMMES MADISON MARKETPLACE         REZ2017-00020         PBD         20.18         208,000         GAINESVILLE           IOHN MARSHALL COMMONS         REZ1987-0051         B-1         10.57         69,064         GAINESVILLE           IOHN MARSHALL COMMONS         REZ1987-0051         M-2         12.23         99,889         GAINESVILLE           IOHN MARSHALL COMMONS         PLN2013-0015         V         2.42         15,810         GAINESVILLE           LIBBY         REZ1981-0015         M-1         32.17         262,748         GAINESVILLE           JILLYS - BOCS         REZ1988-0076         O(L)         1.71         11,163         GAINESVILLE           LINCH GROUP         REZ1988-0076         O(L)         1.71         11,163         GAINESVILLE           LINDEN         REZ1987-0015         M-2         17,42         142,283         GAINESVILLE           LINDEN         REZ1987-0015         O(L)         9.29         60,701         GAINESVILLE           MARKET CENTER - LAND BAY 3         PLN2014-0014         PMD         5.02         86,264         GAINESVILLE           MIDWOOD         PLN2003-00162         PBD         6.95         68,117         GAINESVILLE           MIDWOOD CENTER         PLN2003-00188	HERITAGE HUNT COMMERCIAL	PLN2003-00046	PBD	20.35	199,450	GAINESVILLE
DOTA MARSHALL COMMONS   REZ1987-0051   B-1   10.57   69,064   GAINESVILLE     DOTA MARSHALL COMMONS   REZ1987-0051   M-2   12.23   99,889   GAINESVILLE     DOTA MARSHALL COMMONS   PLN2013-00115   V   2.42   15,810   GAINESVILLE     DOTA MARSHALL COMMONS   PLN2013-00115   V   2.42   15,810   GAINESVILLE     DOTA MARSHALL COMMONS   REZ1981-0015   M-1   32.17   262,748   GAINESVILLE     DOTA MARSHALL COMMONS   REZ1987-0039   M-2   13.63   111,323   GAINESVILLE     DOTA MARSHALL COMMONS   REZ1979-0039   M-2   13.63   111,323   GAINESVILLE     DOTA MARSHALL COMMONS   REZ1987-0015   M-2   17.42   142,283   GAINESVILLE     DOTA MARSHALL COMMONS   REZ1987-0015   M-2   17.42   142,283   GAINESVILLE     DOTA MARSHALL COMMONS   REZ1987-0015   O(L)   9.29   60,701   GAINESVILLE     DOTA MARSHALL COMMONS   REZ1987-0015   O(L)   9.29   60,701   GAINESVILLE     DOTA MARSHALL COMMONS   REZ1987-0015   O(L)   9.29   60,701   GAINESVILLE     DOTA MARSHALL COMMONS   PLN2014-00214   PMD   5.02   86,264   GAINESVILLE     DOTA MARSHALL COMMONS   PLN2003-00162   PBD   6.95   68,117   GAINESVILLE     DOTA MARSHALL COMMONS   PLN2003-00162   PBD   6.95   68,117   GAINESVILLE     DOTA MARSHALL COMMONS   PLN2003-00168   B-1   1.12   7,384   GAINESVILLE     DOTA MARSHALL COMMONS   PLN2003-00168   B-1   1.12   7,384   GAINESVILLE     DOTA MARSHALL COMMONS   PLN2003-00068   B-1   1.12   7,384   GAINESVILLE     DOTA MARSHALL COMMONS   PL	HOPPMANN	REZ1997-0009	M-2	12.87	105,136	GAINESVILLE
OOHN MARSHALL COMMONS         REZ1987-0051         M-2         12.23         99,889         GAINESVILLE           OOHN MARSHALL COMMONS         PLN2013-00115         V         2.42         15,810         GAINESVILLE           LIBBY         REZ1981-0015         M-1         32.17         262,748         GAINESVILLE           LILLYS - BOCS         REZ1979-0039         M-2         13.63         111,323         GAINESVILLE           LINCH GROUP         REZ1988-0076         O(L)         1.71         11,163         GAINESVILLE           LINDEN         REZ1987-0015         M-2         17,42         142,283         GAINESVILLE           LINDEN         REZ1987-0015         O(L)         9.29         60,701         GAINESVILLE           MARKET CENTER - LAND BAY 3         PLN2014-00214         PMD         5.02         86,264         GAINESVILLE           MARKET CENTER AT HAYMARKET PAD SITE         PLN2008-00680         PMD         1.02         16,582         GAINESVILLE           MIDWOOD         PLN2003-00162         PBD         6.95         68,117         GAINESVILLE           MIDWOOD CENTER         PLN2003-00188         PBD         1.997         195,723         GAINESVILLE           OULD COMPTON ROAD - RECYCLING FACILITY (SUP)	JAMES MADISON MARKETPLACE	REZ2017-00020	PBD	20.18	208,000	GAINESVILLE
OOHN MARSHALL COMMONS         PLN2013-00115         V         2.42         15,810         GAINESVILLE           LIBBY         REZ1981-0015         M-1         32.17         262,748         GAINESVILLE           LILLYS - BOCS         REZ1979-0039         M-2         13.63         111,323         GAINESVILLE           LINCH GROUP         REZ1988-0076         O(L)         1.71         11,163         GAINESVILLE           LINDEN         REZ1987-0015         M-2         17.42         142,283         GAINESVILLE           LINDEN         REZ1987-0015         O(L)         9.29         60,701         GAINESVILLE           MARKET CENTER - LAND BAY 3         PLN2014-00214         PMD         5.02         86,264         GAINESVILLE           MARKET CENTER AT HAYMARKET PAD SITE         PLN2008-00680         PMD         1.02         16,582         GAINESVILLE           MIDWOOD         PLN2003-00162         PBD         6.95         68,117         GAINESVILLE           MIDWOOD CENTER         PLN2003-00108         PBD         19.97         195,723         GAINESVILLE           MOUNT JACKSON         REZ1990-0068         B-1         1.12         7,384         GAINESVILLE           OUD COMPTON ROAD - RECYCLING FACILITY (SUP)	JOHN MARSHALL COMMONS	REZ1987-0051	B-1	10.57	69,064	GAINESVILLE
REZ1981-0015   M-1   32.17   262,748   GAINESVILLE	JOHN MARSHALL COMMONS	REZ1987-0051	M-2	12.23	99,889	GAINESVILLE
REZ1979-0039   M-2   13.63   111,323   GAINESVILLE     LINCH GROUP   REZ1988-0076   O(L)   1.71   11,163   GAINESVILLE     LINDEN   REZ1987-0015   M-2   17.42   142,283   GAINESVILLE     LINDEN   REZ1987-0015   O(L)   9.29   60,701   GAINESVILLE     LINDEN   REZ1987-0015   O(L)   9.29   60,701   GAINESVILLE     LINDEN   REZ1987-0015   O(L)   9.29   60,701   GAINESVILLE     LINDEN   REZ1987-0015   PLN2014-00214   PMD   5.02   86,264   GAINESVILLE     LINDEN   REZ1987-00162   PMD   1.02   16,582   GAINESVILLE     LINDEN   REZ1990-0068   PLN2003-00162   PBD   6.95   68,117   GAINESVILLE     LINDEN   REZ1990-0068   B-1   1.12   7,384   GAINESVILLE     LINDEN   REZ1990-0068   B-1   1.12   7,384   GAINESVILLE     LINDEN   GAINESVILLE   GAINESVILLE     LINDEN   REZ1990-00274   O(F)   0.87   26,983   GAINESVILLE     LINDEN   GAINESVILLE   GAINESVILLE     LINDEN   REZ1998-0002   B-1   3.70   24,189   GAINESVILLE     LINDEN   GAINESVILLE   GAINESVILLE     LINDEN   REZ1997-0004   B-1   100.25   1,132,560   GAINESVILLE     LINDEN   GAINESVILLE   GAINESVILLE     LINDEN   GAINESVILLE   GAINESVILLE     LINDEN   REZ1997-0004   B-1   100.25   1,132,560   GAINESVILLE     LINDEN   GAINESVILLE   GAINESVILLE   GAINESVILLE     LINDEN   GAINESVILLE   GAINESVILLE     LINDEN   GAINESVILLE   GAINESVILLE   GAINESVILLE     LINDEN   GAINESVILLE   GAINESVILLE   GAINESVILLE     LINDEN   GAINESVILLE   GAINESVILLE   GAINESVILLE   GAINESVILLE   GAINESVILLE     LINDEN   GAINESVILLE   GAINESVI	JOHN MARSHALL COMMONS	PLN2013-00115	V	2.42	15,810	GAINESVILLE
LINCH GROUP         REZ1988-0076         O(L)         1.71         11,163         GAINESVILLE           LINDEN         REZ1987-0015         M-2         17.42         142,283         GAINESVILLE           LINDEN         REZ1987-0015         O(L)         9.29         60,701         GAINESVILLE           MARKET CENTER - LAND BAY 3         PLN2014-00214         PMD         5.02         86,264         GAINESVILLE           MARKET CENTER AT HAYMARKET PAD SITE         PLN2008-00680         PMD         1.02         16,582         GAINESVILLE           MIDWOOD         PLN2003-00162         PBD         6.95         68,117         GAINESVILLE           MOUNT JACKSON         REZ1990-0068         B-1         1.12         7,384         GAINESVILLE           DID COMPTON ROAD - RECYCLING FACILITY (SUP)         PLN2014-00348         M-1         6.01         38,000         GAINESVILLE           DICK CHARD GLEN REZONING         PLN2007-00274         O(F)         0.87         26,983         GAINESVILLE           SIXTY SIX COMMERCE CENTER         PLN2003-00093         M-1         2.07         16,907         GAINESVILLE           GOWERSET         REZ1998-0002         B-1         3.70         24,189         GAINESVILLE           GOUTHVIEW	LIBBY	REZ1981-0015	M-1	32.17	262,748	GAINESVILLE
INDEN	LILLYS - BOCS	REZ1979-0039	M-2	13.63	111,323	GAINESVILLE
REZ1987-0015   O(L)   9.29   60,701   GAINESVILLE     MARKET CENTER - LAND BAY 3   PLN2014-00214   PMD   5.02   86,264   GAINESVILLE     MARKET CENTER AT HAYMARKET PAD SITE   PLN2008-00680   PMD   1.02   16,582   GAINESVILLE     MIDWOOD   PLN2003-00162   PBD   6.95   68,117   GAINESVILLE     MIDWOOD CENTER   PLN2003-00108   PBD   19.97   195,723   GAINESVILLE     MOUNT JACKSON   REZ1990-0068   B-1   1.12   7,384   GAINESVILLE     MIDDEN   COMPTON ROAD - RECYCLING FACILITY (SUP)   PLN2014-00348   M-1   6.01   38,000   GAINESVILLE     MOUNT JACKSON   PLN2007-00274   O(F)   0.87   26,983   GAINESVILLE     MOUNT JACKSON   PLN2007-00274   O(F)   0.87   26,983   GAINESVILLE     MOUNT JACKSON   REZ1998-0002   B-1   3.70   24,189   GAINESVILLE     MOUNT JACKSON   REZ1997-0004   B-1   100.25   1,132,560   GAINESVILLE     MOUNT JACKSON   REZ1997-0004   B-1	LINCH GROUP	REZ1988-0076	O(L)	1.71	11,163	GAINESVILLE
MARKET CENTER - LAND BAY 3         PLN2014-00214         PMD         5.02         86,264         GAINESVILLE           MARKET CENTER AT HAYMARKET PAD SITE         PLN2008-00680         PMD         1.02         16,582         GAINESVILLE           MIDWOOD         PLN2003-00162         PBD         6.95         68,117         GAINESVILLE           MIDWOOD CENTER         PLN2003-00108         PBD         19.97         195,723         GAINESVILLE           MOUNT JACKSON         REZ1990-0068         B-1         1.12         7,384         GAINESVILLE           DIC COMPTON ROAD - RECYCLING FACILITY (SUP)         PLN2014-00348         M-1         6.01         38,000         GAINESVILLE           DIC CHARD GLEN REZONING         PLN2007-00274         O(F)         0.87         26,983         GAINESVILLE           SIXTY SIX COMMERCE CENTER         PLN2003-00093         M-1         2.07         16,907         GAINESVILLE           SOMERSET         REZ1998-0002         B-1         3.70         24,189         GAINESVILLE           SOUTHVIEW         REZ1997-0004         B-1         100.25         1,132,560         GAINESVILLE	LINDEN	REZ1987-0015	M-2	17.42	142,283	GAINESVILLE
MARKET CENTER AT HAYMARKET PAD SITE         PLN2008-00680         PMD         1.02         16,582         GAINESVILLE           MIDWOOD         PLN2003-00162         PBD         6.95         68,117         GAINESVILLE           MIDWOOD CENTER         PLN2003-00108         PBD         19.97         195,723         GAINESVILLE           MOUNT JACKSON         REZ1990-0068         B-1         1.12         7,384         GAINESVILLE           DLD COMPTON ROAD - RECYCLING FACILITY (SUP)         PLN2014-00348         M-1         6.01         38,000         GAINESVILLE           DRCHARD GLEN REZONING         PLN2007-00274         O(F)         0.87         26,983         GAINESVILLE           SIXTY SIX COMMERCE CENTER         PLN2003-00093         M-1         2.07         16,907         GAINESVILLE           SOMERSET         REZ1998-0002         B-1         3.70         24,189         GAINESVILLE           SOUTHVIEW         REZ1997-0004         B-1         100.25         1,132,560         GAINESVILLE	LINDEN	REZ1987-0015	O(L)	9.29	60,701	GAINESVILLE
MIDWOOD         PLN2003-00162         PBD         6.95         68,117         GAINESVILLE           MIDWOOD CENTER         PLN2003-00108         PBD         19.97         195,723         GAINESVILLE           MOUNT JACKSON         REZ1990-0068         B-1         1.12         7,384         GAINESVILLE           DLD COMPTON ROAD - RECYCLING FACILITY (SUP)         PLN2014-00348         M-1         6.01         38,000         GAINESVILLE           DRCHARD GLEN REZONING         PLN2007-00274         O(F)         0.87         26,983         GAINESVILLE           SIXTY SIX COMMERCE CENTER         PLN2003-00093         M-1         2.07         16,907         GAINESVILLE           SOMERSET         REZ1998-0002         B-1         3.70         24,189         GAINESVILLE           SOUTHVIEW         REZ1997-0004         B-1         100.25         1,132,560         GAINESVILLE	MARKET CENTER - LAND BAY 3	PLN2014-00214	PMD	5.02	86,264	GAINESVILLE
MIDWOOD CENTER         PLN2003-00108         PBD         19.97         195,723         GAINESVILLE           MOUNT JACKSON         REZ1990-0068         B-1         1.12         7,384         GAINESVILLE           DLD COMPTON ROAD - RECYCLING FACILITY (SUP)         PLN2014-00348         M-1         6.01         38,000         GAINESVILLE           DRCHARD GLEN REZONING         PLN2007-00274         O(F)         0.87         26,983         GAINESVILLE           SIXTY SIX COMMERCE CENTER         PLN2003-00093         M-1         2.07         16,907         GAINESVILLE           GOMERSET         REZ1998-0002         B-1         3.70         24,189         GAINESVILLE           SOUTHVIEW         REZ1997-0004         B-1         100.25         1,132,560         GAINESVILLE	MARKET CENTER AT HAYMARKET PAD SITE	PLN2008-00680	PMD	1.02	16,582	GAINESVILLE
MOUNT JACKSON         REZ1990-0068         B-1         1.12         7,384         GAINESVILLE           OLD COMPTON ROAD - RECYCLING FACILITY (SUP)         PLN2014-00348         M-1         6.01         38,000         GAINESVILLE           DRCHARD GLEN REZONING         PLN2007-00274         O(F)         0.87         26,983         GAINESVILLE           SIXTY SIX COMMERCE CENTER         PLN2003-00093         M-1         2.07         16,907         GAINESVILLE           SOMERSET         REZ1998-0002         B-1         3.70         24,189         GAINESVILLE           SOUTHVIEW         REZ1997-0004         B-1         100.25         1,132,560         GAINESVILLE	MIDWOOD	PLN2003-00162	PBD	6.95	68,117	GAINESVILLE
OLD COMPTON ROAD - RECYCLING FACILITY (SUP)         PLN2014-00348         M-1         6.01         38,000         GAINESVILLE           ORCHARD GLEN REZONING         PLN2007-00274         O(F)         0.87         26,983         GAINESVILLE           SIXTY SIX COMMERCE CENTER         PLN2003-00093         M-1         2.07         16,907         GAINESVILLE           SOMERSET         REZ1998-0002         B-1         3.70         24,189         GAINESVILLE           SOUTHVIEW         REZ1997-0004         B-1         100.25         1,132,560         GAINESVILLE	MIDWOOD CENTER	PLN2003-00108	PBD	19.97	195,723	GAINESVILLE
ORCHARD GLEN REZONING         PLN2007-00274         O(F)         0.87         26,983         GAINESVILLE           SIXTY SIX COMMERCE CENTER         PLN2003-00093         M-1         2.07         16,907         GAINESVILLE           SOMERSET         REZ1998-0002         B-1         3.70         24,189         GAINESVILLE           SOUTHVIEW         REZ1997-0004         B-1         100.25         1,132,560         GAINESVILLE	MOUNT JACKSON	REZ1990-0068	B-1	1.12	7,384	GAINESVILLE
SIXTY SIX COMMERCE CENTER         PLN2003-00093         M-1         2.07         16,907         GAINESVILLE           SOMERSET         REZ1998-0002         B-1         3.70         24,189         GAINESVILLE           SOUTHVIEW         REZ1997-0004         B-1         100.25         1,132,560         GAINESVILLE	OLD COMPTON ROAD - RECYCLING FACILITY (SUP)	PLN2014-00348	M-1	6.01	38,000	GAINESVILLE
SOMERSET         REZ1998-0002         B-1         3.70         24,189         GAINESVILLE           SOUTHVIEW         REZ1997-0004         B-1         100.25         1,132,560         GAINESVILLE	ORCHARD GLEN REZONING	PLN2007-00274	O(F)	0.87	26,983	GAINESVILLE
<b>SOUTHVIEW</b> REZ1997-0004 B-1 100.25 1,132,560 GAINESVILLE	SIXTY SIX COMMERCE CENTER	PLN2003-00093	M-1	2.07	16,907	GAINESVILLE
	SOMERSET	REZ1998-0002	B-1	3.70	24,189	GAINESVILLE
THE VILLAGE AT HEATHCOTE MEDICAL OFFICE REZ2017-00025 PBD 14.66 35,000 GAINESVILLE	SOUTHVIEW	REZ1997-0004	B-1	100.25	1,132,560	GAINESVILLE
	THE VILLAGE AT HEATHCOTE MEDICAL OFFICE	REZ2017-00025	PBD	14.66	35,000	GAINESVILLE
/ILLAGE PLACE         PLN2002-00139         PMD         40.72         650,200         GAINESVILLE	VILLAGE PLACE	PLN2002-00139	PMD	40.72	650,200	GAINESVILLE
VESTMARKET         REZ1988-0081         B-1         32.77         214,118         GAINESVILLE	WESTMARKET	REZ1988-0081	B-1	32.77	214,118	GAINESVILLE
<b>WHEELER</b> REZ1958-0043 B-1 17.32 118,135 GAINESVILLE	WHEELER	REZ1958-0043	B-1	17.32	118,135	GAINESVILLE
WHEELER SMITH WOOD SOLITE         REZ1969-0021         M-1         192.22         1,569,998         GAINESVILLE	WHEELER SMITH WOOD SOLITE	REZ1969-0021	M-1	192.22	1,569,998	GAINESVILLE

APOLLO ENTERPRISES, LLC         REZ2016-00018         B-1         2.06         16,800           APOLLO ENTERPRISES, LLC         REZ2016-00018         M-2         6.16         50,312           CENTREPOINTE         REZ1991-0016         PBD         1.50         14,702           COUNTY CENTER         PLN2000-00132         PMD         5.11         83,472           DALE CITY RPC         REZ1969-0018         RPC         136,96         939,393           DALE CITY RPC (Glendale Church)         REZ1968-0001         RPC         2.83         32,338           DALE CITY RPC (Korean Baptist)         REZ1969-0018         RPC         4.03         46,079           DUVALL         REZ1984-0021         B-1         1.34         8,756           ELM FARM         REZ1972-0024         O(H)         20,97         342,492           ELM FARM         REZ1973-0025         B-1         4.89         31,960           GARBER         REZ1973-0024         O(H)         25,04         409,019           GILBERT         REZ1994-0003         O(L)         1.29         8,429           HOLLIS         REZ1985-0004         O(L)         1.04         6,823           HYLTON CHAPEL         REZ1980-0003         B-1         3.	eet <sup>3</sup> District <sup>4</sup>	Remaining Square Feet <sup>3</sup>	Remaining Acreage <sup>2</sup>	Zone	Case Number	Case Name 1
CENTREPOINTE         REZ1991-0016         PBD         1.50         14,702           COUNTY CENTER         PLN2000-00132         PMD         5.11         83,472           DALE CITY RPC         REZ1969-0018         RPC         136,96         939,393           DALE CITY RPC (Idendale Church)         REZ1969-0018         RPC         4.03         26,079           DUVALL         REZ1984-0021         B-1         1.34         8,756           ELM FARM         REZ1984-0021         B-1         1.34         8,756           ELM FARM         REZ1972-0024         O(H)         20.97         342,492           ELROD (Neabsco Common)         REZ1973-0025         B-1         4.89         31,960           GARBER         REZ1984-0021         B-1         4.89         31,960           GARBER         REZ1984-0033         O(L)         1.29         8,429           HOLLIS         REZ1985-0004         O(L)         1.04         6,823           HYLTON CHAPEL         REZ1987-0033         B-1         3.56         23,261           LORAINE E, SELECMAN - WALNUT GROVE         REZ1985-0074         B-1         1,7.77         116,109           MASEY         REZ1985-0004         O(L)         3.30 <t< td=""><td>NEABSCO</td><td>16,800</td><td>2.06</td><td>B-1</td><td>REZ2016-00018</td><td>APOLLO ENTERPRISES, LLC</td></t<>	NEABSCO	16,800	2.06	B-1	REZ2016-00018	APOLLO ENTERPRISES, LLC
COUNTY CENTER         PLN2000-00132         PMD         5.11         83,472           DALE CITY RPC         REZ1969-0018         RPC         136.96         939,393           DALE CITY RPC (Glendale Church)         REZ1968-0001         RPC         2.83         32,338           DALE CITY RPC (Korean Baptist)         REZ1969-0018         RPC         4.03         46,079           DUVALL         REZ1974         0024         O(H)         20.97         32,492           ELM FARM         REZ1972-0024         O(H)         20.97         31,960           ELROD (Neabsco Common)         REZ1973-0025         B-1         4.89         31,960           GARBER         REZ1974-0033         O(L)         1.29         8,429           BOLLIS         REZ1985-0004         O(L)         1.04         6,823           HYLTON CHAPEL         REZ1986-0004         O(L)         1.04         6,823           LONG MCGLOTHLIN         REZ1989-00074         B-1         3.56         23,261           LORAINE E. SELECMAN - WALNUT GROVE         REZ1989-0074         B-1         17.77         116,109           MAPLED LE STORAGE CENTER         SUP2018-0009         RPC         4.48         124,445           MASSEY         REZ1989	NEABSCO	50,312	6.16	M-2	REZ2016-00018	APOLLO ENTERPRISES, LLC
DALE CITY RPC         REZ1969-0018         RPC         136.96         939,393           DALE CITY RPC (Glendale Church)         REZ1968-0001         RPC         2.83         32,338           DALE CITY RPC (Korean Baptist)         REZ1969-0018         RPC         4.03         46,079           DUVALL         REZ1978-0021         B-1         1.34         8,756           ELM FARM         REZ1972-0024         O(H)         20.97         324,2492           ELROD (Neabsco Common)         REZ1973-0025         B-1         4.89         31,960           GARBER         REZ1973-0024         O(H)         25.04         409,019           GILBERT         REZ1974-0033         O(L)         1.29         8,429           HOLLIS         REZ1985-0004         O(L)         1.04         6,823           HYLTON CHAPEL         REZ1987-0033         B-1         3.56         23,261           LONG MCGLOTHLIN         REZ1989-0001         B-1         1.77         116,109           MAPLEDLE STORAGE CENTER         SUP2018-0009         RPC         4.48         124,445           MASSEY         REZ1983-0001         O(L)         3.30         21,540           NEABSCO COMMON PROFFER AMENDMENT         PLN2009-00554         O(	NEABSCO	14,702	1.50	PBD	REZ1991-0016	CENTREPOINTE
DALE CITY RPC (Glendale Church)         REZ1968-0001         RPC         2.83         32,338           DALE CITY RPC (Korean Baptist)         REZ1969-0018         RPC         4.03         46,079           DUVALL         REZ1984-0021         B-1         1.34         8,756           ELM FARM         REZ1972-0024         O(H)         20.97         342,492           ELROD (Neabsco Common)         REZ1973-0025         B-1         4.89         31,960           GARBER         REZ1973-0024         O(H)         25.04         409,019           GILBERT         REZ1974-0033         O(L)         1.29         8,429           HOLLIS         REZ1985-0004         O(L)         1.04         6,823           HYLTON CHAPEL         REZ1987-0033         B-1         3.56         23,261           LONG MCGLOTHLIN         REZ1987-0033         B-1         9.34         61,028           LORAINE E. SELECMAN - WALNUT GROVE         REZ1989-0074         B-1         17.77         116,109           MAPLEDLE STORAGE CENTER         SUP2018-0009         RPC         4.48         124,445           MASSEY         REZ1983-0001         O(L)         3.30         21,540           NEABSCO COMMON PROFFER AMENDMENT         PLX2009-00554 </td <td>NEABSCO</td> <td>83,472</td> <td>5.11</td> <td>PMD</td> <td>PLN2000-00132</td> <td>COUNTY CENTER</td>	NEABSCO	83,472	5.11	PMD	PLN2000-00132	COUNTY CENTER
DALE CITY RPC (Korean Baptist)         REZ1969-0018         RPC         4.03         46,079           DUVALL         REZ1984-0021         B-1         1.34         8,756           ELM FARM         REZ1972-0024         O(H)         20.97         342,492           ELROD (Neabsco Common)         REZ1973-0025         B-1         4.89         31,960           GARBER         REZ1973-0024         O(H)         25.04         409,019           GILBERT         REZ1974-0033         O(L)         1.29         8429           HOLLIS         REZ1985-0004         O(L)         1.04         6,823           HYLTON CHAPEL         REZ1987-0033         B-1         3.56         23,261           LONG MCGLOTHLIN         REZ1987-0033         B-1         9.34         61,028           LORAINE E. SELECMAN - WALNUT GROVE         REZ1987-0033         B-1         17.77         116,109           MAPLEDLE STORAGE CENTER         SUP2018-0009         RPC         4.48         124,445           MASSEY         REZ1983-0001         O(L)         3.30         21,540           NEABSCO COMMON PROFFER AMENDMENT         PLN2009-00554         O(H)         5.35         204,600           PRINCE WILLIAM TOWN CENTER ADDITION         PLN2001-0	NEABSCO*	939,393	136.96	RPC	REZ1969-0018	DALE CITY RPC
DUVALL         REZ1984-0021         B-1         1.34         8,756           ELM FARM         REZ1972-0024         O(H)         20.97         342,492           ELROD (Neabsco Common)         REZ1973-0025         B-1         4.89         31,960           GARBER         REZ1973-0024         O(H)         25.04         409,019           GILBERT         REZ1974-0033         O(L)         1.29         8,429           HOLLIS         REZ1985-0004         O(L)         1.04         6,823           HYLTON CHAPEL         REZ1984-0001         B-1         3.56         23,261           LONG MCGLOTHLIN         REZ1987-0033         B-1         9.34         61,028           LORAINE E. SELECMAN - WALNUT GROVE         REZ1989-0074         B-1         17.77         116,109           MAPLEDLE STORAGE CENTER         SUP2018-00009         RPC         4.48         124,445           MASSEY         REZ1983-0001         O(L)         3.30         21,540           NEABSCO COMMON PROFFER AMENDMENT         PLN2009-00554         O(H)         5.35         204,600           PRINCE WILLIAM TOWN CENTER ADDITION         PLN2001-00100         O(M)         3.17         44,000           REDDING         REZ1993-0016 <t< td=""><td>NEABSCO</td><td>32,338</td><td>2.83</td><td>RPC</td><td>REZ1968-0001</td><td>DALE CITY RPC (Glendale Church)</td></t<>	NEABSCO	32,338	2.83	RPC	REZ1968-0001	DALE CITY RPC (Glendale Church)
ELM FARM         REZ1972-0024         O(H)         20.97         342,492           ELROD (Neabsco Common)         REZ1973-0025         B-1         4.89         31,960           GARBER         REZ1973-0024         O(H)         25.04         409,019           GILBERT         REZ1974-0033         O(L)         1.29         8,429           HOLLIS         REZ1985-0004         O(L)         1.04         6,823           HYLTON CHAPEL         REZ1984-0001         B-1         3.56         23,261           LONG MCGLOTHLIN         REZ1987-0033         B-1         9.34         61,028           LORAINE E. SELECMAN - WALNUT GROVE         REZ1989-0074         B-1         17.77         116,109           MASSEY         REZ1983-0009         RPC         4.48         124,445           MASSEY         REZ1983-00001         O(L)         3.30         21,540           PRINCE WILLIAM TOWN CENTER ADDITION         PLN2009-00554         O(H)         5.35         204,600           PRINCE WILLIAM TOWN CENTER ADDITION         REZ1973-0016         B-1         2.52         16,466           REDDING         REZ1993-0014         B-1         4.48         29,272           THE WARTIME MUSEUM (Museum Area)         PLN2010-00379 <td>NEABSCO</td> <td>46,079</td> <td>4.03</td> <td>RPC</td> <td>REZ1969-0018</td> <td>DALE CITY RPC (Korean Baptist)</td>	NEABSCO	46,079	4.03	RPC	REZ1969-0018	DALE CITY RPC (Korean Baptist)
ELROD (Neabsco Common)         REZ1973-0025         B-1         4.89         31,960           GARBER         REZ1973-0024         O(H)         25.04         409,019           GILBERT         REZ1974-0033         O(L)         1.29         8,429           HOLLIS         REZ1985-0004         O(L)         1.04         6,823           HYLTON CHAPEL         REZ1985-0004         O(L)         1.04         6,823           LONG MCGLOTHLIN         REZ1987-0033         B-1         9.34         61,028           LORAINE E. SELECMAN - WALNUT GROVE         REZ1987-0033         B-1         17.77         116,109           MAPLEDLE STORAGE CENTER         SUP2018-00009         RPC         4.48         124,445           MASSEY         REZ1983-0001         O(L)         3.30         21,540           NEABSCO COMMON PROFFER AMENDMENT         PLN2009-00554         O(H)         5.35         204,600           PRINCE WILLIAM TOWN CENTER ADDITION         PLN2001-00100         O(M)         3.17         44,000           REDING         REZ1973-0016         B-1         4.48         29,272           THE WARTIME MUSEUM (Museum Area)         PLN2010-00379         RPC         93.70         100,000           TOWN CROSSING         <	NEABSCO	8,756	1.34	B-1	REZ1984-0021	DUVALL
GARBER         REZ1973-0024         O(H)         25.04         409,019           GILBERT         REZ1974-0033         O(L)         1.29         8,429           HOLLIS         REZ1985-0004         O(L)         1.04         6,823           HYLTON CHAPEL         REZ1994-0001         B-1         3.56         23,261           LONG MCGLOTHLIN         REZ1987-0033         B-1         9.34         61,028           LORAINE E. SELECMAN - WALNUT GROVE         REZ1989-0074         B-1         17.77         116,109           MAPLEDLE STORAGE CENTER         SUP2018-00009         RPC         4.48         124,445           MASSEY         REZ1983-0001         O(L)         3.30         21,540           NEABSCO COMMON PROFFER AMENDMENT         PLN2009-00554         O(H)         5.35         204,600           PRINCE WILLIAM TOWN CENTER ADDITION         PLN2001-00100         O(M)         3.17         44,000           REDDING         REZ1973-0016         B-1         2.52         16,466           RIDGEFIELD VILLAGE         REZ1999-0024         B-1         4.48         29,272           THE WARTIME MUSEUM (Museum Area)         PLN2010-00379         RPC         93.70         100,000           TOWN CROSSING	NEABSCO	342,492	20.97	O(H)	REZ1972-0024	ELM FARM
GILBERT         REZ1974-0033         O(L)         1.29         8,429           HOLLIS         REZ1985-0004         O(L)         1.04         6,823           HYLTON CHAPEL         REZ1994-0001         B-1         3.56         23,261           LONG MCGLOTHLIN         REZ1987-0033         B-1         9.34         61,028           LORAINE E. SELECMAN - WALNUT GROVE         REZ1989-0074         B-1         17.77         116,109           MAPLEDLE STORAGE CENTER         SUP2018-00009         RPC         4.48         124,445           MASSEY         REZ1983-0001         O(L)         3.30         21,540           NEABSCO COMMON PROFFER AMENDMENT         PLN2009-00554         O(H)         5.35         204,600           PRINCE WILLIAM TOWN CENTER ADDITION         PLN2001-00100         O(M)         3.17         44,000           REDDING         REZ1997-0016         B-1         2.52         16,466           RIDGEFIELD VILLAGE         REZ1999-0024         B-1         4.48         29,272           THE WARTIME MUSEUM (Museum Area)         PLN2010-00379         RPC         93.70         100,000           TOWN CROSSING         REZ1984-0024         M-2         3.35         27,385           WEBSTERS LANDING DAYCARE (S	NEABSCO*	31,960	4.89	B-1	REZ1973-0025	ELROD (Neabsco Common)
HOLLIS         REZ1985-0004         O(L)         1.04         6,823           HYLTON CHAPEL         REZ1994-0001         B-1         3.56         23,261           LONG MCGLOTHLIN         REZ1987-0033         B-1         9.34         61,028           LORAINE E. SELECMAN - WALNUT GROVE         REZ1989-0074         B-1         17.77         116,109           MAPLEDLE STORAGE CENTER         SUP2018-00009         RPC         4.48         124,445           MASSEY         REZ1983-0001         O(L)         3.30         21,540           NEABSCO COMMON PROFFER AMENDMENT         PLN2009-00554         O(H)         5.35         204,600           PRINCE WILLIAM TOWN CENTER ADDITION         PLN2001-00100         O(M)         3.17         44,000           REDDING         REZ1973-0016         B-1         2.52         16,466           RIDGEFIELD VILLAGE         REZ1999-0024         B-1         4.48         29,272           THE WARTIME MUSEUM (Museum Area)         PLN2010-00379         RPC         93.70         100,000           TOWN CROSSING         REZ1984-0024         M-2         3.35         27,385           WEBSTERS LANDING DAYCARE (SUP)         SUP2017-00001         R-4         2.55         10,000	NEABSCO	409,019	25.04	O(H)	REZ1973-0024	GARBER
HYLTON CHAPEL         REZ1994-0001         B-1         3.56         23,261           LONG MCGLOTHLIN         REZ1987-0033         B-1         9.34         61,028           LORAINE E. SELECMAN - WALNUT GROVE         REZ1989-0074         B-1         17.77         116,109           MAPLEDLE STORAGE CENTER         SUP2018-00009         RPC         4.48         124,445           MASSEY         REZ1983-0001         O(L)         3.30         21,540           NEABSCO COMMON PROFFER AMENDMENT         PLN2009-00554         O(H)         5.35         204,600           PRINCE WILLIAM TOWN CENTER ADDITION         PLN2001-00100         O(M)         3.17         44,000           REDDING         REZ1973-0016         B-1         2.52         16,466           RIDGEFIELD VILLAGE         REZ1999-0024         B-1         4.48         29,272           THE WARTIME MUSEUM (Museum Area)         PLN2010-00379         RPC         93.70         100,000           TOWN CROSSING         REZ1989-0101         B-1         8.45         55,186           UPTON FOREST         REZ1984-0024         M-2         3.35         27,385           WEBSTERS LANDING DAYCARE (SUP)         SUP2017-00001         R-4         2.55         10,000	NEABSCO	8,429	1.29	O(L)	REZ1974-0033	GILBERT
LONG MCGLOTHLIN         REZ1987-0033         B-1         9.34         61,028           LORAINE E. SELECMAN - WALNUT GROVE         REZ1989-0074         B-1         17.77         116,109           MAPLEDLE STORAGE CENTER         SUP2018-00009         RPC         4.48         124,445           MASSEY         REZ1983-0001         O(L)         3.30         21,540           NEABSCO COMMON PROFFER AMENDMENT         PLN2009-00554         O(H)         5.35         204,600           PRINCE WILLIAM TOWN CENTER ADDITION         PLN2001-00100         O(M)         3.17         44,000           REDDING         REZ1973-0016         B-1         2.52         16,466           RIDGEFIELD VILLAGE         REZ1999-0024         B-1         4.48         29,272           THE WARTIME MUSEUM (Museum Area)         PLN2010-00379         RPC         93.70         100,000           TOWN CROSSING         REZ1989-0101         B-1         8.45         55,186           UPTON FOREST         REZ1984-0024         M-2         3.35         27,385           WEBSTERS LANDING DAYCARE (SUP)         SUP2017-00001         R-4         2.55         10,000	NEABSCO	6,823	1.04	O(L)	REZ1985-0004	HOLLIS
LORAINE E. SELECMAN - WALNUT GROVE         REZ1989-0074         B-1         17.77         116,109           MAPLEDLE STORAGE CENTER         SUP2018-00009         RPC         4.48         124,445           MASSEY         REZ1983-0001         O(L)         3.30         21,540           NEABSCO COMMON PROFFER AMENDMENT         PLN2009-00554         O(H)         5.35         204,600           PRINCE WILLIAM TOWN CENTER ADDITION         PLN2001-00100         O(M)         3.17         44,000           REDDING         REZ1973-0016         B-1         2.52         16,466           RIDGEFIELD VILLAGE         REZ1999-0024         B-1         4.48         29,272           THE WARTIME MUSEUM (Museum Area)         PLN2010-00379         RPC         93.70         100,000           TOWN CROSSING         REZ1989-0101         B-1         8.45         55,186           UPTON FOREST         REZ1984-0024         M-2         3.35         27,385           WEBSTERS LANDING DAYCARE (SUP)         SUP2017-00001         R-4         2.55         10,000	NEABSCO	23,261	3.56	B-1	REZ1994-0001	HYLTON CHAPEL
MAPLEDLE STORAGE CENTER         SUP2018-00009         RPC         4.48         124,445           MASSEY         REZ1983-0001         O(L)         3.30         21,540           NEABSCO COMMON PROFFER AMENDMENT         PLN2009-00554         O(H)         5.35         204,600           PRINCE WILLIAM TOWN CENTER ADDITION         PLN2001-00100         O(M)         3.17         44,000           REDDING         REZ1973-0016         B-1         2.52         16,466           RIDGEFIELD VILLAGE         REZ1999-0024         B-1         4.48         29,272           THE WARTIME MUSEUM (Museum Area)         PLN2010-00379         RPC         93.70         100,000           TOWN CROSSING         REZ1989-0101         B-1         8.45         55,186           UPTON FOREST         REZ1984-0024         M-2         3.35         27,385           WEBSTERS LANDING DAYCARE (SUP)         SUP2017-00001         R-4         2.55         10,000	NEABSCO	61,028	9.34	B-1	REZ1987-0033	LONG MCGLOTHLIN
MASSEY         REZ1983-0001         O(L)         3.30         21,540           NEABSCO COMMON PROFFER AMENDMENT         PLN2009-00554         O(H)         5.35         204,600           PRINCE WILLIAM TOWN CENTER ADDITION         PLN2001-00100         O(M)         3.17         44,000           REDDING         REZ1973-0016         B-1         2.52         16,466           RIDGEFIELD VILLAGE         REZ1999-0024         B-1         4.48         29,272           THE WARTIME MUSEUM (Museum Area)         PLN2010-00379         RPC         93.70         100,000           TOWN CROSSING         REZ1989-0101         B-1         8.45         55,186           UPTON FOREST         REZ1984-0024         M-2         3.35         27,385           WEBSTERS LANDING DAYCARE (SUP)         SUP2017-00001         R-4         2.55         10,000	NEABSCO	116,109	17.77	B-1	REZ1989-0074	LORAINE E. SELECMAN - WALNUT GROVE
NEABSCO COMMON PROFFER AMENDMENT         PLN2009-00554         O(H)         5.35         204,600           PRINCE WILLIAM TOWN CENTER ADDITION         PLN2001-00100         O(M)         3.17         44,000           REDDING         REZ1973-0016         B-1         2.52         16,466           RIDGEFIELD VILLAGE         REZ1999-0024         B-1         4.48         29,272           THE WARTIME MUSEUM (Museum Area)         PLN2010-00379         RPC         93.70         100,000           TOWN CROSSING         REZ1989-0101         B-1         8.45         55,186           UPTON FOREST         REZ1984-0024         M-2         3.35         27,385           WEBSTERS LANDING DAYCARE (SUP)         SUP2017-00001         R-4         2.55         10,000	NEABSCO	124,445	4.48	RPC	SUP2018-00009	MAPLEDLE STORAGE CENTER
PRINCE WILLIAM TOWN CENTER ADDITION         PLN2001-00100         O(M)         3.17         44,000           REDDING         REZ1973-0016         B-1         2.52         16,466           RIDGEFIELD VILLAGE         REZ1999-0024         B-1         4.48         29,272           THE WARTIME MUSEUM (Museum Area)         PLN2010-00379         RPC         93.70         100,000           TOWN CROSSING         REZ1989-0101         B-1         8.45         55,186           UPTON FOREST         REZ1984-0024         M-2         3.35         27,385           WEBSTERS LANDING DAYCARE (SUP)         SUP2017-00001         R-4         2.55         10,000	NEABSCO	21,540	3.30	O(L)	REZ1983-0001	MASSEY
REDDING         REZ1973-0016         B-1         2.52         16,466           RIDGEFIELD VILLAGE         REZ1999-0024         B-1         4.48         29,272           THE WARTIME MUSEUM (Museum Area)         PLN2010-00379         RPC         93.70         100,000           TOWN CROSSING         REZ1989-0101         B-1         8.45         55,186           UPTON FOREST         REZ1984-0024         M-2         3.35         27,385           WEBSTERS LANDING DAYCARE (SUP)         SUP2017-00001         R-4         2.55         10,000	NEABSCO	204,600	5.35	O(H)	PLN2009-00554	NEABSCO COMMON PROFFER AMENDMENT
RIDGEFIELD VILLAGE         REZ1999-0024         B-1         4.48         29,272           THE WARTIME MUSEUM (Museum Area)         PLN2010-00379         RPC         93.70         100,000           TOWN CROSSING         REZ1989-0101         B-1         8.45         55,186           UPTON FOREST         REZ1984-0024         M-2         3.35         27,385           WEBSTERS LANDING DAYCARE (SUP)         SUP2017-00001         R-4         2.55         10,000	NEABSCO	44,000	3.17	O(M)	PLN2001-00100	PRINCE WILLIAM TOWN CENTER ADDITION
THE WARTIME MUSEUM (Museum Area)         PLN2010-00379         RPC         93.70         100,000           TOWN CROSSING         REZ1989-0101         B-1         8.45         55,186           UPTON FOREST         REZ1984-0024         M-2         3.35         27,385           WEBSTERS LANDING DAYCARE (SUP)         SUP2017-00001         R-4         2.55         10,000	NEABSCO	16,466	2.52	B-1	REZ1973-0016	REDDING
TOWN CROSSING         REZ1989-0101         B-1         8.45         55,186           UPTON FOREST         REZ1984-0024         M-2         3.35         27,385           WEBSTERS LANDING DAYCARE (SUP)         SUP2017-00001         R-4         2.55         10,000	NEABSCO	29,272	4.48	B-1	REZ1999-0024	RIDGEFIELD VILLAGE
UPTON FOREST         REZ1984-0024         M-2         3.35         27,385           WEBSTERS LANDING DAYCARE (SUP)         SUP2017-00001         R-4         2.55         10,000	NEABSCO	100,000	93.70	RPC	PLN2010-00379	THE WARTIME MUSEUM (Museum Area)
WEBSTERS LANDING DAYCARE (SUP)         SUP2017-00001         R-4         2.55         10,000	NEABSCO	55,186	8.45	B-1	REZ1989-0101	TOWN CROSSING
·	NEABSCO	27,385	3.35	M-2	REZ1984-0024	UPTON FOREST
WILLIAMS PE71087 0008 O(L) 1.06 12.701	NEABSCO	10,000	2.55	R-4	SUP2017-00001	WEBSTERS LANDING DAYCARE (SUP)
VILLIANS (L2 1907-0000 O(L) 1.90 12,791	NEABSCO	12,791	1.96	O(L)	REZ1987-0008	WILLIAMS
<b>ANDERSON</b> REZ1971-0009 M-2 32.91 268,792	OCCOQUAN	268,792	32.91	M-2	REZ1971-0009	ANDERSON
APOSTOLIC CHURCH INTERNATIONALPLN2014-00276O(M)7.6830,000	OCCOQUAN	30,000	7.68	O(M)	PLN2014-00276	APOSTOLIC CHURCH INTERNATIONAL

Case Name 1	Case Number	Zone	Remaining Acreage <sup>2</sup>	Remaining Square Feet <sup>3</sup>	District <sup>4</sup>
APPLE FEDERAL CREDIT UNION (SUP)	PLN2013-00144	B-1	1.67	3,800	OCCOQUAN
CATON'S CROSSING	PLN2009-00339	PMD	12.24	199,948	OCCOQUAN
CLARKE ELECTRICAL	REZ1990-0038	M-2	1.33	10,898	OCCOQUAN
DAVIS	REZ1973-0013	B-1	1.23	8,038	OCCOQUAN
DAVIS FORD HORNER LLC	REZ1997-0041	B-1	2.68	17,511	OCCOQUAN
ENGLISH OAKS II COMMERCE CENTER	PLN2007-00146	O(M)	9.86	96,629	OCCOQUAN
GARBER PROPERTY	PLN2000-00055	B-1	2.04	13,329	OCCOQUAN
GLEATON	REZ1976-0003	B-1	18.31	119,638	OCCOQUAN
GORDON	REZ1968-0025	M-1	28.99	236,776	OCCOQUAN
J. MANLEY GARBER	REZ1975-0016	B-1	1.18	7,710	OCCOQUAN
KAZOBIE LP	REZ1987-0053	B-1	3.53	23,079	OCCOQUAN
KINCHELOE	REZ1983-0009	B-1	1.73	11,333	OCCOQUAN
LAKE POINT OFFICE PARK	REZ1995-0014	B-1	15.41	100,685	OCCOQUAN
LAKE RIDGE RPC (3431 Commission Court)	REZ1971-0030	O(M)	3.94	38,639	OCCOQUAN
LONGPOINTE	PLN2014-00097	PMD	16.70	417,900	OCCOQUAN
OHS	REZ1985-0027	O(L)	0.35	2,272	OCCOQUAN
OLD BRIDGE ESTATES	REZ1987-0074	B-2	2.13	10,438	OCCOQUAN
PANERA DRIVE-THROUGH ON PW PARKWAY	SUP2018-00004	PBD	1.05	4,500	OCCOQUAN
PARK CENTER NORTH	REZ1990-0037	PBD	43.07	422,145	OCCOQUAN
POTOMAC CORNER CENTER	REZ2016-00027	B-1	3.76	29,400	OCCOQUAN
PRINCE WILLIAM COMMONS	PLN2000-00118	PBD	18.84	184,691	OCCOQUAN
PRINCE WILLIAM PARKWAY DEVELOPMENT	REZ2015-20013	B-1	4.19	151,183	OCCOQUAN
RADNOR DEVELOPMENT	REZ1988-0013	PBD	25.77	252,589	OCCOQUAN
REIDS PROSPECT	PLN2000-00041	PMD	13.82	225,805	OCCOQUAN
RIVERSIDE	REZ1989-0076	B-1	1.54	10,034	OCCOQUAN
ROLLINGWOOD CENTER	PLN2004-00160	B-1	1.42	10,000	OCCOQUAN
SHERBROOKE	REZ1986-0002	B-1	1.43	9,353	OCCOQUAN
STAYBRIDGE SUITES - TELEGRAPH ROAD	PLN2008-00328	B-1	2.62	17,105	OCCOQUAN
TELEGRAPH ROAD ASSOCIATES	REZ1987-0077	B-1	9.74	63,641	OCCOQUAN

Case Name 1	Case Number	Zone	Remaining Acreage <sup>2</sup>	Remaining Square Feet <sup>3</sup>	District <sup>4</sup>
TELEGRAPH ROAD ASSOCIATES	REZ1987-0077	M-2	12.33	100,686	OCCOQUAN
THE GLEN	PLN2006-00525	B-1	3.37	22,020	OCCOQUAN
TOWN PLACE SUITES ON SHOPPERS BEST	REZ2016-00012	B-1	3.07	60,394	OCCOQUAN
TRAVERS	REZ1982-0015	B-1	0.61	3,986	OCCOQUAN
TRAVERS	PLN2004-00119	M-2	8.94	72,997	OCCOQUAN
VALUE ENGINEERING	REZ1968-0016	B-1	1.38	9,017	OCCOQUAN
VANTAGE POINTE	PLN2011-00161	B-1	1.03	5,000	OCCOQUAN
WASHINGTON INDUSTRIAL PARK	REZ1985-0063	M-2	7.20	58,806	OCCOQUAN
WEST LAKE RIDGE CONVENIENCE CENTER	REZ1986-0063	B-1	2.66	17,369	OCCOQUAN
WOOD INTERSTATE	REZ1974-0007	B-1	1.49	9,739	OCCOQUAN
AJAY REALTY	PLN2001-00271	M-2	2.99	15,000	POTOMAC
ASHLAND	REZ1997-0034	B-1	16.92	110,555	POTOMAC
BLACKWELL	REZ1995-0057	M-2	3.07	25,097	POTOMAC
CONSEJEROS DE JUDA MONTE DE SION (SUP)	PLN2010-00167	A-1	11.35	29,000	POTOMAC
DALE CITY MOOSE LODGE	SUP2018-00032	A-1	13.96	11,704	POTOMAC
FETLER DRIVE PROPERTY (SUP)	PLN2011-00425	PBD	2.97	79,000	POTOMAC
FIRST MOUNT ZION BAPTIST CHURCH	PLN2013-00373	B-1	8.69	120,000	POTOMAC
GRACE CHRISTIAN CHURCH REZONING	REZ2017-00007	B-1	2.30	15,028	POTOMAC
HYLTON	REZ1971-0034	B-1	13.62	88,993	POTOMAC
JOHNSON WIMSATT (Southbridge Plaza)	REZ1967-0029	B-1	2.53	16,531	POTOMAC
KELLYS RIDGE DEVELOPMENT (EGG)	REZ1990-0080	B-1	0.86	5,592	POTOMAC
MANDERFIELD	REZ1958-0082	B-1	5.22	34,107	POTOMAC
PERS CONSTRUCTION	PLN2003-00051	M-2	2.87	23,478	POTOMAC
POTOMAC SHORES	PLN2015-00399	PMD	193.11	3,700,000	POTOMAC
PRINCE WILLIAM FIVE ASSOCIATES	REZ1975-0001	B-1	27.00	176,418	POTOMAC
PRINCETON WOODS PAD SITE 1	REZ1990-0080	B-1	1.31	8,560	POTOMAC
PRINCETON WOODS SELF-STORAGE ZONE (SUP)	SUP2017-00016	B-1	1.66	105,000	POTOMAC
QUANTICO GATEWAY	PLN2003-00288	B-1	3.83	25,025	POTOMAC
SMITAL CORPORATION	REZ1998-0030	B-1	1.35	8,829	POTOMAC

Case Name 1	Case Number	Zone	Remaining Acreage <sup>2</sup>	Remaining Square Feet <sup>3</sup>	District <sup>4</sup>
SOUTH DUMFRIES - BOCS	REZ1958-0000	B-1	4.85	31,690	POTOMAC
THE CALVERT COMPANY	REZ1986-0062	B-1	8.25	53,900	POTOMAC
TOWNSEND	REZ1972-0030	B-1	8.90	58,153	POTOMAC
TOWNSEND	REZ1980-0003	M-2	54.37	444,055	POTOMAC
VAN BUREN INVESTMENTS	REZ1986-0014	PBD	31.18	305,595	POTOMAC
WICKLIFFE BUSINESS CENTER	REZ1989-0035	M-2	25.66	209,612	POTOMAC
WICKLIFFE VILLAGE	REZ1988-0009	M-2	60.30	492,500	POTOMAC
1120 HORNER RD	REZ1958-0000	B-1	1.32	10,781	WOODBRIDGE
BARRONS GRANT	REZ1995-0008	B-1	1.14	7,419	WOODBRIDGE
BB&T AT NEABSCO MILLS (SUP)	PLN2010-00118	B-1	0.81	2,412	WOODBRIDGE
BELMONT CENTER	REZ1999-0022	PMD	13.14	2,084,225	WOODBRIDGE
BRAXTON	REZ1968-0004	B-1	2.47	16,139	WOODBRIDGE
COWLES NISSAN (SUP)	PLN2014-00120	B-1	1.87	15,991	WOODBRIDGE
DAWSON	REZ1980-0015	B-1	2.20	14,375	WOODBRIDGE
ELROD (Freedom HS)	REZ1973-0025	B-1	14.59	95,323	WOODBRIDGE*
ELROD (Potomac Town Center)	REZ1973-0025	B-1	17.55	114,650	WOODBRIDGE*
FEATHERSTONE IND PARK	REZ1986-0017	M-1	9.88	80,695	WOODBRIDGE
HARVEST LIFE CHANGERS CHURCH (SUP)	PLN2010-00284	B-1	15.54	205,000	WOODBRIDGE
HEPNER	REZ1976-0025	O(L)	0.62	4,083	WOODBRIDGE
HESS	REZ1967-0034	B-1	15.90	103,882	WOODBRIDGE
HYLTON	REZ1964-0017	B-1	2.84	18,559	WOODBRIDGE
I-95 INVESTORS	REZ1993-0011	B-1	1.20	7,860	WOODBRIDGE
JONES	REZ1973-0021	O(L)	2.78	31,788	WOODBRIDGE
KIRCHER	REZ1985-0041	B-1	18.36	119,937	WOODBRIDGE
PATTERSON	REZ1989-0054	B-1	0.94	6,142	WOODBRIDGE
POTOMAC HOSPITAL	PLN2003-00299	O(H)	8.51	80,000	WOODBRIDGE
POTOMAC TOWN CENTER OFFICE REZONING	REZ2017-00003	B-1	2.57	440,000	WOODBRIDGE
POTOMAC TOWN CENTER PMD	REZ2017-00002	PMD	3.85	29,550	WOODBRIDGE
RIPPON CENTER	PLN2009-00022	PMR	0.82	47,000	WOODBRIDGE

Case Name 1	Case Number	Zone	Remaining Acreage <sup>2</sup>	Remaining Square Feet <sup>3</sup>	District <sup>4</sup>
RIVER OAKS	REZ1991-0006	B-1	2.28	14,910	WOODBRIDGE
SCHAEFFER	REZ1971-0020	B-1	1.21	7,932	WOODBRIDGE
SOWER	REZ1972-0037	O(L)	2.01	12,989	WOODBRIDGE
WALTERS	REZ1972-0026	B-1	3.18	20,800	WOODBRIDGE
WILLS	REZ1958-0094	B-1	1.81	11,827	WOODBRIDGE
WOODBRIDGE CLAY AND BELL	REZ1958-0100	B-1	14.42	94,155	WOODBRIDGE
			total 6 + 5.763	total <sup>7</sup> 55.773.131	

#### Notes:

- 1. Case Names ending in "-BOCS" are from the original 1958 BOCS rezonings or later BOCS initiated and approved rezonings. In these instances, the subdivision or project name is the Case Name. Cases with "(SUP)" at the end of the name are special use permits.
- 2. The remaining acreage was determined to be the land available to be developed or the entire zoned area dependent on the zoning case. In some instances, this acreage may reflect only a small amount of the original rezoning or special use permit case. The acreage indicated was calculated by using the County's GIS software.
- 3. The remaining building area was calculated by several different methods. Most zoning cases (primarily older) were calculated by using modified FAR values. These values were adjusted to reflect current trends in development. Other cases use the proffered or conditioned building area amounts, or specific proffered or conditioned FAR values.
- 4. Cases marked with an asterisk (\*) overlap into an adjoining District. The District name indicated contained more of the project area in these instances.
- 5. Dale City RPC undeveloped land was calculated using the FAR of the B-1 zoning district. Dale City consists of multiple zoning cases to include portions of: REZ1968-0001, REZ1969-0018, REZ1975-0014, REZ1999-0017, and REZ1999-0039.
- 6. The total is not the absolute total acreage to be built upon for non-residential purposes. This total represents the total acreage listed in this report containing only major zoning and special use permit cases with structures yet to be built. Many older by-right parcels were not projected.
- 7. The total is not the absolute non-residential building area to be built for non-residential purposes. This total represents the square feet listed in this report containing only major zoning and special use permit cases with structures yet to be built. Many older by-right parcels were not projected.



## **Non-Residential Inventory**



# Rezonings and Special Use Permits Approved by the Board of County Supervisors for Non-Residential Development that Created Additional Non-Residential GFA

1/1/2018 through 12/31/2018

#### Column descriptions:

Case Number - This column indicates the case number attached to the planning case.

Case Name - This column indicates the current name attached to the planning case.

Acreage - This column indicates the amount of non-residential land area in acres.

**Zone** - This column indicates the zoning district of the zoned land.

Total Sq Ft - This column indicates the total gross floor area (GFA) approved by the Board.

Application Type - This column indicates the planning case type, i.e. rezoning (REZ), proffer amendment (PRA), or special use permit (SUP).

Approval Date - This column represents the date the case was approved by the Board.

District - This column indicates the Magisterial District containing the zoning or special use permit case. An "\*" indicates the case is in more than one district.

Table 11

Case Number	Case Name	Acreage	Zone	Total Sq Ft	Approval Date	District
REZ2017-00016	USTA AT INNOVATION (FORMERLY SA GROUP)	46.01	PBD	307,000	2/13/2018	BRENTSVILLE
REZ2017-00020	JAMES MADISON MARKETPLACE	20.18	PBD	208,000	4/10/2018	GAINESVILLE
REZ2018-00003	ASHLAND SQUARE PARCEL B	4.48	M-2	35,000	4/10/2018	POTOMAC
REZ2018-00004	8534 WELLINGTON ROAD REZONING	1.79	O(M)	45,614	5/15/2018	BRENTSVILLE
REZ2017-00024	LIBERIA AVENUE	16.22	B-1	309,600	6/26/2018	COLES
REZ2018-00005	ENGLISH GARDENS	5.73	O(F)	55,000	7/17/2018	COLES
REZ2018-00005	ENGLISH GARDENS	5.92	M/T	45,000	7/17/2018	COLES
REZ2018-00020	ALBRITE INDUSTRIAL ROAD	4.04	M/T	39,890	9/11/2018	BRENTSVILLE
SUP2017-00028	SUBMISSION MINISTRIES & FELLOWSHIP	2.40	A-1	11,400	9/11/2018	BRENTSVILLE
REZ2018-00017	BETHLEHEM ROAD PROFFER AMENDMENT	18.09	M-1	299,837	9/11/2018	GAINESVILLE
SUP2018-00004	PANERA DRIVE-THROUGH ON PRINCE WILLIAM	1.05	PBD	4,500	9/11/2018	OCCOQUAN

# **Non-Residential Inventory**

Case Number	Case Name		Acreage	Zone	Total Sq Ft	Approval Date	District
SUP2019-00006	HARPER'S STATION		8.66	B-1	260,000	11/20/2018	BRENTSVILLE
SUP2018-00009	MAPLEDALE STORAGE CENTER		4.48	RPC	124,445	12/11/2018	NEABSCO
SUP2018-00032	DALE CITY MOOSE LODGE		13.96	A-1	11,704	12/11/2018	POTOMAC
		Totals	153.01		1,756,990		



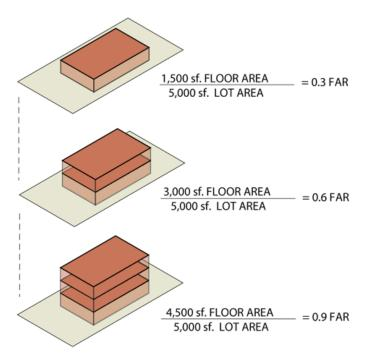
# **Non-Residential Inventory Floor Area Ratio Trends**

Table 12

Long Range Land-Use Districts and FAR Values				
Long-Range Land Use Designation	Allowable FAR	Average FAR (used for calculations)		
CEC	0.5	0.2		
CR	0.1	0.1		
El	0.5	0.25		
FEC	0.5	0.25		
GC	0.4	0.2		
NC	0.3	0.15		
0	0.7	0.3		
RCC	0.4	0.2		
REC	1.3	0.5		
UMU	per plan	0.3		
VMU	per plan	0.18		

Table 13

Zoning Districts and FAR Values				
Zoning District Designation	Allowable FAR	Average FAR (used for calculations)		
B-1	0.4	0.2		
B-2	0.3	0.15		
B-3	0.1	0.1		
M-1	0.5	0.25		
M-2	0.5	0.25		
M/T	0.75	0.3		
O(F)	0.5	0.3		
O(H)	1.25	0.5		
O(L)	0.35	0.2		
O(M)	0.65	0.3		
PBD	0.5	0.3		
PMD	0.75	0.5		
PMR	0.3	0.3		
RPC	0.3	0.3		



## **GIS Tables and Data**

Table 14

Undeveloped Acreage in the Development Area		
Land Use	Undeveloped	
Classification	Acreage	
CEC	336.6	
El	51.6	
ER	1,304.8	
FEC	769.5	
GC	68.1	
NC	18.7	
0	207.6	
RCC	19.4	
REC	745.2	
SRH	91.1	
SRL	738.8	
SRM	91.6	
SRR	2,922.8	
URH	11.8	
URM	5.7	
	7,383.4	

#### **Undeveloped Area by Long-Range Land Use**

The development potential of undeveloped A-1 lands within the development area tables 3 and 4 (page 8) is calculated from the values in table 14. Some long-range land use classifications (CEC, RCC, and REC) are used in both residential and non-residential calculations as they offer a mix of potential development. A portion of the ER (793 acres) that falls within the SRR classified parcels was added to the SRR acreage during the calculation process to obtain the 3,716 acres on table 3 (page 8) as the density calculation may include the ER area of the project in this land use classification. The average FAR was used for calculations to determine midrange or average totals.

#### Revitalization Areas by Long-Range Land Use

The development potential of underdeveloped lands within the revitalization areas tables 5 and 6 (page 10) is calculated from the values in table 15. Some long-range land use classifications (CEC, REC, UMU, and VMU) are used in both residential and non-residential calculations as they offer a mix of potential development. The average FAR was also used for calculations to determine midrange or average totals.

**Quick Facts!** Long-Range Land Use Changes by Classification Approved by the BOCS in 2018. ■ Community Employment Center ■ Environmental Resource P&OS 17.65 Office ER ■ Parks & Open Space SRL -0.14 -8.14 -9.51 Suburban Residential Low CEC ■ Village Mixed Use -54.81

Table 15

_	d Acreage in the tion Areas
Land Use	Undeveloped
Classification	Acreage
CEC	50.0
ER	150.9
GC	147.6
NC	14.9
0	16.1
REC	27.2
SRH	93.0
SRL	587.2
SRM	17.3
UMU	145.3
URH	6.1
URL	0.9
URM	43.6
VMU	48.7
	1,348.8

## **Parkland Inventory**

#### **Parks**

Parkland is distributed throughout all areas of the County. For calculations within this report, parks and open space lands are generally interpreted as developed land. New development often brings new parkland through subdivision or proffers. Additionally, new parkland is acquired, conservation easements are recorded, and historical and cultural resources are protected. The County goal, established in the *Parks, Recreation and Tourism* chapter of the *Comprehensive Plan*, is to provide 70 acres of parkland per 1,000 people. This goal is further defined to contain 15 acres of County-owned parkland for every 1,000 people. The larger standard was created as a means of taking into account the large amount of federal and state parkland that are available in the County. The recent land annexation granted to Manassas Park removed two prominent parks from the parkland total. The estimated total parkland is 29,673 acres.

The County's GIS was used to calculate acreage totals from the parks layer. The Department of Parks, Recreation and Tourism

manages at least 74 parks totaling at least 5,188 acres. Additionally, the GIS indicates that the School Board controls approximately 866 acres of parkland. This produces a total of 6,054 County directed acres of parkland.

**Quick Facts!** Regional 2,328 ac Linear / Greenway 457 ac Community\_ Natural / 683 ac Cultural 565 ac School Neighborhood Community-Use 288 ac 866 County managed parks are grouped into various types.

The estimated population for Prince William County on December 31, 2018 was 465,346 (Demographic 2018 – 4<sup>th</sup> Quarter Estimate). Thus, the County currently has 65.6 acres of parkland per 1,000 people and 12.6 acres per 1,000 people of County-owned parkland.



## **Parkland Inventory**

## **Park Type Descriptions**

#### **Neighborhood Park**

This general classification of parks includes parks that serve neighborhoods and mixed-use centers in suburban and urban areas of the County. Neighborhood parks primarily offer a variety of active or passive recreation opportunities, or a combination of both, in close proximity to residences and employment centers. Areas designated for natural and/or cultural resource protection may also be included within these parks.

#### **Community Park**

This park classification includes larger parks that serve larger geographic areas of the County and provide a variety of indoor and outdoor recreation facilities and park experiences. Portions of these parks may be designated for natural and/or cultural resource protection.

#### **Regional Park**

This park classification includes larger parks that serve the County and provide a variety of larger-scale indoor or outdoor recreation facilities, or both, and facilities that are unique within the County. Areas designated for natural and/or cultural resource protection and management may also be included within these parks.

#### **Linear and Resource-Based Park**

This classification includes parks that primarily preserve, protect, and interpret natural and/or cultural resources.

#### **Leased Park**

This classification includes lands leased by the County for park use.

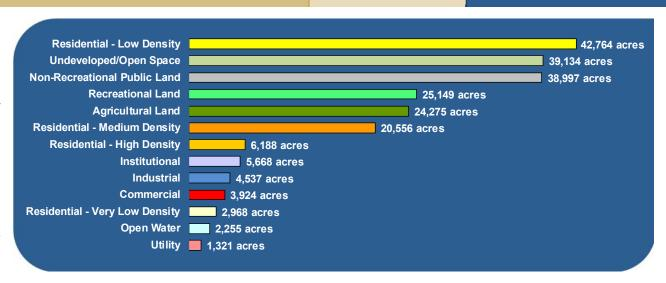
#### **School-Community Use Park**

This classification includes active and passive recreation areas of County schools. These lands are owned by the County School Board and are not counted toward the County's park total at this time although the Department of Parks & Recreation programs and maintains some of them. The overall land total is divided equally between park and open space acreage totals.

## **Current Land Use Analysis**

#### **Current Land Use**

This is an analysis of the current land use conditions of the lands of Prince William County. These acreage totals no longer include the towns within Prince William County. Real Estate Assessment data was linked to each parcel to determine the current use or status. These categories were developed in conjunction with the Watershed Management Division of Public Works for watershed planning purposes.



Agricultural Land – Farming and livestock uses.

**Commercial** – Developed businesses, shopping areas, office clusters, restaurants, and hotels.

Industrial – Industrial parks, manufacturing facilities, warehousing, landfills, and quarries.

**Institutional** – Schools, churches, colleges, universities, cemeteries, police and fire stations, libraries, county buildings, and other public assembly facilities.

**Non-Recreational Public Land** – Lands owned by the state and federal government, Virginia Department of Transportation rights-of-way, and Marine Corps Base Quantico.

**Undeveloped/Open Space –** Undeveloped land and protected open space areas, as well as residential and non-residential parcels not yet developed.

**Open Water –** Large bodies of water, primarily the Potomac and Occoquan Rivers.

## **Current Land Use Analysis**

Recreational Land – Parklands owned by Prince William County, along with state and federal parks.

**Residential-High Density** – Developed residential lots of less than 6,000 square feet.

**Residential-Medium Density** – Developed residential lots between 6,000 square feet and 1 acre.

**Residential-Low Density** – Developed residential lots between 1 and 20 acres.

**Residential-Very Low Density** – Developed residential lots greater than 20 acres.

**Utility** – Power and pipeline rights-of-way, solid waste disposal facilities, and power plants.



# **Current Land Use Analysis Map**

Land use areas in acres

38997

Non-Recreational Public Land

25149 24275

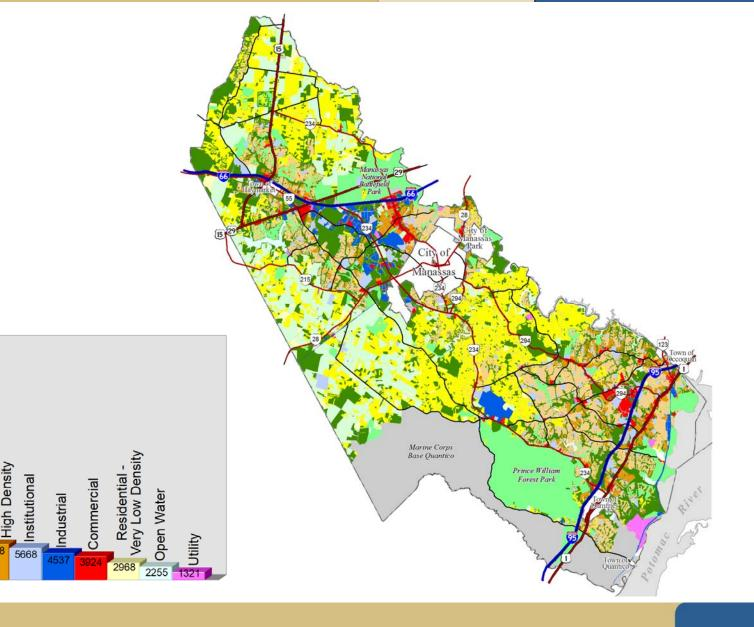
Agricultural

Residential

Recreational Land

Indeveloped/Open Space

esidential - Low Density



# **List of Abbreviations**

A-1	Agricultural zoning district	M-1	Heavy Industrial zoning district
A-1C	Agricultural Clustered zoning district	M-2	Light Industrial zoning district
AE	Agricultural or Estate long-range land use classification	M/T	Industrial/Transportation zoning district
B-1	General Business zoning district	MCB	Marine Corps Base
B-2	Neighborhood Business zoning district	MF	Multi-family dwelling
B-3	Convenience Retail zoning district	MTN	Mass Transit Node long-range land use classification
BOCS	Board of County Supervisors	NC	Neighborhood Commercial long-range land use classification
CEC	Community Employment Center long-range land use classification	0	Office long-range land use classification
CR	Convenience Retail long-range land use classification	O(F)	Office/Flex zoning district
DU	Dwelling units	O(H)	High-Rise Office zoning district
EI	Industrial Employment long-range land use classification	O(L)	Low-Rise Office zoning district
ER	Environmental Resource long-range land use classification	O(M)	Mid-Rise Office zoning district
FAR	Floor Area Ratio	PBD	Planned Business District zoning district
FEC	Flexible-Use Employment Center long-range land use classification	PL	Public Land long-range land use classification
GC	General Commercial long-range land use classification	PMD	Planned Mixed Use District zoning district
GFA	Gross Floor Area	PMR	Planned Mixed Residential zoning district
GIS	Geographic Information System	PWC	Prince William County
НОА	Homeowners Association	R-2	Suburban Residential zoning district
LRLU	Long-Range Land Use	R-2C	Suburban Residential Clustered zoning district

## **List of Abbreviations**

R-4	Suburban Residential zoning district				
R-4C	Suburban Residential Clustered zoning district				
R-6	Suburban Residential zoning district				
R-16	Suburban Residential High zoning district				
R-30	Urban Residential zoning district				
RCC	Regional Commercial Center long-range land use classification				
REC	Regional Employment Center long-range land use classification				
REZ	Rezoning				
ROD	Redevelopment Overlay District				
RPC	Residential Planned Community zoning district and long-range land use classification				
SF	Single-family detached dwelling or Square Feet				
Sq Ft	Square feet				
SR-1	Semi-Rural Residential zoning district				
SR-1C	Semi-Rural Residential Clustered zoning district				
SR-3	Semi-Rural Residential zoning district				
SR-3C	Semi-Rural Residential Clustered zoning district				
SR-5	Semi-Rural Residential zoning district				
SR-5C	Semi-Rural Residential Clustered zoning district				
SRH	Suburban Residential High long-range land use classification				

**SRL** Suburban Residential Low long-range land use classification Suburban Residential Medium long-range land use classification SRM Semi-Rural Residential long-range land use classification SRR SUP Special Use Permit TH Townhouse dwelling UMU Urban Mixed-Use long-range land use classification **URH** Urban Residential High long-range land use classification **URL** Urban Residential Low long-range land use classification URM Urban Residential Medium long-range land use classification V Village zoning district Village Mixed-Use long-range land use classification **VMU VDOT** Virginia Department of Transportation



## **Links and Additional Information**

Current and previous versions of the "Build-Out Analysis", the methodology used to create it, and a "How-To" for using County Mapper XM to find a zoning case can be found at:

http://www.pwcgov.org/BuildOutAnalysis

The **County Mapper XM** interactive GIS application can be accessed here:

http://www.pwcgov.org/CountyMapper

