



		Ρ	roject Location	
Prince William County Virginia				
		North	Arrow & Scale	
	SCALE 0 125' 250'			
			Legend	
	Proposed Road		Existing Right of Way	
	Proposed Bridge		Proposed Right of Way & Limited Access Line	
	Proposed Shared Use Path		Proposed Limited Access Line	
	Proposed Sidewalk		Proposed Acquisition	
	Proposed Entrance		Proposed Permanent Easement	PRINCE
	Proposed Shoulder	·	Proposed Temp. Construction Easement	TO: GAIN
	Stormwater Management Basin		Existing Easements	
	Proposed Concrete Median	₽	Property Line	
	Proposed Grass Median	▲ C	Proposed Limits of Construction - Cut	
	Proposed Curb Ramp	F	Proposed Limits of Construction - Fill	
	Proposed Green Space		Proposed Light Pole	
	Proposed Tie In Slopes		Signal	
	Existing Roadway Removal		Traffic Arrows	

Contact Information

Mary Ankers Project Manager Prince William County Department of Transportation 5 County Complex Court, Suite 290 Prince William, Va 22192

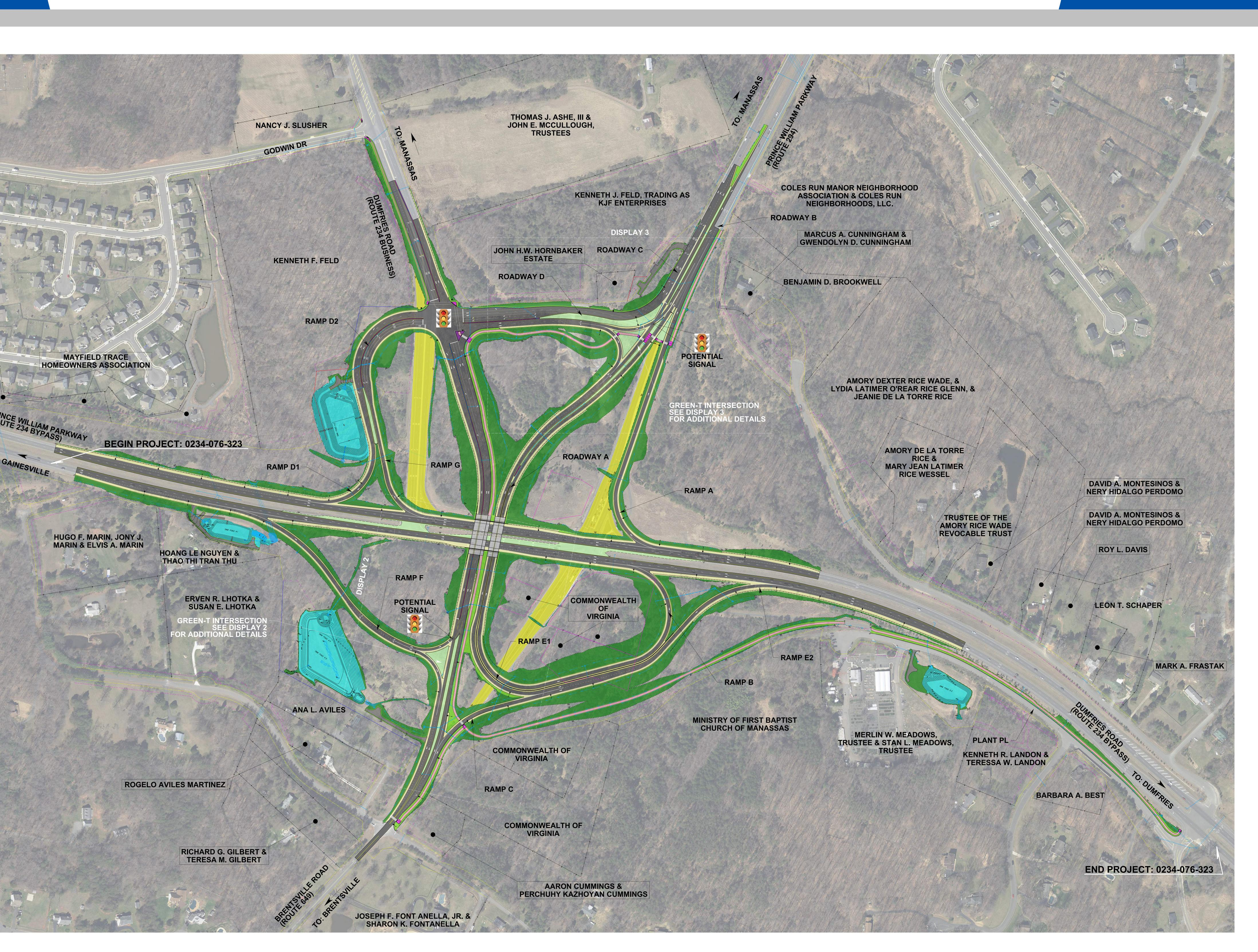
Comments may also be sent to: MAkers@pwcgov.org

Route 234-Brentsville Road Interchange Project Prince William, Virginia

State Project Number: 0234-076-323 UPC: 118626

These plans are unfinished and unapproved and are not to be used for any type of construction or the acquisition of right of way. Additional easements for utility relocations may be required beyond the proposed right-of-way shown on these plans.

Route 234-Brentsville Road Interchange Project (1 of 4) **VDOT Project: 0234-076-323**











Route 234-Brentsville Road Interchange Project VDOT Project: 0234-076-323

North Arrow & Scale Legend Proposed Road Existing Right of Way Proposed Right of Way & Limited Access Line Proposed Bridge Proposed Shared Use Path Proposed Limited Access Line Proposed Sidewalk Proposed Acquisition Proposed Permanent Easement Proposed Entrance ____ Proposed Temp. Construction Easement ____ Proposed Shoulder Stormwater Existing Easements ____ Management Basin Proposed Concrete φ. Property Line Median C____ Proposed Limits of Construction - Cut Proposed Grass Median Proposed Limits of Construction - Fill Proposed Curb Ramp Proposed Green Space Proposed Light Pole Proposed Tie In Signal Slopes Existing Roadway Removal Traffic Arrows **Contact Information** Mary Ankers Project Manager Prince William County Department of Transportation 5 County Complex Court, Suite 290 Prince William, Va 22192 Comments may also be sent to: MAkers@pwcgov.org Route 234-Brentsville Road Interchange Project Prince William, Virginia State Project Number: 0234-076-323 UPC: 118626

These plans are unfinished and unapproved and are not to be used for any type of construction or the acquisition of right of way. Additional easements for utility relocations may be required beyond the proposed right-of-way shown on these plans.

Imagery Courtesy of the Commonwealth of Virginia copyright 2017.





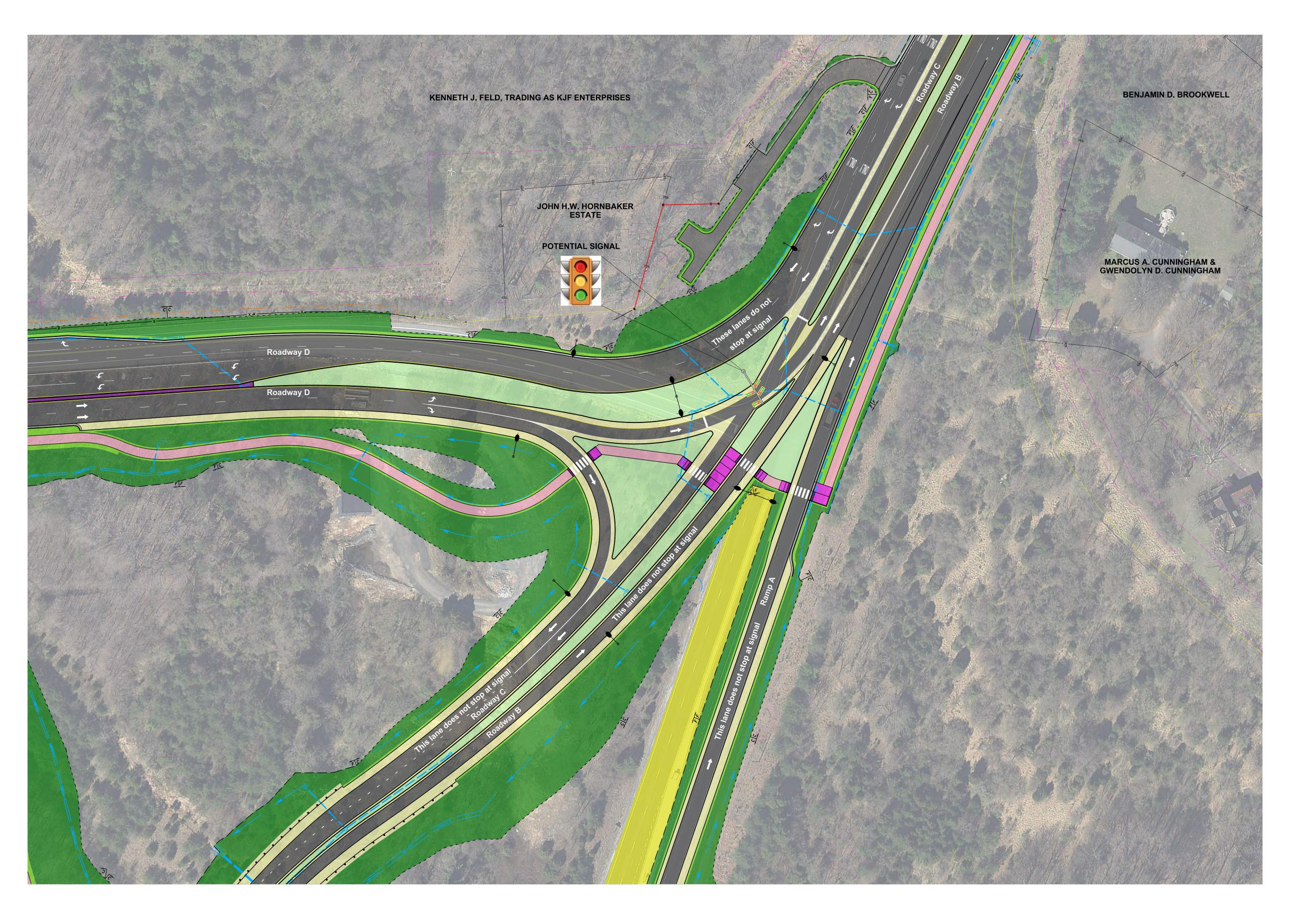






Route 234-Brentsville Road Interchange Project (3 of 4) VDOT Project: 0234-076-323

North Arrow & Scale					
SCALE 0 50' 1	9 00'	N			
_egend					
Proposed Road		Existing Right of Way			
Proposed Bridge		Proposed Right of Way & Limited Access Line			
Proposed Shared Use Path		Proposed Limited Access Line			
Proposed Sidewalk		Proposed Acquisition			
Proposed Entrance		Proposed Permanent Easement			
Proposed Shoulder		Proposed Temp. Construction Easement			
Stormwater Management Basin		Existing Easements			
Proposed Concrete Median	<u>P</u>	Property Line			
Proposed Grass Median	C	Proposed Limits of Construction - Cut			
Proposed Curb Ramp	F	Proposed Limits of Construction - Fill			
Proposed Green Space	ţ	Proposed Light Pole			
Proposed Tie In Slopes		Signal			
Existing Roadway Removal		Traffic Arrows			
	Cont	act Information			
Mary Ankers Project Manager Prince William County Department of Transportation 5 County Complex Court, Suite 290 Prince William, Va 22192					
	Comme	nts may also be sent to: MAkers@pwcgov.org			
Route	234-Brentsville Ro	oad Interchange Project Prince William, Virginia			
	State Project	Number: 0234-076-323			



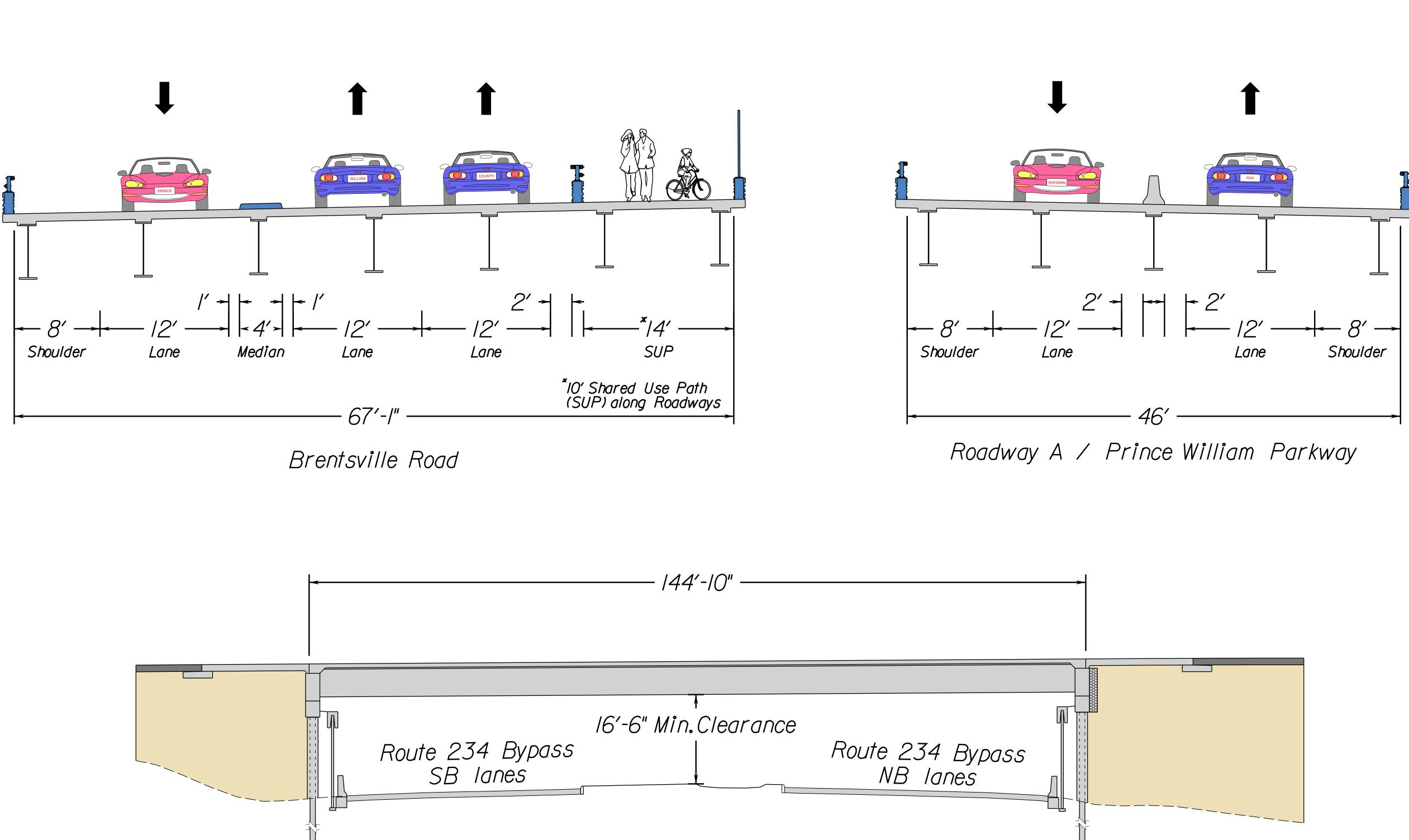
Imagery Courtesy of the Commonwealth of Virginia copyright 2017.

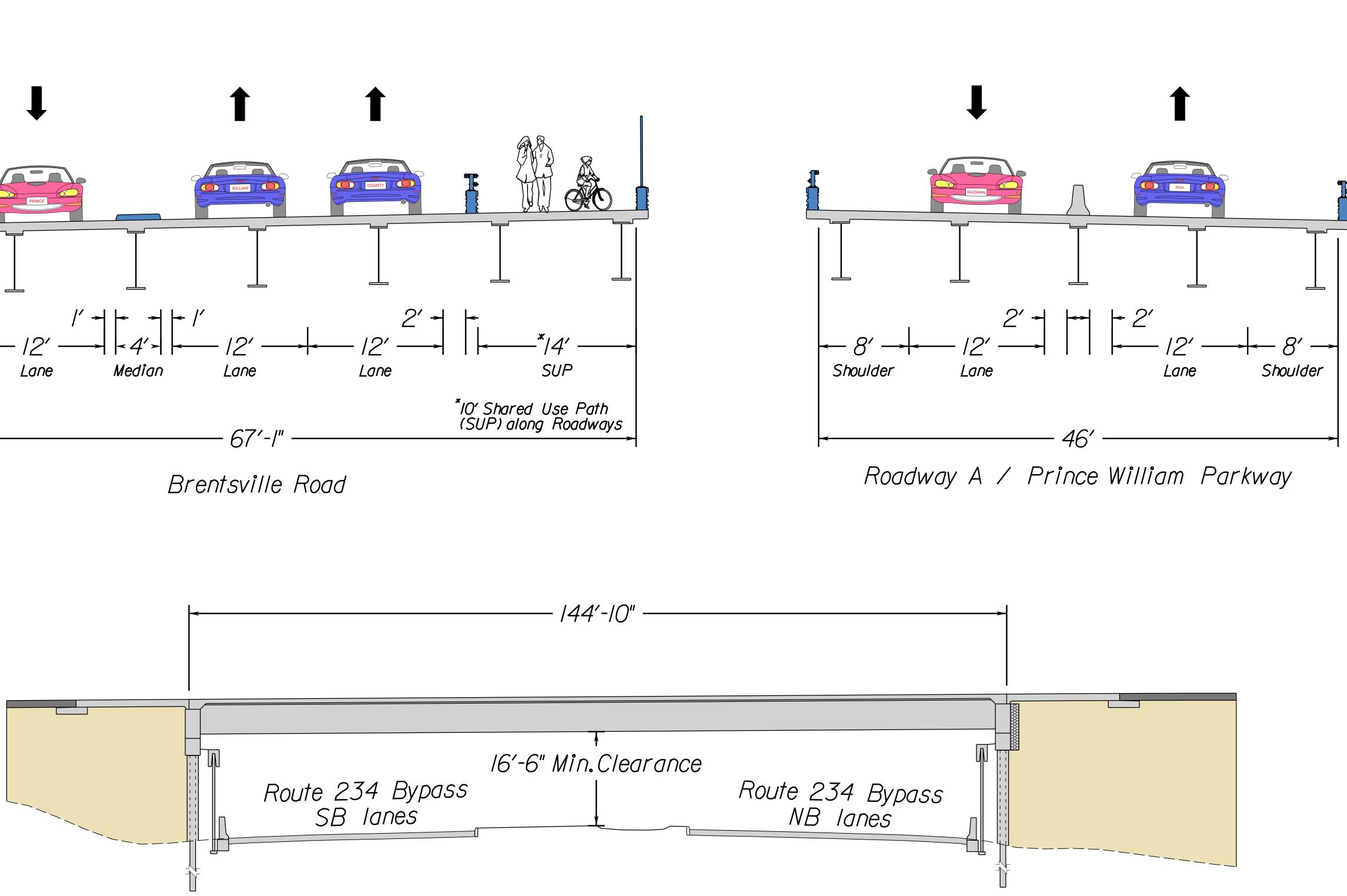
plans.

These plans are unfinished and unapproved and are not to be used for any type of construction or the acquisition of right of way. Additional easements for utility relocations may be required beyond the proposed right-of-way shown on these









Route 234-Brentsville Road Interchange Project (4 of 4) **VDOT Project: 0234-076-323**

