

COUNTY OF PRINCE WILLIAM

4379 Ridgewood Center Drive, Prince William, Virginia 22192-5308 (703) 792-6840 Metro 631-1703 Fax: (703) 792-7192

Office of Information Technology Geographic Information Systems Division

Kathryn T. Prescott Division Chief

April 26, 2005

TO: Interested Parties

FROM: Kathryn T. Prescott

Division Chief

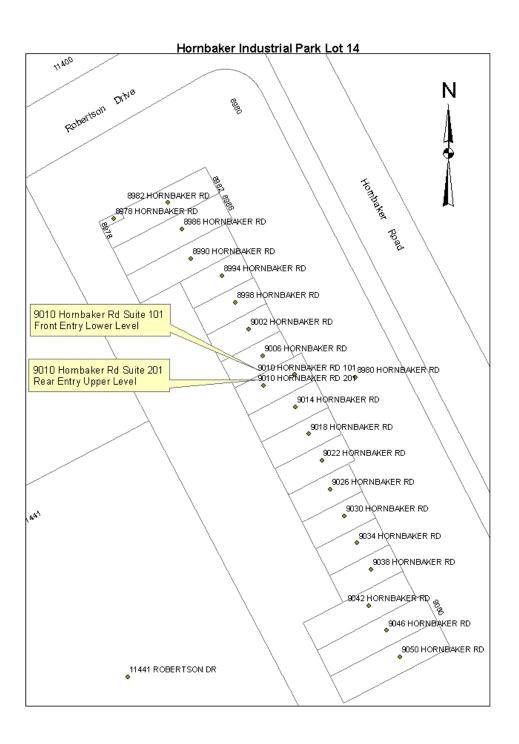
RE: Address Re-assignment Information

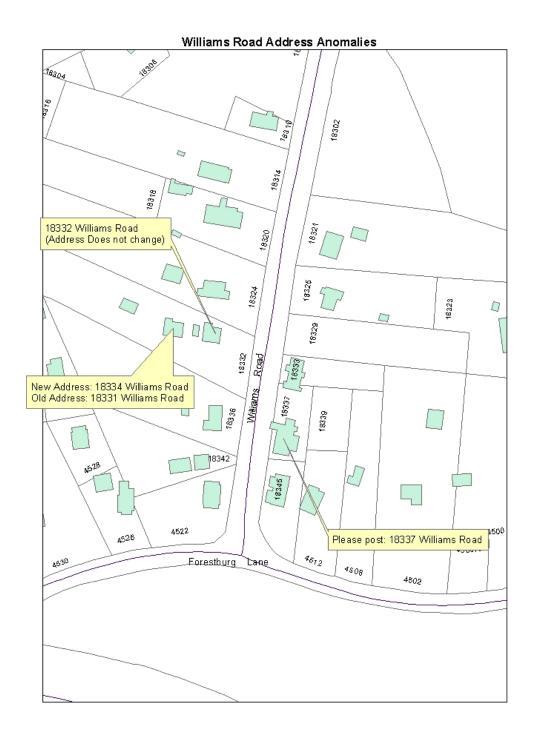
Attached are address re-assignments which include identification information for properties within Prince William County. Action was taken in accordance with the Prince William County Code, Chapter 24, Article 2. Addresses were re-assigned in conformance with the uniform County-wide grid system.

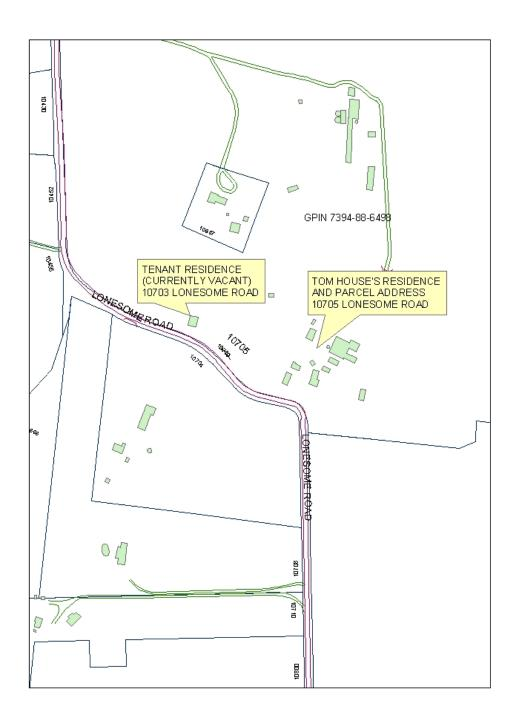
By eliminating discrepancies in street names and addresses, the system is instrumental in providing information concerning the location of the property. This information is essential in providing quick and accurate Fire and Police protection, rescue service, and other emergency services required by County residents.

A letter of notification has been sent to property owners and tenants concerned with the address change within the past two weeks. At this time, County agencies, utility companies, and the U.S. Postal Service are being notified of this change. Please note that the effective date of the address re-assignment is indicated on the printout. Generally, the effective date is approximately two weeks from the date of this letter.

In the event that you have any questions, you are invited to visit the Geographic Information Systems Division at 4379 Ridgewood Center Drive, or call at **703-792-6840**.







Address Reassignment

Prince William County, Virginia

Problem Code	Problem Description
100	Corner Lot - Address depends on location of driveway
101	Citizen accessing parcel via different route than originally addressed
200	Street Name Change - A renaming of existing street (BOCS Statement)
201	Street Name Change - realigning existing road and previously existing addresses disconnected (BOCS Statement)
202	Address change due to Road Realignment
300	Address - Out of sequence
301	Address - Odd on even "or" even on odd side of road
302	Address changed to what citizen is using
303	Multiple/Different Businesses in same Building or Lot - Addresses assigned to each
304	Duplicate addresses
400	Not enough addresses
500	Readdressing of complete street - Street name remains the same
501	Naming of an easement, addresses changed to that of easement
502	Duplicate street names
600	Address assigned to miscellaneous structure (not residential or commercial)
700	Database update
800	Other

GPIN	Owner	Mailing A	ddress	Old Parcel/Premise Address	N	ew Parcel/Premise A	ddress	Zipcode	Effective Date	Problem Code
Building	Tpye: COMMERCIA	L .								
7596-81-32	43.0 THE CALAHAN GROUP LLC	6373 STAVE CT MANASSAS	VA 20112	9010 HORNBAKER	RD	9010 HORNBAKER	201 R	D 20109	4/14/2005	303
7596-81-32	43.0 THE CALAHAN GROUP LLC	6373 STAVE CT MANASSAS	VA 20112	9010 HORNBAKER	RD	9010 HORNBAKER	101 R	D 20109	4/14/2005	303
Building Tpye: SINGLE FAMILY RESIDENTIAL										
8188-26-61	63 CLAUDETTE BRAXTON 8 CARLA T. BRAXTON		R VA 22191	18331 WILLIAMS	RD	18334 WILLIAMS	R	D 22172	4/22/2005	301

GPIN	Owner	Mailing Address		Old Parcel/Premise Address		New Parcel/Premise Address		Zipcode	Effective Date	Problem Code
Building T _l	ye: SINGLE FAMI	LY RESIDENTIAL								
7394-88-6498	ROYALL HOUSE INC ET AL	14301 VINT HILL RD NOKESVILLE VA	20181	10709 LONESOME	RD	10703 LONESOME (VACANT TENANT RESIDENCE)	RD	20181	5/6/2005	303
7394-88-6498	ROYALL HOUSE INC ET AL	14301 VINT HILL RD NOKESVILLE VA	20181	10709 LONESOME	RD	10705 LONESOME (PARCEL ADDRESS)	RD	20181	5/6/2005	303

Parcel address will be the same as Tom House's residence address of 10705 Lonesome Road